# **CYPRESS BAY WEST COMMUNITY DEVELOPMENT** DISTRICT June 15, 2022 **BOARD OF SUPERVISORS PUBLIC HEARINGS AND REGULAR MEETING A**GENDA

### Cypress Bay West Community Development District OFFICE OF THE DISTRICT MANAGER 2300 Glades Road, Suite 410W•Boca Raton, Florida 33431 Phone: (561) 571-0010•Toll-free: (877) 276-0889•Fax: (561) 571-0013

June 8, 2022

ATTENDEES: Please identify yourself each time you speak to facilitate accurate transcription of meeting minutes.

Board of Supervisors Cypress Bay West Community Development District

Dear Board Members:

The Board of Supervisors of the Cypress Bay West Community Development District will hold Multiple Public Hearings and a Regular Meeting on June 15, 2022 at 11:00 a.m., at Kays Bar-B-Que & Steaks, 1552 West King Street, Cocoa, Florida 32926. The agenda is as follows:

- 1. Call to Order/Roll Call
- 2. Public Comments
- 3. Administration of Oath of Office to Elected Board of Supervisors (*the following will be provided in a separate package*)
  - A. Guide to Sunshine Amendment and Code of Ethics for Public Officers and Employees
  - B. Membership, Obligations and Responsibilities
  - C. Chapter 190, Florida Statues
  - D. Financial Disclosure Forms
    - I. Form 1: Statement of Financial Interests
    - II. Form 1X: Amendment to Form 1, Statement of Financial Interests
    - III. Form 1F: Final Statement of Financial Interests
  - E. Form 8B: Memorandum of Voting Conflict
- 4. Consideration of Resolution 2022-27, Canvassing and Certifying the Results of the Landowners' Election of Supervisors Held Pursuant to Section 190.006(2), Florida Statutes, and Providing for an Effective Date
- 5. Consideration of Resolution 2022-28, Designating Certain Officers of the District, and Providing for an Effective Date
- 6. Public Hearing Confirming the Intent of the District to Use the Uniform Method of Levy, Collection and Enforcement of Non-Ad Valorem Assessments as Authorized and

Permitted by Section 197.3632, Florida Statutes; Expressing the Need for the Levy of Non-Ad Valorem Assessments and Setting Forth the Legal Description of the Real Property Within the District's Jurisdictional Boundaries that May or Shall Be Subject to the Levy of District Non-Ad Valorem Assessments; Providing for Severability; Providing for Conflict and Providing for an Effective Date

- A. Affidavit/Proof of Publication
- B. Consideration of Resolution 2022-29, Expressing its Intent to Utilize the Uniform Method of Levying, Collecting, and Enforcing Non-Ad Valorem Assessments Which May Be Levied by the Cypress Bay West Community Development District in Accordance with Section 197.3632, Florida Statutes; Providing a Severability Clause; and Providing an Effective Date
- 7. Public Hearing to Consider the Adoption of an Assessment Roll and the Imposition of Special Assessments Relating to the Financing and Securing of Certain Public Improvements
  - Hear testimony from the affected property owners as to the propriety and advisability of making the improvements and funding them with special assessments on the property.
  - Thereafter, the governing authority shall meet as an equalizing board to hear any and all complaints as to the special assessments on a basis of justice and right.
  - A. Affidavit/Proof of Publication
  - B. Mailed Notice to Property Owner(s)
  - C. Engineer's Report (for informational purposes)
  - D. Master Special Assessment Methodology Report (for informational purposes)
  - E. Consideration of Resolution 2022-30, Making Certain Findings; Authorizing a Capital Improvement Plan; Adopting an Engineer's Report; Providing an Estimated Cost of Improvements; Adopting an Assessment Report; Equalizing, Approving, Confirming and Levying Debt Assessments; Addressing the Finalization of Special Assessments; Addressing the Payment of Debt Assessments and the Method of Collection; Providing for the Allocation of Debt Assessments and True-Up Payments; Addressing Government Property, and Transfers of Property to Units of Local, State and Federal Government; Authorizing an Assessment Notice; and Providing for Severability, Conflicts and an Effective Date

- 8. Public Hearing to Hear Public Comments and Objections to the Adoption of the Rules of Procedure, Pursuant to Sections 120.54 and 190.035, Florida Statutes
  - A. Affidavits of Publication
  - B. Consideration of Resolution 2022-31, Adopting Rules of Procedure; Providing a Severability Clause; and Providing an Effective Date
- 9. Public Hearing on Adoption of Fiscal Year 2021/2022 Budget
  - A. Affidavit of Publication
  - B. Consideration of Resolution 2022-32, Relating to the Annual Appropriations and Adopting the Budgets for the Fiscal Year Beginning October 1, 2021, and Ending September 30, 2022; Authorizing Budget Amendments; and Providing an Effective Date
- 10. Consideration of Resolution 2022-33, Approving a Proposed Budget for Fiscal Year 2022/2023 and Setting a Public Hearing Thereon Pursuant to Florida Law; Addressing Transmittal, Posting and Publication Requirements; Addressing Severability; and Providing an Effective Date
- 11. Consideration of Response(s) to Request for Qualifications (RFQ) for Engineering Services
  - A. Affidavit of Publication
  - B. RFQ Package
  - C. Respondent(s): Dewberry Engineers, Inc.
  - D. Competitive Selection Criteria/Ranking
  - E. Award of Contract
- 12. Consideration of Responses to Request for Proposals (RFP) for Annual Audit Services
  - A. Affidavit of Publication
  - B. RFP Package
  - C. Respondent(s): Berger, Toombs, Elam, Gaines & Frank
  - D. Auditor Evaluation Matrix/Ranking
  - E. Award of Contract
- 13. Ratification of Forestar (USA) Real Estate Group, Inc. Acquisition Agreement

- 14. Consideration of Resolution 2022-34, Designating Dates, Times and Locations for Regular Meetings of the Board of Supervisors of the District for Fiscal Year 2022/2023 and Providing for an Effective Date
- 15. Consideration of Resolution 2022-07, Designating the Primary Administrative Office and Principal Headquarters of the District and Providing an Effective Date
- 16. Consideration of Resolution 2022-14, Designating Dates, Times and Locations for Regular Meetings of the Board of Supervisors of the District for Fiscal Year 2021/2022 and Providing for an Effective Date
- 17. Acceptance of Unaudited Financial Statements as of April 30, 2022
- 18. Approval of Minutes
  - A. April 6, 2022 Organizational Meeting
  - B. May 18, 2022 Landowners' Meeting
- 19. Staff Reports
  - A. District Counsel: KE Law Group PLLC
  - B. District Engineer (Interim): Dewberry Engineers, Inc.
  - C. District Manager: Wrathell, Hunt & Associates, LLC
    - NEXT MEETING DATE: TBD
      - QUORUM CHECK

Roger Van Auker	IN PERSON	No
John Wiggins	IN PERSON	No
Bill Fife	IN PERSON	No
Chris Tyree	IN PERSON	No
Robyn Bronson	IN PERSON	No

- 20. Board Members' Comments/Requests
- 21. Public comments
- 22. Adjournment

Board of Supervisors Cypress Bay West Community Development District June 15, 2022, Public Hearings and Regular Meeting Agenda Page 5

If you should have any questions or concerns, please do not hesitate to contact me directly at (561) 346-5294.

Sincerely,

Cindy Cerbone 0

Cindy Cerbone District Manager

FOR BOARD MEMBERS AND STAFF TO ATTEND BY TELEPHONE CALL-IN NUMBER: 1-888-354-0094 PARTICIPANT PASSCODE: 801 901 3513



#### **RESOLUTION 2022-27**

#### A RESOLUTION OF THE BOARD OF SUPERVISORS OF THE CYPRESS BAY WEST COMMUNITY DEVELOPMENT DISTRICT CANVASSING AND CERTIFYING THE RESULTS OF THE LANDOWNERS' ELECTION OF SUPERVISORS HELD PURSUANT TO SECTION 190.006(2), *FLORIDA STATUTES*, AND PROVIDING FOR AN EFFECTIVE DATE.

**WHEREAS,** the Cypress Bay West Community Development District ("**District**") is a local unit of special-purpose government created and existing pursuant to Chapter 190, *Florida Statutes*, being situated entirely within the City of Palm Bay, Brevard County, Florida; and

WHEREAS, pursuant to Section 190.006(2), *Florida Statutes*, a landowners meeting is required to be held within 90 days of the District's creation and every two (2) years following the creation of the District for the purpose of electing supervisors of the District; and

WHEREAS, such landowners meeting was held at which the below recited persons were duly elected by virtue of the votes cast in their favor; and

**WHEREAS,** the Board of Supervisors of the District, by means of this Resolution, desire to canvass the votes and declare and certify the results of said election.

## NOW THEREFORE, BE IT RESOLVED BY THE BOARD OF SUPERVISORS OF THE CYPRESS BAY WEST COMMUNITY DEVELOPMENT DISTRICT:

1. **ELECTION RESULTS.** The following persons are found, certified, and declared to have been duly elected as Supervisors of and for the District, having been elected by the votes cast in their favor as shown:

Roger Van Auker	Seat 1	78 Votes
John Wiggins	Seat 2	77 Votes
Bill Fife	Seat 3	78 Votes
Chris Tyree	Seat 4	77 Votes
Robyn Bronson	Seat 5	77 Votes

2. **TERMS.** In accordance with Section 190.006(2), *Florida Statutes,* and by virtue of the number of votes cast for the Supervisors, the above-named persons are declared to have been elected for the following term of office:

Roger Van Auker	Seat 1	4-Year Term
John Wiggins	Seat 2	2-Year Term
Bill Fife	Seat 3	4-Year Term
Chris Tyree	Seat 4	2-Year Term
Robyn Bronson	Seat 5	2-Year Term

3. **EFFECTIVE DATE.** This resolution shall become effective immediately upon its adoption.

**PASSED AND ADOPTED** this 15th day of June, 2022.

Attest:

#### CYPRESS BAY WEST COMMUNITY DEVELOPMENT DISTRICT

Secretary/Assistant Secretary

Chair/Vice Chair, Board of Supervisors



#### **RESOLUTION 2022-28**

#### A RESOLUTION OF THE BOARD OF SUPERVISORS OF THE CYPRESS BAY WEST COMMUNITY DEVELOPMENT DISTRICT DESIGNATING CERTAIN OFFICERS OF THE DISTRICT, AND PROVIDING FOR AN EFFECTIVE DATE

WHEREAS, the Cypress Bay West Community Development District ("District") is a local unit of special-purpose government created and existing pursuant to Chapter 190, Florida Statutes; and

**WHEREAS**, the Board of Supervisors of the District desires to designate certain Officers of the District.

NOW, THEREFORE, BE IT RESOLVED BY THE BOARD OF SUPERVISORS OF THE CYPRESS BAY WEST COMMUNITY DEVELOPMENT DISTRICT:

SECTION 1. \_\_\_\_\_\_ is appointed Chair.

SECTION 2. \_\_\_\_\_\_ is appointed Vice Chair.

SECTION 3. Craig Wrathell is appointed Secretary.

is appointed Assistant Secretary.

\_\_\_\_\_ is appointed Assistant Secretary.

is appointed Assistant Secretary.

**Cindy Cerbone** is appointed Assistant Secretary.

**SECTION 4.** This Resolution supersedes any prior appointments made by the Board for Chair, Vice Chair, Secretary and Assistant Secretaries; however, prior appointments by the Board for Treasurer and Assistant Treasurer(s) remain unaffected by this Resolution.

**SECTION 5.** This Resolution shall become effective immediately upon its adoption.

[REMAINDER OF PAGE INTENTIONALLY LEFT BLANK]

**PASSED AND ADOPTED** this 15th day of June, 2022.

ATTEST:

#### CYPRESS BAY WEST COMMUNITY DEVELOPMENT DISTRICT

Secretary/Assistant Secretary

Chair/Vice Chair, Board of Supervisors



A Daily Publication By:



Ad#5257792

#### CYPRESS BAY WEST COMMUNITY DEVELOPMENT DISTRICT 2300 GLADES RD STE 410W

BOCA RATON, FL, 33431

#### STATE OF WISCONSIN COUNTY OF BROWN:

Before the undersigned authority personally appeared said legal clerk, who on oath says that he or she is a Legal Advertising Representative of the FLORIDA TODAY, a daily newspaper published in Brevard County, Florida that the attached copy of advertisement, being a Legal Ad in the matter of

#### Notice Publc Hearing

as published in FLORIDA TODAY in the issue(s) dated or by publication on the newspaper's website, if authorized, on :

#### 05/18/2022, 05/25/2022, 06/01/2022, 06/08/2022

Affiant further says that the said FLORIDA TODAY is a newspaper in said Brevard County, Florida and that the said newspaper has heretofore been continuously published in said Brevard County, Florida each day and has been entered as periodicals matter at the post office in MELBOURNE in said Brevard County, Florida, for a period of one year next preceding the first publication of the attached copy of advertisement; and affiant further says that he or she has never paid nor promised any person, firm or coporation any discount, rebate, commission or refund for the purpose of securing this advertisement for publication in the said newspaper.

Sworn to and Subscribed before me this 13th of June 2022. by legal clerk who is personally known to me

Affiant State of Wisconsin County of Brown Notary

My commission expires Publication Cost: \$1,093.36 Ad No: 0005257792 Customer No: 5615710010CYPR This is not an invoice

# of Affidavits: 1

The District may leav non-ad valorem as-sessments for the purpose of financing, acquiring, maintaining and/or operating community development failities, serv-ices and improvements within and with-out the boundaries of the District, to consist of, among other things, road-ways, stormwater management, water and sever utilities, offsite improve-ments, amenity facilities, hardkaping, landsaping, irrigation, streetlighting and any other public improvements and lawful projects or services of the District as authorized.

Owners of the properties to be assessed and other interested parties may appear at the public hearing and be heard re-garding the use of the uniform method of collecting such non-ad valorem assess-ments. This hearing is open to the public and will be conducted in accordance with the provisions of Florida law for community development (diritis). The with the provisions of Florida law for community development districts. The public hearing may be continued to a date, time, and location to be specified on the record at the hearing. There may be occasions when Supervisors or staff may participate by speaker telephone.

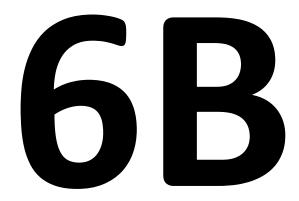
Ad#5257792 5/18, 5/25, 6/1, 6/8/2022 CYPRESS BAY WEST COMMUNITY DE-VELOPMENT DISTRICT NOTICE OF THE DISTRICT'S INTENT TO USE THE UNIFORM METHOD OF COLLECTION OF NON-AD VALOREM ASSESSMENTS

Notice is hereby given that the Cypress Bay West Community Development District ("District") intends to use the uniform method of collecting non-ad valoren assessments to be levied by the District pursuant to Section 197.3632, Florida Satutes. The Board of Supervi-sors ("Board") of the District will con-duct a public hearing on june 15, 2022 at 11:00 a.m. Kays Bar-B-Que & Steaks, 1552 West King Street, Cocoa, Florida 29266. The purpose of the public hear-ing is to consider the adoption of a reso-lution authorizing the District to use the uniform method of collecting non-ad valorem assessments to be levied by the District on properties located on land in-cluded in, or to be added to, the District.

Pursuant to provisions of the Americans with Disabilities Act, any person requir-ing special accommodations to partici-pate in the hearing and/or meeting is asked to contact the District Office at do Wrathell, Hunt and Associates, LLC, 2300 Glades Road, Suite 410W, Boca Raton, Florida 33431, (561) 571-0010, at least 48 hours before the hearing and/or meet-ing. If you are hearing or speech im-pared, please contact the Florida Relay Service at (800) 955-8770, who can aid you in contacting the District Office. you in contacting the District Office.

Each person who decides to appeal any decision made by the Board with respect to any matter considered at the hearing is advised that person will need a record of the proceedings and that accordingly, the person may need to ensure that a verbatim record of the proceedings is made, including the testimony and evi-dence upon which such appeal is to be based. based District Manager

AMY KOKOTT Notary Public State of Wisconsin



#### **RESOLUTION 2022-29**

RESOLUTION OF THE BOARD OF SUPERVISORS OF THE CYPRESS BAY WEST COMMUNITY DEVELOPMENT DISTRICT EXPRESSING ITS INTENT TO UTILIZE THE UNIFORM METHOD OF LEVYING, COLLECTING, AND ENFORCING NON-AD VALOREM ASSESSMENTS WHICH MAY BE LEVIED BY THE CYPRESS BAY WEST COMMUNITY DEVELOPMENT DISTRICT IN ACCORDANCE WITH SECTION 197.3632, FLORIDA STATUTES; PROVIDING A SEVERABILITY CLAUSE; AND PROVIDING AN EFFECTIVE DATE.

WHEREAS, the Cypress Bay West Community Development District ("District") was established pursuant to the provisions of Chapter 190, Florida Statutes, which authorizes the District to levy certain assessments which include benefit and maintenance assessments and further authorizes the District to levy special assessments pursuant to Chapter 170, Florida Statutes, for the acquisition, construction, or reconstruction of assessable improvements authorized by Chapter 190, Florida Statutes; and

WHEREAS, the above referenced assessments are non-ad valorem in nature and, therefore, may be collected under the provisions of Section 197.3632, Florida Statutes, in which the State of Florida has provided a uniform method for the levying, collecting, and enforcing such non-ad valorem assessments; and

WHEREAS, pursuant to Section 197.3632, Florida Statutes, the District has caused notice of a public hearing to be advertised weekly in a newspaper of general circulation within Brevard County, Florida, for four (4) consecutive weeks prior to such hearing.

#### NOW, THEREFORE, BE IT RESOLVED BY THE BOARD OF SUPERVISORS OF THE CYPRESS BAY WEST COMMUNITY DEVELOPMENT DISTRICT:

**SECTION 1.** The District upon conducting its public hearing as required by Section 197.3632, Florida Statutes, hereby expresses its intent to use the uniform method of collecting assessments imposed by the District as provided in Chapters 170 and 190, Florida Statutes, each of which are non-ad valorem assessments which may be collected annually pursuant to the provisions of Chapter 190, Florida Statutes, for the purpose of paying principal and interest on any and all of its indebtedness and for the purpose of paying the cost of operating and maintaining its assessable improvements. The legal description of the boundaries of the real property subject to a levy of assessments is attached and made a part of this Resolution as **Exhibit A**. The non-ad valorem assessments and the District's use of the uniform method of collecting its non-ad valorem assessment(s) may continue in any given year when the Board of Supervisors determines that use of the uniform method for that year is in the best interests of the District.

**SECTION 2.** The District's Secretary is authorized to provide the Property Appraiser and Tax Collector of Brevard County, Florida, and the Department of Revenue of the State of Florida with a copy of this Resolution and enter into any agreements with the Property Appraiser and/or Tax Collector necessary to carry out the provisions of this Resolution.

**SECTION 3.** If any provision of this Resolution is held to be illegal or invalid, the other provisions shall remain in full force and effect.

**SECTION 4.** This Resolution shall become effective upon its passage and shall remain in effect unless rescinded or repealed.

**PASSED AND ADOPTED** this 15th day of June, 2022.

ATTEST:

#### CYPRESS BAY WEST COMMUNITY DEVELOPMENT DISTRICT

Secretary/Assistant Secretary

Chair/Vice Chair, Board of Supervisors

### Exhibit A: Legal Description

LEGAL DESCRIPTION: CYPRESS BAY WEST PHASE 1

A PARCEL OF LAND BEING A PORTION OF SECTION 4, TOWNSHIP 30 SOUTH, RANGE 37 EAST, BREVARD COUNTY, FLORIDA, AND A PORTION OF LOT 32 AND LOT 33 OF SAN-SEBASTIAN FARMS, SECTION 5, TOWNSHIP 30 SOUTH, RANGE 37 EAST, ACCORDING TO THE PLAT THEREOF, AS RECORDED IN PLAT BOOK 5, PAGE 77, OF THE PUBLIC RECORDS OF BREVARD COUNTY, FLORIDA, BEING MORE PARTICULARLY DESCRIBED AS FOLLOWS:

BEGINNING AT THE NORTHWEST CORNER OF TRACT "OS5" WATERSTONE PLAT ONE P.U.D., ACCORDING TO THE PLAT THEREOF, AS RECORDED IN PLAT BOOK 55, PAGES 37 THROUGH 57, OF THE PUBLIC RECORDS OF BREVARD COUNTY, FLORIDA; THENCE RUN S 05° 37' 16" E FOR A DISTANCE OF 120:00 FEET TO A POINT OF INTERSECTION WITH A NON-TANGENT CURVE, CONCAVE SOUTHEAST, HAVING A RADIUS OF 1620.00 FEET, AND WHOSE CHORD BEARS S 73\* 32' 14" W FOR A DISTANCE OF 609.42 FEET, ALSO BEING THE NORTH LINE OF TRACT "OSB" OF SAID WATERSTONE PLAT ONE P.U.D.; THENCE RUN SOUTHWESTERLY ALONG THE ARC OF AFORESAID CURVE AND NORTH LINE, THROUGH A CENTRAL ANGLE OF 21" 40' 59", FOR A DISTANCE OF 613.07 FEET TO A POINT OF INTERSECTION WITH A NON-TANGENT LINE; THENCE RUN S 27" 18' 15" E ALONG THE WEST LINE OF AFOREMENTIONED TRACT "OS8" AND THE SOUTHERLY LINE OF TRACT "S.M.T. - 3A" OF WATERSTONE PLAT ONE REPLAT NO. 2, ACCORDING TO THE PLAT THEREOF, AS RECORDED IN PLAT BOOK 55, PAGES 86 THROUGH 95, OF THE PUBLIC RECORDS OF BREVARD COUNTY, FLORIDA, FOR A DISTANCE OF 194.24 FEET TO A POINT OF INTERSECTION WITH A NON-TANGENT CURVE, CONCAVE SOUTHWEST, HAVING A RADIUS OF 187.00 FEET, AND WHOSE CHORD BEARS 5 33° 11' 40" E FOR A DISTANCE OF 321.47 FEET; THENCE RUN THE FOLLOWING (4) CURVES, COURSES AND DISTANCES ALONG THE SOUTHERLY LINE OF SAID TRACT S.M.T. - 3A": THENCE SOUTHEASTERLY ALONG THE ARC OF SAID CURVE, THROUGH A CENTRAL ANGLE OF 118" 31' 49", FOR A DISTANCE OF 386.86 FEET TO A POINT OF REVERSE CURVATURE OF A CURVE, CONCAVE EAST, HAVING A RADIUS OF 100.00 FEET, AND WHOSE CHORD BEARS \$ 12\* 24' 48" W FOR A DISTANCE OF 47.22 FEET; THENCE RUN SOUTHEASTERLY ALONG THE ARC OF SAID CURVE, THROUGH A CENTRAL ANGLE OF 27" 18' 52", FOR A DISTANCE OF 47.67 FEET TO A POINT OF INTERSECTION WITH A NON-TANGENT LINE: THENCE RUN S 60° 15' 06" E FOR A DISTANCE OF 300.74 FEET TO A POINT OF INTERSECTION WITH A NON-TANGENT CURVE, CONCAVE SOUTHEAST, HAVING A RADIUS OF 187.00 FEET, AND WHOSE CHORD BEARS N 42\* 30' 07" E FOR A DISTANCE OF 146.19 FEET; THENCE RUN NORTHEASTERLY ALONG THE ARC OF SAID CURVE, THROUGH A CENTRAL ANGLE OF 46° 01' 04", FOR A DISTANCE OF 150.19 FEET TO THE SOUTH LINE OF TRACT "OS21" OF AFOREMENTIONED WATERSTONE PLAT ONE REPLAT NO. 2, ALSO BEING A POINT OF INTERSECTION WITH A NON-TANGENT LINE; THENCE RUN THE FOLLOWING (5) CURVES, COURSES AND DISTANCES ALONG THE SOUTHERLY LINE OF SAID TRACT "OS21"; RUN S 27" 22' 41" E FOR A DISTANCE OF 15.61 FEET TO A POINT OF CURVATURE OF A CURVE, CONCAVE NORTHEAST, HAVING A RADIUS OF 50:00 FEET, AND WHOSE CHORD BEARS 5 42° 12' 41" E FOR A DISTANCE OF 25:60 FEET; THENCE RUN SOUTHEASTERLY ALONG THE ARC OF SAID CURVE. THROUGH A CENTRAL ANGLE OF 29° 40' 00", FOR A DISTANCE OF 25.89 FEET; THENCE RUN S 57° 02' 41" E FOR A DISTANCE OF 239.97 FEET TO A POINT OF CURVATURE OF A CURVE, CONCAVE NORTH, HAVING A RADIUS OF 50,00 FEET, AND WHOSE CHORD BEARS 5 75° 28' 31" E FOR A DISTANCE OF 31.62 FEET: THENCE RUN SOUTHEASTERLY ALONG THE ARC OF SAID CURVE, THROUGH A CENTRAL ANGLE OF 36" 51' 40", FOR A DISTANCE OF 32.17 FEET TO A POINT OF INTERSECTION WITH A NON-TANGENT LINE; THENCE RUN N 86" 05' 39" E FOR A DISTANCE OF 8.19 FEET TO THE SOUTHERLY LINE OF AFOREMENTIONED TRACT "S.M.T. - 3A", ALSO BEING A POINT OF INTERSECTION WITH A NON-TANGENT CURVE. CONCAVE NORTHWEST. HAVING A RADIUS OF 187.00 FEET. AND WHOSE CHORD BEARS S 25° 18' 51" W FOR A DISTANCE OF 158.91 FEET, THENCE RUN THE FOLLOWING (9) CURVES, COURSES AND DISTANCES ALONG THE SOUTHERLY LINES OF SAID TRACT 'S.M.T. - 3A"; RUN SOUTHEASTERLY ALONG THE ARC OF SAID CURVE, THROUGH A CENTRAL ANGLE OF 50° 17' 10", FOR A DISTANCE OF 164-12 FEET TO A POINT OF INTERSECTION WITH A NON-TANGENT LINE; THENCE RUN 5 39° 32' 33" E FOR A DISTANCE OF 149.35 FEET TO A POINT OF INTERSECTION WITH A NON-TANGENT CURVE, CONCAVE SOUTHWEST, HAVING A RADIUS OF 187.00 FEET, AND WHOSE CHORD BEARS 5 69" 10' 51" E FOR A DISTANCE OF 181.64 FEET; THENCE RUN SOUTHEASTERLY ALONG THE ARC OF SAID CURVE, THROUGH A CENTRAL ANGLE OF 58" 06' 50", FOR A DISTANCE OF 189.67 TO A POINT OF INTERSECTION WITH A NON-TANGENT LINE; THENCE RUN N 89° 53' 48" E FOR A DISTANCE OF 170.61 FEET TO A POINT OF INTERSECTION WITH A NON-TANGENT CURVE, CONCAVE SOUTHEAST, HAVING A RADIUS OF 187.00 FEET, AND WHOSE CHORD BEARS N 72° 37' 12" E FOR A DISTANCE OF 330.66 FEET; THENCE RUN NORTHEASTERLY ALONG THE ARC OF SAID CURVE, THROUGH A CENTRAL ANGLE OF 124" 17' 20", FOR A DISTANCE OF 405.65 FEET TO A POINT OF REVERSE CURVATURE OF A CURVE, CONCAVE NORTHEAST, HAVING A RADIUS OF 100.00 FEET, AND WHOSE CHORD BEARS \$ 57° 05' 56" E FOR A DISTANCE OF 41.12 FEET; THENCE RUN SOUTHEASTERLY ALONG THE ARC OF SAID CURVE, THROUGH A CENTRAL ANGLE OF 23° 43' 35", FOR A DISTANCE OF 41.41 FEET TO A POINT OF REVERSE CURVATURE OF A CURVE, CONCAVE SOUTHWEST, HAVING A RADIUS OF 655.00 FEET, AND WHOSE CHORD BEARS S 64° 22' 13" E FOR A DISTANCE OF 104.87 FEET; THENCE RUN SOUTHEASTERLY ALONG THE ARC OF SAID CURVE, THROUGH A CENTRAL ANGLE OF 09° 11' 00", FOR A DISTANCE OF 104.98 FEET TO A POINT OF TANGENCY; THENCE RUN S 59° 46' 43" E FOR A DISTANCE OF 59.96 FEET; THENCE RUN N 89° 53' 48" E FOR A DISTANCE OF 80.12 FEET TO THE SOUTHEAST CORNER OF SAID TRACT "S.M.T. - 3A"; THENCE RUN S 34° 43' 01" W, DEPARTING THE AFOREMENTIONED SOUTHERLY LINE, FOR A DISTANCE OF 84.77 FEET TO A POINT OF INTERSECTION WITH A NON-TANGENT CURVE, CONCAVE SOUTHWEST, HAVING A RADIUS OF 260:00 FEFT, AND WHOSE CHORD BEARS \$ 25° 02' 28" E FOR A DISTANCE OF 220:10 FEET; THENCE RUN SOUTHEASTERLY ALONG THE ARC OF SAID CURVE, THROUGH A CENTRAL ANGLE OF 50° 04' 55", FOR A DISTANCE OF 227.26 FEET TO A POINT OF TANGENCY; THENCE RUN S 00° 00' 00" E FOR A DISTANCE OF 233.48 FEET TO A POINT OF CURVATURE OF A CURVE, CONCAVE NORTHWEST, HAVING A RADIUS OF 260.00 FEET, AND WHOSE CHORD BEARS S 15° 41' 10" W FOR A DISTANCE OF 140.59 FEET; THENCE RUN SOUTHWESTERLY ALONG THE ARC OF SAID CURVE, THROUGH A CENTRAL ANGLE OF 31° 22' 20", FOR A DISTANCE OF 142.36 FEET TO A POINT OF TANGENCY; THENCE RUN \$ 31° 22' 20" W FOR A DISTANCE OF 23.25 FEET TO A POINT OF CURVATURE OF A CURVE, CONCAVE NORTHWEST, HAVING A RADIUS OF 350.00 FEET, AND WHOSE CHORD BEARS 5 55° 46' 05" W FOR A DISTANCE OF 289.13 FEET; THENCE RUN SOUTHWESTERLY ALONG THE ARC OF SAID CURVE, THROUGH A CENTRAL ANGLE OF 48° 47' 30", FOR A DISTANCE OF 298.05 FEET TO A POINT OF INTERSECTION WITH A NON-TANGENT LINE; THENCE RUN 5 18° 45' 07" W FOR A DISTANCE OF 95.37 FEET TO A POINT OF INTERSECTION WITH A NON-TANGENT LINE; THENCE RUN 5 18° 45' 07" W FOR A DISTANCE OF 95.37 FEET TO A POINT OF INTERSECTION WITH A NON-TANGENT LINE; THENCE RUN 5 18° 45' 07" W FOR A DISTANCE OF 95.37 FEET TO A POINT OF INTERSECTION WITH A NON-TANGENT LINE; THENCE RUN 5 18° 45' 07" W FOR A DISTANCE OF 95.37 FEET TO A POINT OF INTERSECTION WITH A NON-TANGENT LINE; THENCE RUN 5 18° 45' 07" W FOR A DISTANCE OF 95.37 FEET TO A POINT OF INTERSECTION WITH A NON-TANGENT LINE; THENCE RUN 5 18° 45' 07" W FOR A DISTANCE OF 95.37 FEET TO A POINT OF INTERSECTION WITH A NON-TANGENT LINE; THENCE RUN 5 18° 45' 07" W FOR A DISTANCE OF 95.37 FEET TO A POINT OF INTERSECTION WITH A NON-TANGENT LINE; THENCE RUN 5 18° 45' 07" W FOR A DISTANCE OF 95.37 FEET TO A POINT OF INTERSECTION WITH A NON-TANGENT LINE; THENCE RUN 5 18° 45' 07" W FOR A DISTANCE OF 95.37 FEET TO A POINT OF INTERSECTION WITH A NON-TANGENT LINE; THENCE RUN 5 18° 45' 07" W FOR A DISTANCE OF 95.37 FEET TO A POINT OF INTERSECTION WITH A NON-TANGENT LINE; THENCE RUN 5 18° 45' 07" W FOR A DISTANCE OF 95.37 FEET TO A POINT OF INTERSECTION WITH A NON-TANGENT LINE; THENCE RUN 5 18° 45' 07" W FOR A DISTANCE OF 95.37 FEET TO A POINT OF INTERSECTION WITH A NON-TANGENT LINE; THENCE RUN 5 18° 45' 07" W FOR A DISTANCE OF 95.37 FEET TO A POINT OF INTERSECTION WITH A NON-TANGENT LINE; THENCE RUN 5 45' 07" W FOR A DISTANCE OF 95.37 FEET TO A POINT OF INTERSECTION WITH A NON-TANGENT LINE; THENCE RUN 5 45' 07" W FOR A DISTANCE OF 95.37 FEET TO A POINT OF INTERSECTION WITH A NON-TANGENT LINE; THENCE RUN 5 45' 07" W FOR A DISTANCE OF 95.37 FEET TO A POINT OF INTERSECTION WITH A NON-TANGENT A DISTANCE OF 95.37 FEET TO A POINT OF INTERSECTION WITH A NON A DISTANCE OF 95' 07' W FOR A DISTANCE CURVE, CONCAVE SOUTHWEST, HAVING A RADIUS OF 887,50 FEET, AND WHOSE CHORD BEARS N 80° 41' 08" W FOR A DISTANCE OF 291.04 FEET; THENCE RUN NORTHWESTERLY ALONG THE ARC OF SAID CURVE, THROUGH A CENTRAL ANGLE OF 18° 52' 29", FOR A DISTANCE OF 292,36 FEET TO A POINT OF TANGENCY; THENCE RUN S 89° 52' 38" W FOR A DISTANCE OF 320,27 FEET; THENCE RUN 5 00° 07' 22" E FOR A DISTANCE OF 156.73 FEET TO A POINT OF INTERSECTION WITH A NON-TANGENT CURVE, CONCAVE SOUTHEAST, HAVING A RADIUS OF 425.00 FEET, AND WHOSE CHORD BEARS 5 71° 25' 40" W FOR A DISTANCE OF 17.04 FEET; THENCE RUN SOUTHWESTERLY ALONG THE ARC OF SAID CURVE; THROUGH A CENTRAL ANGLE OF 02° 17' 48", FOR A DISTANCE OF 17.04 FEET TO A POINT OF TANGENCY; THENCE RUN 5 70° 16' 46" W FOR A DISTANCE OF 73.63 FEET TO A POINT OF CURVATURE OF A CURVE, CONCAVE SOUTHEAST, HAVING A ADULS OF 450.00 FEET, AND WHOSE CHORD BEARS 5 62" 91" 26" W FOR A DISTANCE OF 124,56 FEET; THENCE RUN SOUTHWESTERLY ALONG THE ARC OF SAID CURVE, THROUGH A CENTRAL ANGLE OF 15" 54" 40", FOR A DISTANCE OF 124,97 FEET TO A POINT OF COMPOUND CURVATURE OF A CURVE, CONCAVE SOUTHEAST, HAVING A RADIUS OF 575.00 FEET, AND WHOSE CHORD BEARS 5 44\* 10' 21" W FOR A DISTANCE OF 203.57 FEET, THENCE RUN SOUTHWESTERLY ALONG THE ARC OF SAID CURVE, THROUGH A CENTRAL ANGLE OF 20\* 23' 31", FOR A DISTANCE OF 204.65 FEET TO A POINT OF INTERSECTION WITH A NON-TANGENT LINE; THENCE RUN N 71° 08' 43" W FOR A DISTANCE OF 277.37 FEET TO A POINT OF CURVATURE OF A CURVE, CONCAVE SOUTHWEST, HAVING A RADIUS OF 225.00 FEET, AND WHOSE CHORD BEARS N 73° 08' 02" W FOR A DISTANCE OF 15.52 FEET; THENCE RUN NORTHWESTERLY ALONG THE ARC OF SAID CURVE. THROUGH A CENTRAL ANGLE OF 03° 58' 38", FOR A DISTANCE OF 15.62 FEET TO A POINT OF INTERSECTION WITH A NON-TANGENT CURVE, CONCAVE SOUTHWEST, HAVING A RADIUS OF 675.00 FEET, AND WHOSE CHORD BEARS N 34" 36' 29" W FOR A DISTANCE OF 295.95 FEET; THENCE RUN NORTHWESTERLY ALONG THE ARC OF SAID CURVE, THROUGH A CENTRAL ANGLE OF 25" 19' 37", FOR A DISTANCE OF 298.38 FEET TO A POINT OF INTERSECTION WITH A NON-TANGENT LINE; THENCE RUN N 22° 10' 15" E FOR A DISTANCE OF 67.68 FEET TO A POINT OF INTERSECTION WITH A NON-TANGENT CURVE, CONCAVE NORTHEAST, HAVING A RADIUS OF 1487.50 FEET, AND WHOSE CHORD BEARS N 37° 24' 41" W FOR A DISTANCE OF 1506.24 FEET; THENCE RUN NORTHWESTERLY ALONG THE ARC OF SAID CURVE, THROUGH A CENTRAL ANGLE OF 60° 50' 08", FOR A DISTANCE OF 1579,40 FEET TO A POINT OF REVERSE CURVATURE OF A CURVE, CONCAVE SOUTHWEST, HAVING A RADIUS OF 25.00 FEET, AND WHOSE CHORD BEARS N 32° 42' 19" W FOR A DISTANCE OF 21.69 FEET; THENCE RUN NORTHWESTERLY ALONG THE ARC OF SAID CURVE, THROUGH A CENTRAL ANGLE OF 51° 25' 25", FOR A DISTANCE OF 22.44 FEET TO A POINT OF REVERSE CURVATURE OF A CURVE, CONCAVE NORTHEAST, HAVING A RADIUS OF 100.00 FEET, AND WHOSE CHORD BEARS N 46" 08' 46" W FOR A DISTANCE OF 42.51 FEET; THENCE RUN NORTHWESTERLY ALONG THE ARC OF SAID CURVE, THROUGH A CENTRAL ANGLE OF 24" 32" 31", FOR A DISTANCE OF 42.83 FEET TO A POINT OF REVERSE CURVATURE OF A CURVE, CONCAVE SOUTHWEST, HAVING A RADIUS OF 25.00 FEET, AND WHOSE CHORD BEARS N 63" 52' 31" W FOR A DISTANCE OF 25.00 FEET; THENCE RUN NORTHWESTERLY ALONG THE ARC OF SAID CURVE, THROUGH A CENTRAL ANGLE OF 26.18 FEET TO A POINT OF REVERSE CURVATURE OF A CURVE, CONCAVE SOUTHWEST, HAVING A RADIUS OF 25.00 FEET, AND WHOSE CHORD BEARS N 63" 52' 31" W FOR A DISTANCE OF 25.00 FEET; THENCE RUN NORTHWESTERLY ALONG THE ARC OF SAID CURVE, THROUGH A CENTRAL ANGLE OF 60" 00' 00", FOR A DISTANCE OF 26.18 FEET TO A POINT OF INTERSECTION WITH A NON-TANGENT LINE; THENCE RUN N 03" 52' 31" W FOR A DISTANCE OF 75.00 FEET TO A POINT OF INTERSECTION WITH A NON-TANGENT CURVE, CONCAVE NORTHWEST, HAVING A RADIUS OF 25.00 FEET, AND WHOSE CHORD BEARS N 56° 07' 29" E FOR A DISTANCE OF 25.00 FEET; THENCE RUN NORTHEASTERLY ALONG THE ARC OF SAID CURVE, THROUGH A CENTRAL ANGLE OF 60° 00' 00", FOR A DISTANCE OF 26.18 FEET TO A POINT OF REVERSE CURVATURE OF A CURVE, CONCAVE SOUTHEAST, HAVING A RADIUS OF 100.00 FEET, AND WHOSE CHORD BEARS N 44\* 35' 34" E FOR A DISTANCE OF 63.35 FEET; THENCE RUN NORTHEASTERLY ALONG THE ARC OF SAID CURVE, THROUGH A CENTRAL ANGLE OF 36\* 56' 09", FOR A DISTANCE OF 64.47 FEET TO A POINT OF REVERSE CURVATURE CURVE, CONCAVE NORTHWEST, HAVING A RADIUS OF 25.00 FEET, AND WHOSE CHORD BEARS N 40° 16' 27" E FOR A DISTANCE OF 19.36 FEET; THENCE RUN NORTHEASTERLY ALONG THE ARC OF SAID CURVE, THROUGH A CENTRAL ANGLE OF 45" 34' 23", FOR A DISTANCE OF 19.88 FEET TO A POINT OF TANGENCY; THENCE RUN N 17" 29' 16" E FOR A DISTANCE OF 111.32 FEET TO A POINT OF CURVATURE OF A CURVE, CONCAVE SOUTHEAST, HAVING A RADIUS OF 600.00 FEET, AND WHOSE CHORD BEARS N 31\* 45' 36" E FOR A DISTANCE OF 295.84 FEET: THENCE RUN NORTHEASTERLY ALONG THE ARC OF SAID CURVE, THROUGH A CENTRAL ANGLE OF 28\* 32' 41", FOR A DISTANCE OF 295.84 FEET TO A POINT OF COMPOUND CURVATURE OF A CURVE, CONCAVE SOUTHEAST, HAVING A RADIUS OF 1840.00 FEET, AND WHOSE CHORD BEARS N 49" 56' 45" E FOR A DISTANCE OF 251.15 FEET; THENCE RUN NORTHEASTERLY ALONG THE ARC OF SAID CURVE, THROUGH A CENTRAL ANGLE OF 07" 49' 36", FOR A DISTANCE OF 251.35 FEET TO A POINT OF INTERSECTION WITH A NON-TANGENT LINE; THENCE RUN \$ 35° 08' 27" E FOR A DISTANCE OF 100.00 FEET TO A POINT OF INTERSECTION WITH A NON-TANGENT CURVE, CONCAVE SOUTHEAST, HAVING A RADIUS OF 1740.00 FEET, AND WHOSE CHORD BEARS N 69" 07' 06" E FOR A DISTANCE OF 915.92 FEET; THENCE RUN NORTHEASTERLY ALONG THE ARC OF SAID CURVE, THROUGH A CENTRAL ANGLE OF 30" 31' 10", FOR A DISTANCE OF 926.84 FEET TO THE POINT OF BEGINNING; CONTAINING 77.844 ACRES, MORE OR LESS.

SECTS 3, 4, & 5, T30S, R37E

APPROX, CDD BOUNDARY

### EXHIBIT 2 - LEGAL DESCRIPTION AREA - 453.794 ± AC. CYPRESS BAY WEST CDD PHASE 1

Dewberry°

DATE: November 29, 2021

#### AND WHOSE CHORD BEARS N 55° 46' 05" E FOR A DISTANCE OF 289.13 FEET; THENCE RUN NORTHEASTERLY ALONG THE ARC OF SAID CURVE, THROUGH A CENTRAL ANGLE OF 48° 47' 30", FOR A DISTANCE OF 298.05 FEET TO A POINT OF TANGENCY; THENCE RUN N 31" 22' 20" E FOR A DISTANCE OF 23.26 FEET; THENCE RUN S 06° 50' 39" E FOR A DISTANCE OF 133.29 FEET TO A POINT OF INTERSECTION WITH A NON-TANGENT CURVE, CONCAVE SOUTHWEST, HAVING A RADIUS OF 1280.00 FEET, AND WHOSE CHORD BEARS S 81\* 26' 45" E FOR A DISTANCE OF 720.14 FEET; THENCE RUN SOUTHEASTERLY ALONG THE ARC OF SAID CURVE, THROUGH A CENTRAL ANGLE OF 32° 40' 34", FOR A DISTANCE OF 729.99 FEET TO A POINT OF COMPOUND CURVATURE OF A CURVE, CONCAVE SOUTHWEST; HAVING A RADIUS OF 480.00 FEET, AND WHOSE CHORD BEARS \$ 55" 58' 25" E FOR A DISTANCE OF 152.40 FEET; THENCE RUN SOUTHEASTERLY ALONG THE ARC OF SAID CURVE, THROUGH A CENTRAL ANGLE OF 18° 16' 06", FOR A DISTANCE OF 153.04 FEET TO A POINT OF TANGENCY; THENCE RUN S 46° 50' 22" E FOR A DISTANCE OF 174.47 FEET TO A POINT OF CURVATURE OF A CURVE, CONCAVE NORTHEAST, HAVING A RADIUS OF 1000.00 FEET, AND WHOSE CHORD BEARS \$ 53° 30' 50" E FOR A DISTANCE OF 232.46 FEET; THENCE RUN SOUTHEASTERLY ALONG THE ARC OF SAID CURVE, THROUGH A CENTRAL ANGLE OF 13° 20' 57", FOR A DISTANCE OF 232.99 FEET TO A POINT OF TANGENCY; THENCE RUN S 60° 11' 18" E FOR A DISTANCE OF 191.82 FEET TO A POINT OF CURVATURE OF A CURVE, CONCAVE NORTHWEST, HAVING A RADIUS OF 25:00 FEET, AND WHOSE CHORD BEARS N 74° 48' 42" E FOR A DISTANCE OF 35.36 FEET; THENCE RUN NORTHEASTERLY ALONG THE ARC OF SAID CURVE, THROUGH A CENTRAL ANGLE OF 90° 00' 00", FOR A DISTANCE OF 39.27 FEET TO A POINT OF TANGENCY; THENCE RUN N 29° 48' 42" E FOR A DISTANCE OF 126.82 FEET TO A POINT OF CURVATURE OF A CURVE, CONCAVE SOUTHEAST, HAVING A RADIUS OF 680.00 FEET, AND WHOSE CHORD BEARS N 53" 54" 19" E FOR A DISTANCE OF 555.19 FEET; THENCE RUN NORTHEASTERLY ALONG THE ARC OF SAID CURVE, THROUGH A CENTRAL ANGLE OF 48" 11' 15", FOR A DISTANCE OF 571.90 FEET TO A POINT OF INTERSECTION WITH A NON-TANGENT LINE; THENCE RUN S 00° 01' 02" W FOR A DISTANCE OF 1252.63 FEET; THENCE RUN S 89° 42' 39" E FOR A DISTANCE OF 1181.14 FEET; THENCE \$ 00° 45' 16" W A DISTANCE OF 200.01 FEET TO THE POINT OF BEGINNING; CONTAINING 185.669 ACRES, MORE OR LESS. APPROX. CDD BOUNDARY SECTS 3, 4, & 5, T30S, R37E EXHIBIT 2 - LEGAL DESCRIPTION AREA - 453.794 ± AC. CYPRESS BAY WEST CDD PHASE 2 Dewberry\*

DATE: November 29, 2021

33, LOT 34, LOT 63 AND LOT 64 OF SAN-SEBASTIAN FARMS, SECTION 5, TOWNSHIP 30 SOUTH, RANGE 37 EAST, ACCORDING TO THE PLAT THEREOF, AS RECORDED IN PLAT BOOK 6, PAGE 77, OF THE PUBLIC RECORDS OF BREVARD COUNTY, FLORIDA, BEING MORE PARTICULARLY DESCRIBED AS FOLLOWS: COMMENCE AT THE SOUTHEAST CORNER OF SAID SECTION 4; THENCE RUN N 01\* 11' 38" W ALONG THE EAST LINE OF SAID SECTION 4 FOR A DISTANCE OF 7.46 FEET TO A POINT ON THE EAST LINE OF SAID SECTION 4; THENCE RUN N 89° 52' 37" E FOR A DISTANCE OF 129.17 FEET TO THE WEST RIGHT OF WAY LINE OF BABCOCK STREET (A 100 FOOT WIDE RIGHT OF WAY); THENCE RUN N 00° 45' 16" E ALONG SAID WEST RIGHT OF WAY LINE FOR A DISTANCE OF 291.62 FEET TO THE POINT OF BEGINNING OF THE HEREIN DESCRIBED PARCEL; THENCE RUN N 89° 42' 39" W FOR A DISTANCE OF 1214.31 FEET TO A POINT OF CURVATURE OF A CURVE, CONCAVE SOUTHEAST, HAVING A RADIUS OF 1000.00 FEET, AND WHOSE CHORD BEARS S 78° 39' 00" W FOR A DISTANCE OF 403.49 FEET; THENCE RUN SOUTHWESTERLY ALONG THE ARC OF SAID CURVE, THROUGH A CENTRAL ANGLE OF 23° 16' 41", FOR A DISTANCE OF 406.28 FEET TO A POINT OF TANGENCY; THENCE RUN S 67° 00' 40" W FOR A DISTANCE OF 328.03 FEET TO A POINT OF CURVATURE OF A CURVE, CONCAVE NORTHWEST, HAVING A RADIUS OF 1200.00 FEET, AND WHOSE CHORD BEARS S 78° 26' 39" W FOR A DISTANCE OF 475.74 FEET; THENCE RUN SOUTHWESTERLY ALONG THE ARC OF SAID CURVE, THROUGH A CENTRAL ANGLE OF 22° 51' 58", FOR A DISTANCE OF 478.91 FEET TO A POINT OF TANGENCY, ALSO BEING THE SOUTH LINE OF PARCEL B, AS DESCRIBED IN OFFICIAL RECORDS BOOK 3480, PAGE 685, OF THE PUBLIC RECORDS OF BREVARD COUNTY, FLORIDA; THENCE RUN S 89° 52' 38" W ALONG THE SOUTH LINE OF SAID PARCEL B FOR A DISTANCE OF 588.09 FEET; THENCE RUN N 00° 07' 22" W FOR A DISTANCE OF 200.00 FEET; THENCE RUN S 89° 52' 38" W FOR A DISTANCE OF 3155.67 FEET; THENCE RUN N 00° 07' 22" W FOR A DISTANCE OF 74.96 FEET TO A POINT OF INTERSECTION WITH A NON-TANGENT CURVE, CONCAVE NORTHWEST, HAVING A RADIUS OF 225.00 FEET AND WHOSE CHORD BEARS N 31\* 44' 37" E FOR A DISTANCE OF 237.57 FEET; THENCE RUN NORTHEASTERLY ALONG THE ARC OF SAID CURVE, THROUGH A CENTRAL ANGLE OF 63° 43' 57", FOR A DISTANCE OF 250.28 FEET TO A POINT OF TANGENCY; THENCE RUN N 00° 07' 22" W FOR A DISTANCE OF 1143.70 FEET TO A POINT OF CURVATURE OF A CURVE, CONCAVE SOUTHWEST, HAVING A RADIUS OF 675.00 FEET, AND WHOSE CHORD BEARS N 09° 50' 34" W FOR A DISTANCE OF 227.92 FEET; THENCE RUN NORTHWESTERLY ALONG THE ARC OF SAID CURVE, THROUGH A CENTRAL ANGLE OF 19° 26' 23", FOR A DISTANCE OF 229.02 FEET TO A POINT OF REVERSE CURVATURE OF A CURVE, CONCAVE SOUTHEAST, HAVING A RADIUS OF 250.00 FEET AND WHOSE CHORD BEARS N 22° 47' 04" E FOR A DISTANCE OF 336.81 FEET; THENCE RUN NORTHEASTERLY ALONG THE ARC OF SAID CURVE, THROUGH A CENTRAL ANGLE OF 84° 41' 39", FOR A DISTANCE OF 369.55 FEET TO A POINT OF INTERSECTION WITH A NON-TANGENT LINE; THENCE RUN N 24" 52' 07" W FOR A DISTANCE OF 125.00 FEET; THENCE RUN N 65° 07' 53" E FOR A DISTANCE OF 20.65 FEET; THENCE RUN N 83\* 26' 35" E FOR A DISTANCE OF 377.34 FEET TO A POINT OF CURVATURE OF A CURVE, CONCAVE NORTHWEST, HAVING A RADIUS OF 325.00 FEET, AND WHOSE CHORD BEARS N 71" 43' 01" E FOR A DISTANCE OF 132.10 FEET; THENCE RUN NORTHEASTERLY ALONG THE ARC OF SAID CURVE, THROUGH A CENTRAL ANGLE OF 23° 27' 08", FOR A DISTANCE OF 133.03 FEET TO A POINT OF TANGENCY; THENCE RUN N 59° 59' 27" E FOR A DISTANCE OF 33.34 FEET TO A POINT OF INTERSECTION WITH A NON-TANGENT CURVE, CONCAVE NORTHEAST, HAVING A RADIUS OF 1487.50 FEET, AND WHOSE CHORD BEARS S 49° 38' 29" E FOR A DISTANCE OF 928.59 FEET; THENCE RUN SOUTHEASTERLY ALONG THE ARC OF SAID CURVE, THROUGH A CENTRAL ANGLE OF 36° 22' 31", FOR A DISTANCE OF 944.37 FEET TO A POINT OF INTERSECTION WITH A NON-TANGENT LINE; THENCE RUN \$ 22° 10' 15" W FOR A DISTANCE OF 67.68 FEET TO A POINT OF INTERSECTION WITH A NON-TANGENT CURVE, CONCAVE SOUTHWEST, HAVING A RADIUS OF 675.00 FEET, AND WHOSE CHORD BEARS S 34° 36' 29" E FOR A DISTANCE OF 295.95 FEET; THENCE RUN SOUTHEASTERLY ALONG THE ARC OF SAID CURVE, THROUGH A CENTRAL ANGLE OF 25\* 19' 37", FOR A DISTANCE OF 298.38 FEET TO A POINT OF INTERSECTION WITH A NON-TANGENT CURVE, CONCAVE SOUTHWEST, HAVING A RADIUS OF 225.00 FEET, AND WHOSE CHORD BEARS S 73° 08' 02" E FOR A DISTANCE OF 15.62 FEET; THENCE RUN SOUTHEASTERLY ALONG THE ARC OF SAID CURVE, THROUGH A CENTRAL ANGLE OF 03\* 58' 38", FOR A DISTANCE OF 15.62 FEET TO A POINT OF TANGENCY; THENCE RUN S 71\* 08' 43" E FOR A DISTANCE OF 277.37 FEET TO A POINT OF INTERSECTION WITH A NON-TANGENT CURVE, CONCAVE SOUTHEAST, HAVING A RADIUS OF 575.00 FEET, AND WHOSE CHORD BEARS N 44° 10' 21" E FOR A DISTANCE OF 203.57 FEET; THENCE RUN NORTHEASTERLY ALONG THE ARC OF SAID CURVE, THROUGH A CENTRAL ANGLE OF 20° 23' 31", FOR A DISTANCE OF 204.65 FEET TO A POINT OF COMPOUND CURVATURE OF A CURVE, CONCAVE SOUTHEAST, HAVING A RADIUS OF 450.00 FEET, AND WHOSE CHORD BEARS N 62° 19' 26" E FOR A DISTANCE OF 124.56 FEET; THENCE RUN NORTHEASTERLY ALONG THE ARC OF SAID CURVE, THROUGH A CENTRAL ANGLE OF 15° 54' 40", FOR A DISTANCE OF 124.97 FEET TO A POINT OF TANGENCY; THENCE RUN N 70° 16' 46" E FOR A DISTANCE OF 73.63 FEET TO A POINT OF CURVATURE OF A CURVE, CONCAVE SOUTHEAST, HAVING A RADIUS OF 425.00 FEET, AND WHOSE CHORD BEARS N 71° 25' 40" E FOR A DISTANCE OF 17.04 FEET; THENCE RUN NORTHEASTERLY ALONG THE ARC OF SAID CURVE, THROUGH A CENTRAL ANGLE OF 02° 17' 48", FOR A DISTANCE OF 17.04 FEET TO A POINT OF INTERSECTION WITH A NON-TANGENT LINE; THENCE RUN N 00° 07' 22" W FOR A DISTANCE OF 156.73 FEET; THENCE RUN N 89° 52' 38" E FOR A DISTANCE OF 320.27 FEET TO A POINT OF CURVATURE OF A CURVE, CONCAVE SOUTHWEST, HAVING A RADIUS OF 887.50 FEET, AND WHOSE CHORD BEARS S 80° 41' 08" E FOR A DISTANCE OF 291.04 FEET; THENCE RUN SOUTHEASTERLY ALONG THE ARC OF SAID CURVE, THROUGH A CENTRAL ANGLE OF 18° 52' 29", FOR A DISTANCE OF 292.36 FEET TO A POINT OF INTERSECTION WITH A NON-TANGENT LINE; THENCE RUN N 18° 45' 07" E FOR A DISTANCE OF 95.37 FEET TO A POINT OF INTERSECTION WITH A NON-TANGENT CURVE, CONCAVE NORTHWEST, HAVING A RADIUS OF 350.00 FEET,

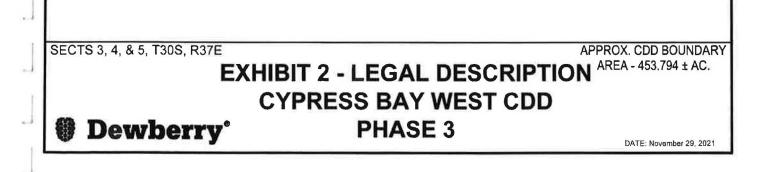
A PARCEL OF LAND BEING A PORTION OF SECTIONS 3 AND 4, TOWNSHIP 30 SOUTH, RANGE 37 EAST, BREVARD COUNTY, FLORIDA, AND A PORTION OF LOT

LEGAL DESCRIPTION: CYPRESS BAY WEST PHASE 2

#### LEGAL DESCRIPTION: CYPRESS BAY WEST PHASE 3

A PARCEL OF LAND BEING A PORTION OF SECTION 4, TOWNSHIP 30 SOUTH, RANGE 37 EAST, BREVARD COUNTY, FLORIDA, AND A PORTION OF LOT 8, LOT 25 THROUGH LOT 34, ALL OF LOT 35 THROUGH LOT 39, A PORTION OF LOT 40 AND A PORTION OF LOT 57 THROUGH LOT 64 OF SAN-SEBASTIAN FARMS, SECTION 5, TOWNSHIP 30 SOUTH, RANGE 37 EAST, ACCORDING TO THE PLAT THEREOF, AS RECORDED IN PLAT BOOK 6, PAGE 77, OF THE PUBLIC RECORDS OF BREVARD COUNTY, FLORIDA, BEING MORE PARTICULARLY DESCRIBED AS FOLLOWS:

COMMENCE AT THE SOUTHEAST CORNER OF SECTION 5, TOWNSHIP 30 SOUTH, RANGE 37 EAST, BREVARD COUNTY, FLORIDA; THENCE RUN N 00° 12' 44" E ALONG THE EAST LINE OF SAID SECTION 5 FOR A DISTANCE OF 98.91 FEET TO THE POINT OF BEGINNING OF THE HEREIN DESCRIBED PARCEL; THENCE RUN S 89° 44' 18" W ALONG THE APPROXIMATE CENTERLINE OF A DITCH FOR A DISTANCE OF 2617.10 FEET; THENCE RUN N 00° 13' 32" E FOR A DISTANCE OF 4069.14 FEET; THENCE RUN S 13° 40' 29" E FOR A DISTANCE OF 150.76 FEET TO A POINT OF INTERSECTION WITH A NON-TANGENT CURVE, CONCAVE NORTHEAST, HAVING A RADIUS OF 461.27 FEET, AND WHOSE CHORD BEARS S 56° 07' 45" E FOR A DISTANCE OF 515.79 FEET; THENCE RUN SOUTHEASTERLY ALONG THE ARC OF SAID CURVE, THROUGH A CENTRAL ANGLE OF 67° 59' 16", FOR A DISTANCE OF 547.34 FEET TO A POINT OF TANGENCY; THENCE RUN N 89° 52' 37" E FOR A DISTANCE OF 700.04 FEET TO A POINT OF CURVATURE OF A CURVE, CONCAVE SOUTHWEST, HAVING A RADIUS OF 225.00 FEET, AND WHOSE CHORD BEARS S 44° 49' 10" E FOR A DISTANCE OF 319.88 FEET; THENCE RUN SOUTHEASTERLY ALONG THE ARC OF SAID CURVE, THROUGH A CENTRAL ANGLE OF 90° 36' 27", FOR A DISTANCE OF 355.81 FEET TO A POINT OF TANGENCY; THENCE RUN S 00° 29' 04" W FOR A DISTANCE OF 244.67 FEET TO A POINT OF CURVATURE OF A CURVE, CONCAVE NORTHEAST, HAVING A RADIUS OF 125.00 FEET, AND WHOSE CHORD BEARS S 44° 49' 10" E FOR A DISTANCE OF 177.71 FEET; THENCE RUN SOUTHEASTERLY ALONG THE ARC OF SAID CURVE, THROUGH A CENTRAL ANGLE OF 90° 36' 27", FOR A DISTANCE OF 197.67 FEET TO A POINT OF TANGENCY; THENCE RUN N 89° 52' 37" E FOR A DISTANCE OF 104.86 FEET TO A POINT OF CURVATURE OF A CURVE, CONCAVE NORTHWEST, HAVING A RADIUS OF 375.00 FEET, AND WHOSE CHORD BEARS N 76° 33' 44" E FOR A DISTANCE OF 172.73 FEET; THENCE RUN NORTHEASTERLY ALONG THE ARC OF SAID CURVE, THROUGH A CENTRAL ANGLE OF 26° 37' 46", FOR A DISTANCE OF 174.29 FEET TO A POINT OF TANGENCY; THENCE RUN N 63° 14' 51" E FOR A DISTANCE OF 158.48 FEET; THENCE RUN N 00° 00' 46" W FOR A DISTANCE OF 97.55 FEET; THENCE RUN N 89° 52' 37" E FOR A DISTANCE OF 178.45 FEET TO A POINT OF CURVATURE OF A CURVE, CONCAVE NORTHWEST, HAVING A RADIUS OF 225.00 FEET, AND WHOSE CHORD BEARS N 57° 39' 17" E FOR A DISTANCE OF 239.94 FEET; THENCE RUN NORTHEASTERLY ALONG THE ARC OF SAID CURVE, THROUGH A CENTRAL ANGLE OF 64° 26' 40", FOR A DISTANCE OF 253.07 FEET TO A POINT OF INTERSECTION WITH A NON-TANGENT LINE; THENCE RUN S 72° 30' 44" E FOR A DISTANCE OF 200.00 FEET; THENCE RUN \$ 17° 29' 16" W FOR A DISTANCE OF 99.80 FEET TO A POINT OF CURVATURE OF A CURVE, CONCAVE NORTHWEST, HAVING A RADIUS OF 25.00 FEET, AND WHOSE CHORD BEARS S 40° 16' 27" W FOR A DISTANCE OF 19.36 FEET; THENCE RUN SOUTHWESTERLY ALONG THE ARC OF SAID CURVE, THROUGH A CENTRAL ANGLE OF 45° 34' 23", FOR A DISTANCE OF 19.88 FEET TO A POINT REVERSE CURVATURE OF A CURVE, CONCAVE SOUTHEAST, HAVING A RADIUS OF 100.00 FEET, AND WHOSE CHORD BEARS S 44° 35' 34" W FOR A DISTANCE OF 63.35 FEET; THENCE RUN SOUTHWESTERLY ALONG THE ARC OF SAID CURVE, THROUGH A CENTRAL ANGLE OF 36° 56' 09", FOR A DISTANCE OF 64.47 FEET TO A POINT OF REVERSE CURVATURE OF A CURVE, CONCAVE NORTHWEST, HAVING A RADIUS OF 25.00 FEET, AND WHOSE CHORD BEARS \$ 56° 07' 29" W FOR A DISTANCE OF 25.00 FEET; THENCE RUN SOUTHWESTERLY ALONG THE ARC OF SAID CURVE, THROUGH A CENTRAL ANGLE OF 60° 00' 00", FOR A DISTANCE OF 26.18 FEET TO A POINT OF INTERSECTION WITH A NON-TANGENT LINE; THENCE RUN S 03° 52' 31" E FOR A DISTANCE OF 75.00 FEET TO A POINT OF INTERSECTION WITH A NON-TANGENT CURVE, CONCAVE SOUTHWEST, HAVING A RADIUS OF 25.00 FEET, AND WHOSE CHORD BEARS S 63° 52' 31" E FOR A DISTANCE OF 25.00 FEET; THENCE RUN SOUTHEASTERLY ALONG THE ARC OF SAID CURVE, THROUGH A CENTRAL ANGLE OF 60° 00' 00", FOR A DISTANCE OF 26.18 FEET TO A POINT OF REVERSE CURVATURE OF A CURVE, CONCAVE NORTHEAST, HAVING A RADIUS OF 100.00 FEET, AND WHOSE CHORD BEARS 5 46° 08' 46" E FOR A DISTANCE OF 42.51 FEET; THENCE RUN SOUTHEASTERLY ALONG THE ARC OF SAID CURVE, THROUGH A CENTRAL ANGLE OF 24° 32' 31", FOR A DISTANCE OF 42.83 FEET TO A POINT OF REVERSE CURVATURE OF A CURVE, CONCAVE SOUTHWEST, HAVING A RADIUS OF 25.00 FEET, AND WHOSE CHORD BEARS \$ 32° 42' 19" E FOR A DISTANCE OF 21.69 FEET; THENCE RUN SOUTHEASTERLY ALONG THE ARC OF SAID CURVE, THROUGH A CENTRAL ANGLE OF 51° 25' 25", FOR A DISTANCE OF 22.44 FEET TO A POINT OF REVERSE CURVATURE OF A CURVE, CONCAVE NORTHEAST, HAVING A RADIUS OF 1487.50 FEET, AND WHOSE CHORD BEARS \$ 19° 13' 25" E FOR A DISTANCE OF 630.22 FEET; THENCE RUN SOUTHEASTERLY ALONG THE ARC OF SAID CURVE, THROUGH A CENTRAL ANGLE OF 24° 27' 37", FOR A DISTANCE OF 635.03 FEET TO A POINT OF INTERSECTION WITH A NON-TANGENT LINE; THENCE RUN S 59° 59' 27" W FOR A DISTANCE OF 33.34 FEET TO A POINT OF CURVATURE OF A CURVE, CONCAVE NORTHWEST, HAVING A RADIUS OF 325.00 FEET, AND WHOSE CHORD BEARS S 71° 43' 01" W FOR A DISTANCE OF 132.10 FEET; THENCE RUN SOUTHWESTERLY ALONG THE ARC OF SAID CURVE, THROUGH A CENTRAL ANGLE OF 23° 27' 08", FOR A DISTANCE OF 133.03 FEET TO A POINT OF TANGENCY; THENCE RUN S 83° 26' 35" W FOR A DISTANCE OF 377.34 FEET; THENCE RUN S 65° 07' 53" W FOR A DISTANCE OF 20.65 FEET; THENCE RUN S 24° 52' 07" E FOR A DISTANCE OF 125.00 FEET TO A POINT OF INTERSECTION WITH A NON-TANGENT CURVE, CONCAVE SOUTHEAST, HAVING A RADIUS OF 250.00 FEET AND WHOSE CHORD BEARS S 22° 47' 04" W FOR A DISTANCE OF 336.81 FEET; THENCE RUN SOUTHWESTERLY ALONG THE ARC OF SAID CURVE, THROUGH A CENTRAL ANGLE OF 84° 41' 39", FOR A DISTANCE OF 369.55 FEET TO A POINT OF REVERSE CURVATURE OF A CURVE, CONCAVE SOUTHWEST, HAVING A RADIUS OF 675.00 FEET AND WHOSE CHORD BEARS S 09° 50' 34" E FOR A DISTANCE OF 227.92 FEET; THENCE RUN SOUTHEASTERLY ALONG THE ARC OF SAID CURVE, THROUGH A CENTRAL ANGLE OF 19° 26' 23", FOR A DISTANCE OF 229.02 FEET TO A POINT OF TANGENCY; THENCE RUN S 00° 07' 22" E FOR A DISTANCE OF 1143.70 FEET TO A POINT OF CURVATURE OF A CURVE, CONCAVE NORTHWEST, HAVING A RADIUS OF 225.00 FEET, AND WHOSE CHORD BEARS S 31° 44' 37" W FOR A DISTANCE OF 237.57 FEET; THENCE RUN SOUTHWESTERLY ALONG THE ARC OF SAID CURVE, THROUGH A CENTRAL ANGLE OF 63° 43' 57", FOR A DISTANCE OF 250.28 FEET TO A POINT OF INTERSECTION WITH A NON-TANGENT LINE; THENCE RUN \$ 00° 07' 22" E FOR A DISTANCE OF 74.96 FEET; THENCE RUN N 89° 52' 38" E FOR A DISTANCE OF 3155.67 FEET; THENCE RUN S 00° 07' 22" E FOR A DISTANCE OF 200.00 FEET; THENCE RUN S 89° 52' 38" W FOR A DISTANCE OF 2514.25 FEET; THENCE RUN S 00° 13' 56" W FOR A DISTANCE OF 29.65 FEET TO THE POINT OF BEGINNING; CONTAINING 190.281 ACRES, MORE OR LESS.







CYPRESS BAY WEST CDD 2300 GLADES RD #410W BOCA RATON, FL 33431 ATTN DISTRICT MANAGER

#### STATE OF FLORIDA COUNTY OF BREVARD

Before the undersigned authority personally appeared said legal clerk, who on oath says that he or she is a Legal Advertising Representative of the <u>FLORIDA TODAY</u> a daily newspaper published in Brevard County, Florida that the attached copy of advertisement, being a Legal Ad in the matter of

#### PUBLIC NOTICE

as published in FLORIDA TODAY in the issue(s) of

#### 5/24/2022; 5/31/2022

Affiant further says that the said <u>FLORIDA TODAY</u> is a newspaper in said Brevard County, Florida and that the said newspaper has heretofore been continuously published in said Brevard County, Florida each day and has been entered as periodicals matter at the post office in **MELBOURNE** in said Brevard County, Florida, for a period of one year next preceding the first publication of the attached copy of advertisement; and affiant further says that he or she has never paid nor promised any person, firm or corporation any discount, rebate, commission or refund for the purpose of securing this advertisement for publication in the said newspaper.

Sworn to and Subscribed before me this 31<sup>st</sup> day of May 2022 by legal clerk who is personally known to me

Affiant Notary State of Wiseo of Brown

My commission expires

NANCY HEYRMAN Notary Public State of Wisconsin

Publication Cost: \$5,171.60 Ad No: GCI0887481 Customer No: 0000001387 PO#: PUBLIC NOTICE

June 15, 2022

DATE: June 15, 2022 TIME: June 15, 2022 TIME: June 15, 2022 TIME: June 15, 2022 The purpose of the purpose

A description of the property to be assessed and the amount to be assessed to each piece or parcel of property may be A description of the property in the statement of the property of the property of the property may be provided as a statement of the property of the special and of the down of the statement of the statement of the Roton, Roton, Roton, Roton, Statement of the agencies and other down most references have near be obtained for the Ostici Disc.

Proposed Debt Assessments

The proposed Debt Assessments are in an amount not-to-exceed \$64,655,000 (principal only, not including interes or collection costs or early payment discounts), and are as follows:				
Product Type	# Units	ERUs	Total Debt Assessment per Unit	Annual Debt Assessment Per Unit
ΤH	124	0.7	\$33,745	\$2,608
SF 50*	1,042	1.0	\$48,207	\$3,726
SF 60"	177	1.2	\$57,848	\$4,471

(book), for all in contacting all unterclumes, Preserved that all affected property environs have the right to appear and comment at the public treamlys and meeting and may also leave that all affected property environs have the right to appear and unterclumes. Each periors who do cause the stream of the stream proceedings is made, holdword with the testimony and evidence upon which such appeals is to be based.

ESOLUTION 2022-25

UTION 2022-25 A RESOLUTION OF THE BOARD OF SUPERVISORS OF THE CYTRESS BAY WEST COMMUNITY BAYGLOWHDY, OF THE DEPARTING SPECIAL TS DECLAVING DE DUALING THE DO DOT OF THE DEPARTMENTS, THE PORTION TO BE FAID DEVISION AND THE DO DOT OF THE DEPARTMENTS, THE PORTION TO DE FAID DEVISIONATIVE THE LUNGE UP AND THANG IN WHEN THE ASSESSMENTS AND THE ANALYSIS AND THANG IN WHEN THE ASSESSMENTS AND THE ASSESSMENT SA DO THE MANNER AND THANG IN WHEN THE ASSESSMENTS AND THE ASSESSMENT AND THE PRELIMINARY ASSESSMENT FOLL ADDRESSING THE SETTING OF PURICH CHAINING, PHOTODIO FOR FUDICATION OF THIS RESOLUTION, AND ADDRESSING THE CHAINING, SHOTIDHO FOR FUDICATION OF THIS RESOLUTION, AND ADDRESSING THE CHAINING, SHOTIDHO FOR FUDICATION OF THIS RESOLUTION, AND ADDRESSING THE CHAINING, SHOTIDHO THE DEPARTMENT AND ADDRESSING THE ADD

WHEREAS, the Cypress Bay West Community Development District ("District") is a local unit of special-ment organized and existing under and pursuant to Chapter 190, Florida Statutes; and

mment oparated and ensuing under and pursuant to chapter trav, from a saturise, and MMETERS4, the function sub-other days (hosper 100, fronts) failured, to france, function, ensublish, accuries instance, its, exiend, construct, or rescontract trackways, sever and water distribution systems, stormwater management/archiveck-menness, landscape, instainon and only features, conservation and miligitants, insteel, tiptiling and other infrastructure cts, and services necessitated by the development of, and serving lands within, the District; and

projects, and services necessitated by the development of, and serving tains within, the users, and WHEREAG, the Districk herely developments buildings, includ, pAn, establish, construct or reconstruct, enlarge or extent, explo, acque, acquest, applied markash the portion of the infrastructure improvements comprising the District Forey development the provide service and the portion of the infrastructure improvements comprising the District Forey development the provide service and the portion of the infrastructure improvements comprising the District Forey development the provide service and the portion of the District to pay for all or a portion of the cost of the Polycet by the wyo of special weight and the service and the interfaced service of the District to pay for all or a portion of the cost of the Polycet by the wyo of special sessments 1 (Assessments) using the interfaced service of the District to pay for all or a portion of the cost of the Polycet by the wyo of special sessments 1 (Assessments) and the interfaced service of the District to pay for all or a poly of the District to pay for all or a polycet and the backs 10 (Assessments) (Assesssments) (Assessments) (Assessments) (Assessmen

LATTHORTY FOR THIS RESOLUTION; NICORPORATION OF RECITALS. This Resolution is adopted portunate to the revisions of Flokks (including which limitation Capacity 10, 199 and 197, Jonids Statkets, The recellar Stated above are compositions of Flokks (Including which limitation Capacity 10, 199 and 197, Jonids Statkets, The recellar Stated above are compositions of Flokks (Including which limitation Capacity and correct statements.
 2. DECLARATION OF ASSESSMENTS. The Board theorety anclarity that it has determined to undertake the Project and to driving an aponice of the root thereof by the Assessments.
 3. DESGRAMMENT THE IATIME Constraints and an advance of the statements.

delay all or a pontion of the cost litered by the Assessments.
a. DESIGNATION THE MATURE AND LOCATION OF IMPTOVEMENTS. The native and general (ocation of and plans and described in Exhibit N., which is on file at the Össict Percess Office. Exhibit B as also or file and available for polek regerion at its assiss measures.
4. DECLAIMING THE TOTAL ESTIMATED COST OF THE IMPROVEMENTS, THE PORTION TO BE PAID BY ASSESSMENTS AND THE MARK AND THE M

А. В.

a, you in the monitor new infinite methods in the Adda Same I and to be Prace. The total estimated cost of the Project is \$52(65)(211 ( Semitrated Cost?) The Assessments will defay approximately \$24(55)(200, which is the autopated maximum par value boots and which indications all or a potentiation to interest and costection costs. On an annual basis, the Asses will defay from emerging and \$2(12)(13) (semitrated and costection costs). On an annual basis, the Asses will defay from emerging \$2(12)(14) (semitrated and costs).

well delay to more than \$22,123,14 per year, again as set forth in Exhibit 8. The marker in which the Associations table as populated and pack is set form in Exhibit 8, as may be monthed by supplemental assessment resolutions. The Associations well constitute a "master" few which may be imposed which all first populations and associations of the more set first filler set as the set of the set of the set determined by supplemental assessment resolutions. With respect to each less set units, a test set of bords, and determined by supplemental assessment resolutions. With respect to each less set units, a test set of bords, and determined by supplemental assessment resolutions. With respect to each less set units, and and and determined by supplemental assessment resolutions. The head associations in the set of the set o c.

Interversible right in its sub discription to select objection methods is any planet, and plant plant and plant plant and plant p

auroud installments from which the assessment may be obvided, which assessment roll is hereby adopted and approved as to District's previntary assassment edit. 8. PURICE REARINGS DECLARED; DIRECTION TO PROVIDE NOTICE OF THE MEMBRISS, Prevalent to Sections 1995 (1995) (199

PUBLIC HEARINGS AND M	MEETING
DATE:	June 15, 2022
TIME:	11:00 a.m. (EST)
LOCATION:	Kays Bar-B-Que & Steaks 1552 West King Street
	Cocoa, Florida 32926
The purpose of the public hearings is to hear comm District improvements as identified in the preliminary asses Interested parties may appear at that hearing or submit their o	isment mill a copy of which is on file and as set
Notice of said hearings shall be advertised in accorda	nce with Chapters 170, 190 and 197, Florida Statut

tal assessment program for of as set furth in Exhibit B to the Distect Records Office lata Statutes, and the District thin Brevard County by two invaring eshablished mere-captor of notice. The District of place of this hearing to the acts such products where a Determines of a proving shared within the register of their community is statistically and the Statistical and the statisti

10. epealed

Vet 1. SEVERADUTH it any sector or part of a section or that resolution the declared invalid or up care interfaced and part of effect of any pather section or part of a section of this resolution that on thereby learlier efforts or engand unless is clearly and offect of any pather section or part of a section of this resolution that hort benetity learliered or engand unless is clearly and that such or besides of the section of this resolution is wholly on necessary dependent upon the section or part sections believe the invalid or upconstructional 12 EFFCTURE DATE. This Resolution sub-become effective upon its studyctors PASSED AND ADDPTED has 6m day of Apra, 2022

ATTEST

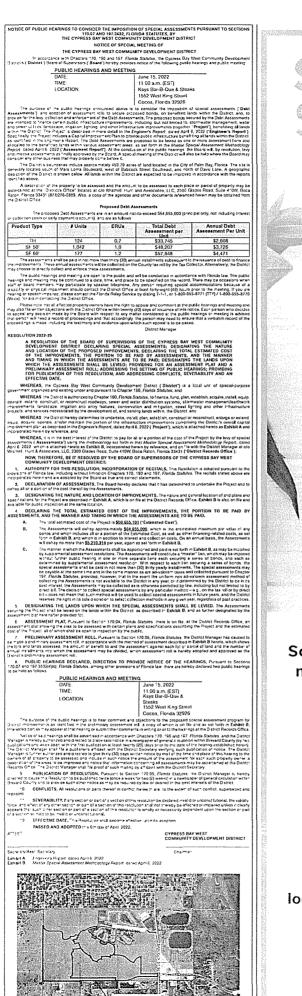
CYPRESS BAY WEST COMMUNITY DEVELOPMENT DISTRICT

Charman

Secretary/Asst. Secretary

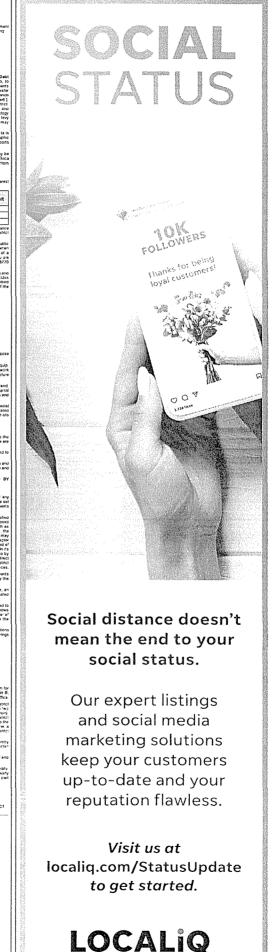
offer Emigrossi, onor-car y Exhibit 6: Engineer's Report, dated April 6, 2022 Exhibit 0: Master Specal Assessment Methodology Report, dated April 6, 2022





OFTADO : OCATIO

1-12.





#### STATE OF FLORIDA COUNTY OF PALM BEACH

#### AFFIDAVIT OF MAILING

)

)

**BEFORE ME**, the undersigned authority, this day personally appeared Jonah Reuther, who by me first being duly sworn and deposed says:

- 1. I am over eighteen (18) years of age and am competent to testify as to the matters contained herein. I have personal knowledge of the matters stated herein.
- 2. I, Jonah Reuther, am employed by Wrathell, Hunt and Associates, LLC, and, in the course of that employment, serve as Financial Analyst for the Cypress Bay West Community Development District.
- 3. Among other things, my duties include preparing and transmitting correspondence relating to the Cypress Bay West Community Development District.
- 4. I do hereby certify that on May 16, 2022 and in the regular course of business, I caused the letter, in the form attached hereto as Exhibit A, to be sent notifying affected landowners in the Cypress Bay West Community Development District of their rights under Chapters 170, 190 and 197, *Florida Statutes*, with respect to the District's anticipated imposition of assessments.
- 5. I have personal knowledge of having sent the letters to the addressees, and those records are kept in the course of the regular business activity for my office.

#### FURTHER AFFIANT SAYETH NOT.

J. Ruh

Jonah Reuther

**SWORN TO (OR AFFIRMED) AND SUBSCRIBED** before me by means of O physical presence or  $\Box$  online notarization, this 18<sup>th</sup> day of May, 2022, by Jonah Reuther, for Wrathell, Hunt and Associates, LLC, who is  $[\checkmark]$  personally known to me or [] has provided \_\_\_\_\_\_ as identification, and who did \_/ did not \_\_\_\_\_ take an oath.



**EXHIBIT A:** Mailed Notice

NOTARY PUBLIC

Print Name: <u>Michael Hous</u> Notary Public, State of Florida Commission No.: <u>CC 330092</u> My Commission Expires: <u>May 2, 2023</u>

### EXHIBIT A



Ŕ

### Cypress Bay West Community Development District OFFICE OF THE DISTRICT MANAGER 2300 Glades Road, Suite 410W, Boca Raton, Florida 33431 Phone: (561) 571-0010•Toll-free: (877) 276-0889•Fax: (561) 571-0013

#### Via First Class U.S. Mail and Email

May 16, 2022

WATERSTONE HOLDINGS LLC 2040 HIGHWAY A1A, STE 207 C/O SUNCOAST INDIAN HARBOUR BEACH, FL 32937

Parcel Number: 30-37-04-00-1, 30-37-04-00-5

#### RE: Cypress Bay West Community Development District ("District") Notice of Hearings on Debt Assessments

Dear Property Owner:

In accordance with Chapters 170, 190 and 197, *Florida Statutes*, the District's Board of Supervisors ("**Board**") hereby provides notice of the following public hearings, and public meeting:

#### PUBLIC HEARINGS AND MEETING

DATE:	June 15, 2022
TIME:	11:00 a.m. (EST)
LOCATION:	Kays Bar-B-Que & Steaks
	1552 West King Street
	Cocoa, Florida 32926

The purpose of the public hearings announced above is to consider the imposition of special assessments ("Debt Assessments"), and adoption of assessment rolls to secure proposed bonds, on benefited lands within the District, and, to provide for the levy, collection and enforcement of the Debt Assessments. The proposed bonds secured by the Debt Assessments are intended to finance certain public infrastructure improvements, including, but not limited to, roadway offsite improvements, stormwater management, water/sewer/reuse utilities, street lighting, undergrounding of electrical conduit, roadways, entry features/hardscaping and parks/amenities/landscaping, and other infrastructure improvements (together, "Project"), benefitting all lands within the District. The Project is described in more detail in the Engineer's Report, dated April 6, 2022 ("Engineer's Report"). Specifically, the Project includes a Capital Improvement Plan to provide public infrastructure benefitting all lands within the District, as identified in the Engineer's Report. The Debt Assessments are proposed to be levied as one or more assessment liens and allocated to the benefitted lands within various assessment areas, as set forth in the Master Special Assessment Methodology Report, dated April 6, 2022 ("Assessment Report"). Copies of the Engineer's Report and Assessment Report are attached hereto. As required by Chapters 170, 190 and 197, Florida Statutes, the Assessment Report, together with the Engineer's Report, describe in more detail the purpose of the Debt Assessments; the total amount to be levied against each parcel of land within the District; the units of measurement to be applied against each parcel to determine the Debt Assessments; the number of such units contained within each parcel; and the total revenue the District will collect by the Debt Assessments. At the conclusion of the public hearings, the Board will, by resolution, levy and

impose the Debt Assessments as finally approved by the Board. A special meeting of the District will also be held where the Board may consider any other business that may properly come before it.

The Debt Assessments constitute a lien against benefitted property located within the District just as do each year's property taxes. For the Debt Assessments, the District may elect to have the County Tax Collector collect the assessments, or alternatively may collect the assessments by sending out an annual bill. For delinquent assessments that were initially directly billed by the District, the District may initiate a foreclosure action or may place the delinquent assessments on the next year's county tax bill. IT IS IMPORTANT TO PAY YOUR ASSESSMENT BECAUSE FAILURE TO PAY WILL CAUSE A TAX CERTIFICATE TO BE ISSUED AGAINST THE PROPERTY WHICH MAY RESULT IN LOSS OF TITLE, OR FOR DIRECT BILLED ASSESSMENTS, MAY RESULT IN A FORECLOSURE ACTION, WHICH ALSO MAY RESULT IN A LOSS OF TITLE. The District's decision to collect assessments on the tax roll or by direct billing does not preclude the District from later electing to collect those or other assessments in a different manner at a future time.

The District's boundaries include approximately 453.79 acres of land located in the City of Palm Bay, Florida. The site is generally located south of Mara Loma Boulevard, west of Babcock Street Southeast, and north of Davis Lane. All lands within the District are expected to be improved in accordance with the reports identified above. A geographic description of the property to be assessed and the amount to be assessed to each piece or parcel of property may be ascertained at the "**District's Office**" located at c/o Wrathell, Hunt and Associates, LLC, 2300 Glades Road, Suite 410W, Boca Raton, Florida 33431 (877)276-0889. Also, a copy of the agendas and other documents referenced herein may be obtained from the District Office.

The public hearings and meeting are open to the public and will be conducted in accordance with Florida law. The public hearings and meeting may be continued to a date, time, and place to be specified on the record. There may be occasions when staff or board members may participate by speaker telephone. Any person requiring special accommodations because of a disability or physical impairment should contact the District Office at least forty-eight (48) hours prior to the meeting. If you are hearing or speech impaired, please contact the Florida Relay Service by dialing 7-1-1, or 1-800-955-8771 (TTY) / 1-800-955-8770 (Voice), for aid in contacting the District Office.

Please note that all affected property owners have the right to appear and comment at the public hearings and meeting and may also file written objections with the District Office within twenty (20) days of issuance of this notice. Each person who decides to appeal any decision made by the Board with respect to any matter considered at the public hearings or meeting is advised that person will need a record of proceedings and that accordingly, the person may need to ensure that a verbatim record of the proceedings is made, including the testimony and evidence upon which such appeal is to be based.

If you have any questions, please do not hesitate to contact the District Office.

Sincerely,

Cindy Cerbone

Cindy Cerbone District Manager

ATTACHMENTS: Engineer's Report and Assessment Report (with Legal Descriptions of Lands)

### Cypress Bay West Community Development District OFFICE OF THE DISTRICT MANAGER 2300 Glades Road, Suite 410W, Boca Raton, Florida 33431 Phone: (561) 571-0010•Toll-free: (877) 276-0889•Fax: (561) 571-0013

#### Via First Class U.S. Mail and Email

May 16, 2022

WATERSTONE FARMS LLC 2040 HIGHWAY A1A, STE 207 C/O SUNCOAST INDIAN HARBOUR BEACH, FL 32937

Parcel Number: 30-37-04-00-500, 30-37-05-HF-750, 30-37-05-HF-1

#### RE: Cypress Bay West Community Development District ("District") Notice of Hearings on Debt Assessments

Dear Property Owner:

In accordance with Chapters 170, 190 and 197, *Florida Statutes*, the District's Board of Supervisors ("**Board**") hereby provides notice of the following public hearings, and public meeting:

#### PUBLIC HEARINGS AND MEETING

DATE:	June 15, 2022
TIME:	11:00 a.m. (EST)
LOCATION:	Kays Bar-B-Que & Steaks
	1552 West King Street
	Cocoa, Florida 32926

The purpose of the public hearings announced above is to consider the imposition of special assessments ("Debt Assessments"), and adoption of assessment rolls to secure proposed bonds, on benefited lands within the District, and, to provide for the levy, collection and enforcement of the Debt Assessments. The proposed bonds secured by the Debt Assessments are intended to finance certain public infrastructure improvements, including, but not limited to, roadway offsite improvements, stormwater management, water/sewer/reuse utilities, street lighting, undergrounding of electrical conduit, roadways, entry features/hardscaping and parks/amenities/landscaping, and other infrastructure improvements (together, "Project"), benefitting all lands within the District. The Project is described in more detail in the Engineer's Report, dated April 6, 2022 ("Engineer's Report"). Specifically, the Project includes a Capital Improvement Plan to provide public infrastructure benefitting all lands within the District, as identified in the Engineer's Report. The Debt Assessments are proposed to be levied as one or more assessment liens and allocated to the benefitted lands within various assessment areas, as set forth in the Master Special Assessment Methodology Report, dated April 6, 2022 ("Assessment Report"). Copies of the Engineer's Report and Assessment Report are attached hereto. As required by Chapters 170, 190 and 197, Florida Statutes, the Assessment Report, together with the Engineer's Report, describe in more detail the purpose of the Debt Assessments; the total amount to be levied against each parcel of land within the District; the units of measurement to be applied against each parcel to determine the Debt Assessments; the number of such units contained within each parcel; and the total revenue the District will collect by the Debt Assessments. At the conclusion of the public hearings, the Board will, by resolution, levy and

impose the Debt Assessments as finally approved by the Board. A special meeting of the District will also be held where the Board may consider any other business that may properly come before it.

The Debt Assessments constitute a lien against benefitted property located within the District just as do each year's property taxes. For the Debt Assessments, the District may elect to have the County Tax Collector collect the assessments, or alternatively may collect the assessments by sending out an annual bill. For delinquent assessments that were initially directly billed by the District, the District may initiate a foreclosure action or may place the delinquent assessments on the next year's county tax bill. IT IS IMPORTANT TO PAY YOUR ASSESSMENT BECAUSE FAILURE TO PAY WILL CAUSE A TAX CERTIFICATE TO BE ISSUED AGAINST THE PROPERTY WHICH MAY RESULT IN LOSS OF TITLE, OR FOR DIRECT BILLED ASSESSMENTS, MAY RESULT IN A FORECLOSURE ACTION, WHICH ALSO MAY RESULT IN A LOSS OF TITLE. The District's decision to collect assessments on the tax roll or by direct billing does not preclude the District from later electing to collect those or other assessments in a different manner at a future time.

The District's boundaries include approximately 453.79 acres of land located in the City of Palm Bay, Florida. The site is generally located south of Mara Loma Boulevard, west of Babcock Street Southeast, and north of Davis Lane. All lands within the District are expected to be improved in accordance with the reports identified above. A geographic description of the property to be assessed and the amount to be assessed to each piece or parcel of property may be ascertained at the "**District's Office**" located at c/o Wrathell, Hunt and Associates, LLC, 2300 Glades Road, Suite 410W, Boca Raton, Florida 33431 (877)276-0889. Also, a copy of the agendas and other documents referenced herein may be obtained from the District Office.

The public hearings and meeting are open to the public and will be conducted in accordance with Florida law. The public hearings and meeting may be continued to a date, time, and place to be specified on the record. There may be occasions when staff or board members may participate by speaker telephone. Any person requiring special accommodations because of a disability or physical impairment should contact the District Office at least forty-eight (48) hours prior to the meeting. If you are hearing or speech impaired, please contact the Florida Relay Service by dialing 7-1-1, or 1-800-955-8771 (TTY) / 1-800-955-8770 (Voice), for aid in contacting the District Office.

Please note that all affected property owners have the right to appear and comment at the public hearings and meeting and may also file written objections with the District Office within twenty (20) days of issuance of this notice. Each person who decides to appeal any decision made by the Board with respect to any matter considered at the public hearings or meeting is advised that person will need a record of proceedings and that accordingly, the person may need to ensure that a verbatim record of the proceedings is made, including the testimony and evidence upon which such appeal is to be based.

If you have any questions, please do not hesitate to contact the District Office.

Sincerely,

Cindy Cerbone

Cindy Cerbone District Manager

ATTACHMENTS: Engineer's Report and Assessment Report (with Legal Descriptions of Lands)

### Cypress Bay West Community Development District OFFICE OF THE DISTRICT MANAGER 2300 Glades Road, Suite 410W, Boca Raton, Florida 33431 Phone: (561) 571-0010•Toll-free: (877) 276-0889•Fax: (561) 571-0013

#### Via First Class U.S. Mail and Email

May 16, 2022

FORESTAR (USA) REAL ESTATE GROUP INC 10700 PECAN PARK BLVD, STE 150 AUSTIN, TX 78750

Parcel Number: 30-37-04-00-502

#### RE: Cypress Bay West Community Development District ("District") Notice of Hearings on Debt Assessments

Dear Property Owner:

In accordance with Chapters 170, 190 and 197, *Florida Statutes*, the District's Board of Supervisors ("**Board**") hereby provides notice of the following public hearings, and public meeting:

#### PUBLIC HEARINGS AND MEETING

DATE:	June 15, 2022
TIME:	11:00 a.m. (EST)
LOCATION:	Kays Bar-B-Que & Steaks
	1552 West King Street
	Cocoa, Florida 32926

The purpose of the public hearings announced above is to consider the imposition of special assessments ("Debt Assessments"), and adoption of assessment rolls to secure proposed bonds, on benefited lands within the District, and, to provide for the levy, collection and enforcement of the Debt Assessments. The proposed bonds secured by the Debt Assessments are intended to finance certain public infrastructure improvements, including, but not limited to, roadway offsite improvements, stormwater management, water/sewer/reuse utilities, street lighting, undergrounding of electrical conduit, roadways, entry features/hardscaping and parks/amenities/landscaping, and other infrastructure improvements (together, "Project"), benefitting all lands within the District. The Project is described in more detail in the Engineer's Report, dated April 6, 2022 ("Engineer's Report"). Specifically, the Project includes a Capital Improvement Plan to provide public infrastructure benefitting all lands within the District, as identified in the Engineer's Report. The Debt Assessments are proposed to be levied as one or more assessment liens and allocated to the benefitted lands within various assessment areas, as set forth in the Master Special Assessment Methodology Report, dated April 6, 2022 ("Assessment Report"). Copies of the Engineer's Report and Assessment Report are attached hereto. As required by Chapters 170, 190 and 197, Florida Statutes, the Assessment Report, together with the Engineer's Report, describe in more detail the purpose of the Debt Assessments; the total amount to be levied against each parcel of land within the District; the units of measurement to be applied against each parcel to determine the Debt Assessments; the number of such units contained within each parcel; and the total revenue the District will collect by the Debt Assessments. At the conclusion of the public hearings, the Board will, by resolution, levy and impose the Debt Assessments as finally approved by the Board. A special meeting of the District will also be held where the Board may consider any other business that may properly come before it.

The Debt Assessments constitute a lien against benefitted property located within the District just as do each year's property taxes. For the Debt Assessments, the District may elect to have the County Tax Collector collect the assessments, or alternatively may collect the assessments by sending out an annual bill. For delinquent assessments that were initially directly billed by the District, the District may initiate a foreclosure action or may place the delinquent assessments on the next year's county tax bill. IT IS IMPORTANT TO PAY YOUR ASSESSMENT BECAUSE FAILURE TO PAY WILL CAUSE A TAX CERTIFICATE TO BE ISSUED AGAINST THE PROPERTY WHICH MAY RESULT IN LOSS OF TITLE, OR FOR DIRECT BILLED ASSESSMENTS, MAY RESULT IN A FORECLOSURE ACTION, WHICH ALSO MAY RESULT IN A LOSS OF TITLE. The District's decision to collect assessments on the tax roll or by direct billing does not preclude the District from later electing to collect those or other assessments in a different manner at a future time.

The District's boundaries include approximately 453.79 acres of land located in the City of Palm Bay, Florida. The site is generally located south of Mara Loma Boulevard, west of Babcock Street Southeast, and north of Davis Lane. All lands within the District are expected to be improved in accordance with the reports identified above. A geographic description of the property to be assessed and the amount to be assessed to each piece or parcel of property may be ascertained at the "**District's Office**" located at c/o Wrathell, Hunt and Associates, LLC, 2300 Glades Road, Suite 410W, Boca Raton, Florida 33431 (877)276-0889. Also, a copy of the agendas and other documents referenced herein may be obtained from the District Office.

The public hearings and meeting are open to the public and will be conducted in accordance with Florida law. The public hearings and meeting may be continued to a date, time, and place to be specified on the record. There may be occasions when staff or board members may participate by speaker telephone. Any person requiring special accommodations because of a disability or physical impairment should contact the District Office at least forty-eight (48) hours prior to the meeting. If you are hearing or speech impaired, please contact the Florida Relay Service by dialing 7-1-1, or 1-800-955-8771 (TTY) / 1-800-955-8770 (Voice), for aid in contacting the District Office.

Please note that all affected property owners have the right to appear and comment at the public hearings and meeting and may also file written objections with the District Office within twenty (20) days of issuance of this notice. Each person who decides to appeal any decision made by the Board with respect to any matter considered at the public hearings or meeting is advised that person will need a record of proceedings and that accordingly, the person may need to ensure that a verbatim record of the proceedings is made, including the testimony and evidence upon which such appeal is to be based.

If you have any questions, please do not hesitate to contact the District Office.

Sincerely,

Cindy Cerbone

Cindy Cerbone District Manager

ATTACHMENTS: Engineer's Report and Assessment Report (with Legal Descriptions of Lands)



4/6/2022 10:22 AM

# Cypress Bay West Community Development District

Engineer's Report

APRIL 6, 2022



SUBMITTED BY Dewberry Engineers Inc. 800 North Magnolia Avenue Suite 1000 Orlando, Florida 32803 407-843-5120

### Table of Contents

INTRODUCTION	2
PURPOSE AND SCOPE	3
THE DEVELOPMENT	3
CAPITAL IMPROVEMENTS	3
CAPITAL IMPROVEMENT PLAN COMPONENTS	3
Stormwater Management Facilities	4
Public Roadways	4
Water and Wastewater Facilities	4
Off-Site Improvements	5
Amenities and Parks	5
Electric Utilities and Lighting	5
Entry Feature	5
Miscellaneous	5
Permitting	5
RECOMMENDATION	6
REPORT MODIFICATION	6
SUMMARY AND CONCLUSION	6
ENGINEER'S CERTIFICATION	6

### List of Exhibits

Aerial Location Map	Exhibit 1
Legal Description	Exhibit 2
District Boundary Map	Exhibit 3
Land Use Map	Exhibit 4
Future Land Use Map	Exhibit 5
Drainage Floodplain and Utilities Map	Exhibit 6
Summary of Opinion of Probable Cost	Exhibit 7A
Summary of District Facilities	Exhibit 7B
Overall Site Plan	Exhibit 8

#### INTRODUCTION

Cypress Bay West Community Development District (the "District" or "CDD") is located entirely within the City of Palm Bay, Florida (the "City"), Brevard County, Florida. It is located south of Mara Loma Boulevard, west of Babcock Street Southeast, and north of Davis Lane. The District currently contains approximately 453.79 acres and is expected to consist of 1,343 residential lots of various sizes for single family with recreation/amenity areas, parks, and associated infrastructure for the development.

The CDD was established under the City Ordinance 2022-14, which was approved by the City Commission on March 3, 2022. The District will own and operate the public roadways and stormwater management facilities, as well as the landscape, irrigation, signage, and recreational facilities within the development.

The Master Developer ("Developer") is Forestar (USA) Real Estate Group, Inc. The development is approved as a Planned Development (PD) for Residential Units to be constructed in three phases. A land use summary is presented in Table 1.

Public improvements and facilities financed, acquired, and/or constructed by the District will be designed and constructed to conform to regulatory criteria from the City, County, St. Johns River Water Management District ("SJRWMD"), and other applicable agencies with regulatory jurisdiction over the development. An overall estimate of the probable cost of the public improvements is provided in Exhibit 7 of this report.

The Capital Improvement Plan ("CIP") or this Engineer's Report reflects the present intentions of the District and the landowners. It should be noted that the location of the proposed facilities and improvements may be adjusted during the final design, permitting, and implementation phases. It should also be noted that these modifications are not expected to diminish the benefits to the property within the District. The District reserves the right to make reasonable adjustments to the development plan to meet applicable regulatory requirements of agencies with jurisdiction over the development while maintaining a comparable level of benefits to the lands served by the improvements. Changes and modifications are expected as changes in regulatory criteria are implemented.

LAND USE	AREA (acres)
Master Stormwater System	79.99
Residential Land (Single-Family Lots)	190.66
<b>Roadways Infrastructure &amp; Public Facilities</b>	81.58
<b>Open Space/Conservation Areas/Parks</b>	101.56
TOTAL	453.79

Table 1 Land Use

Table 2 Lot Types

LOT TYPE		UNITS
Townhomes		124
60-ft SFR Lots		177
50-ft SFR Lots		982
50-ft Age Restricted Lots (55+)		60
	TOTAL	1,343

Implementation of any proposed facilities or improvements outlined in this report requires written approval from the District's Board of Supervisors. Estimated costs outlined in this report are based on the best available information, which includes, but is not limited to, previous experience with similar projects. Actual costs could be different than estimates because final engineering and specific field conditions may affect construction costs.

### Dewberry

Cypress Bay West CDD, Engineer's Report

All roadway improvements including sidewalks in the right-of-way and storm drainage collection systems (from the curb inlets to their connection to the stormwater ponds) within the development will be maintained by the County. Water distribution and wastewater collection systems (gravity lines, force mains, and lift stations) will be dedicated to the City for ownership and maintenance upon completion.

#### PURPOSE AND SCOPE

The purpose of this report is to provide engineering support for the funding of the proposed improvements within the District. This report will identify the proposed public infrastructure to be constructed or acquired by the District along with an Opinion of Probable Construction Costs. The District will finance, construct, acquire, operate, and maintain all or specific portions of the proposed public infrastructure.

The predominant portion of this report provides descriptions of the proposed public infrastructure improvements, determination of estimated probable construction costs, and the corresponding benefits associated with the implementation of the described improvements. Detailed site construction plans and specifications have not yet been completed and permitted for the improvements described herein. The engineer has considered and in specific instances has relied upon, the information and documentation prepared or supplied by others to prepare this Engineer's Report.

#### THE DEVELOPMENT

The development will consist of a total of 1,343 residential units and associated infrastructure. The development is a planned residential community consisting 453.79 acres located south of Mara Loma Boulevard, west of Babcock Street Southeast, and north of Davis Lane. It is located entirely within the City. The land uses and zoning for the development are LDR (low density residential). The development will be constructed in three (3) phases.

#### **CAPITAL IMPROVEMENTS**

The CIP consists of public infrastructure in the development. The primary portions of the CIP will provide for stormwater pond construction, roadways built to an urban roadway typical section, water, and sewer infrastructure including a lift station, and off-site improvements (including turn lanes and extension of water and sewer mains to serve the development).

There will also be stormwater structures and conveyance culverts within the CIP, which will outfall into the various on-site stormwater ponds. These structures and pond areas comprise the overall stormwater facilities of the CIP. Installation of the water distribution and wastewater collection system will also occurat this time as well as the lift station serving the project. Below-ground installation of telecommunications and cable television will occur but will not be funded by the District. Installation of streetlights and the incremental cost of undergrounding of power within the public rights-of-way or easements will be funded by the District.

The recreational areas will have connectivity via sidewalks to the other portions of the District. The recreational areas will be accessed by the public roadways and sidewalks.

#### **CAPITAL IMPROVEMENT PLAN COMPONENTS**

The CIP for the District includes the following:

#### **Stormwater Management Facilities**

Stormwater management facilities consisting of storm conveyance systems and retention/detention ponds are contained within the District boundaries. Stormwater will be discharged via roadway curb and gutter and storm inlets. Storm culverts convey the runoff into the proposed retention ponds for water quality treatment and attenuation. The proposed stormwater systems will utilize dry retention and/or wet retention for biological pollutant assimilation to achieve water quality treatment. The design criteria for the District's stormwater treatment systems are regulated by the County and SJRWMD.



Cypress Bay West CDD, Engineer's Report

Federal Emergency Management Agency ("FEMA") Flood Insurance Rate Map Panel No. 12009C0670G, dated 3/17/2014, demonstrates that the property is located within Flood Zones X and A. Based on this information and the site topography, it appears that 100-year compensation will be done in areas where we will impact existing depressions throughout the development and the 100-yearflood volumes will be compensated as required by the County and FEMA.

During the construction of stormwater management facilities, utilities, and roadway improvements the contractor will be required to adhere to a Stormwater Pollution Prevention Plan (SWPPP) as required by the Florida Department of Environmental Protection (FDEP) as delegated by the Environmental Protection Agency. The SWPPP will be prepared to depict the proposed recommended locations of required erosion control measures and staked turbidity barriers specifically along the downgradient side of any proposed construction activity. The site contractor will be required to provide the necessary reporting as required by the National Pollutant Discharge Elimination System General Permitwith erosion control, its maintenance, and any rainfall events that occur during construction activity.

#### **Public Roadways**

The proposed public roadway sections include a 24-foot roadway consisting of asphalt and with Miami curbs or Type F curb and gutter on both sides along with a 50-foot right-of-way. The public roadway will include periodic roundabouts with limited areas of 90-foot and 200-foot right-of-way. The proposed roadway section will consist of stabilized subgrade, a lime rock, crushed concrete, or cement-treated base, and asphalt type roadway wearing surface. The proposed curb is to be 2-feet wide and placed along the edge of the proposed roadway section for purposes of protecting the integrity of the pavement and to provide stormwater runoff conveyance to the proposed stormwater inlets.

The proposed roadways will also require signing and pavement markings within the public rights-of- way, as well as street signs depicting street name identifications and addressing, which will be utilized by the residents and public. As stated above, the District's funding of roadway construction will occur for all public roadways.

#### Water and Wastewater Facilities

A potable drinking water distribution system inclusive of a water main, gate valves, fire hydrants, and appurtenances will be installed. The water service provider will be the City. The water system will be designed to provide equal distribution and redundancy. The system will be installed within the proposed public rights-of-way and will provide potable drinking water (domestic) and fire protection services to serve the entire District.

A domestic wastewater collection system inclusive of gravity sanitary sewer mains and sewer laterals will be installed. The gravity sanitary sewer mains will be a minimum of eight (8)-inch diameter PVC pipe systems. The gravity sanitary sewer lines will be placed inside of the proposed public rights-of- way, under the proposed paved roadways. Sewer laterals will branch off from these sewer lines to serve the development. Lift stations are anticipated for this CIP. Flow from the lift station shall be connected to a proposed force main that will pump to an existing force main that will connect to the City's wastewater treatment facility.

The City's public utilities will provide the reclaimed water to be used for all irrigation within the CDD. The reclaimed water will be funded by the District and **installed** onsite within the roadways to provide for irrigation within the public right-of-way or any areas needing irrigation. Any water, sewer, or reclaimwater pipes or facilities placed on private property will not be publicly funded.

#### **Off-Site Improvements**

The District will provide funding for the anticipated turn lanes at the development entrances. The site construction activities associated with the CIP are anticipated to be completed in five years. Upon completion, the required inspections of the improvements will be completed and final certifications of completions will be obtained from SJRWMD, FDEP (water distribution and wastewater collection systems), and the City.

### 😻 Dewberry

#### **Amenities and Parks**

The District will provide funding for amenity centers that are open to the residents and the public to include the following: parking areas, restroom facilities, pool, all-purpose playfields, and walking trailsto provide connectivity to the various amenity centers within the CDD. In addition, there will be passive parks throughout the development, which will include benches and walking trails. Alternatively, the Developer may fund the amenities and transfer them to a homeowner's association for ownership and operation.

#### **Electric Utilities and Lighting**

The electric distribution systems throughout the District is currently planned to be underground; the District presently intends to fund the incremental cost of undergrounding of system.

#### Landscaping/Hardscape/Irrigation

Landscaping, irrigation, entry features, and walls where required as a buffer at the entrances and alongthe outside boundary of the development, will be provided by the District. Landscaping for the roadways will consist of sod, perennial flowers, shrubs, ground cover, and trees for the internal roadways within the CDD. Perimeter fencing will be provided at the site entrances and perimeters where required as a buffer. These items will be funded, owned, and maintained by the CDD.

#### **Miscellaneous**

The stormwater improvements, landscaping and irrigation, recreational improvements, street lighting, and certain permits and professional fees as described in this report are being financed by the District benefit all the developable real property within the District. The construction and maintenance of the proposed public improvements will benefit the development for the intended use as a single-family/residential planned development.

#### Permitting

Construction permits for all phases are required and include the SJRWMD ERP, FDEP, City of Palm Bay, and county construction plan approval. The following is a summary of required permits obtained or pending approval for the construction of the public infrastructure improvements for the District:

Permits/Approvals	Approval/Expected Date
Zoning Approval	Residential Planned Unit Development (RPUD)
Preliminary Plat	To be obtained
SJRWMD ERP	To be obtained
Construction Permits	To be obtained
City of Palm Bay - Water/Sewer	To be obtained
FDEP Sanitary Sewer General Permit	To be obtained
FDEP Water Distribution General Permit	To be obtained
FDEP NOI	To be obtained

Table 3 Permits/Approvals

#### RECOMMENDATION

As previously explained within this report, the public infrastructure, as described, is necessary for the development and functional operation as required by the County. The site planning, engineering design, and construction plans for the infrastructure are in accordance with the applicable requirements of the County and SJRWMD. It should be noted that the infrastructure will provide its intended use and function so long as the construction and installation are in substantial conformance with the designconstruction plans and regulatory permits.

Items utilized in the Opinion of Probable Costs for this report are based upon the proposed plan infrastructure as shown on construction drawings incorporating specifications in the most current SJRWMD, FDEP, County, and City regulations.



Cypress Bay West CDD, Engineer's Report

#### **REPORT MODIFICATION**

During the development and implementation of the designed public infrastructure improvements, it maybe necessary to make modifications and/or deviations to the plans. However, if such deviations and/orrevisions do not change the overall primary objective of the plan for such improvements, then the costdifferences would not materially affect the proposed construction cost estimates.

#### SUMMARY AND CONCLUSION

The improvements as outlined are necessary for the functional development of the entire project. The project is being designed in accordance with current government regulatory requirements. The projectwill serve its intended function provided the construction is in substantial compliance with the design. Items of construction for the project are based upon current development plans.

#### **ENGINEER'S CERTIFICATION**

It is our professional opinion that the public infrastructure costs for the CIP provided in this report are reasonable to complete the construction of the public infrastructure improvements. Furthermore, the public infrastructure improvements will benefit and add value to lands within the District and the value at least the same as the costs for said improvements.

The Opinion of Probable Costs for the public infrastructure improvements is only an estimate and is not a guaranteed maximum price. The estimated costs are based upon current unit prices and on ourexperience with ongoing and similar projects and basis in the county and city. However, labor market, future costs of equipment; materials, changes to the regulatory permitting agencies' activities, and the actual construction processes employed by the chosen site contractor are beyond the engineer's

control. Due to this inherent opportunity for changes (upward or downward) in the construction costs, the total, final construction cost may be more or less than this estimate.

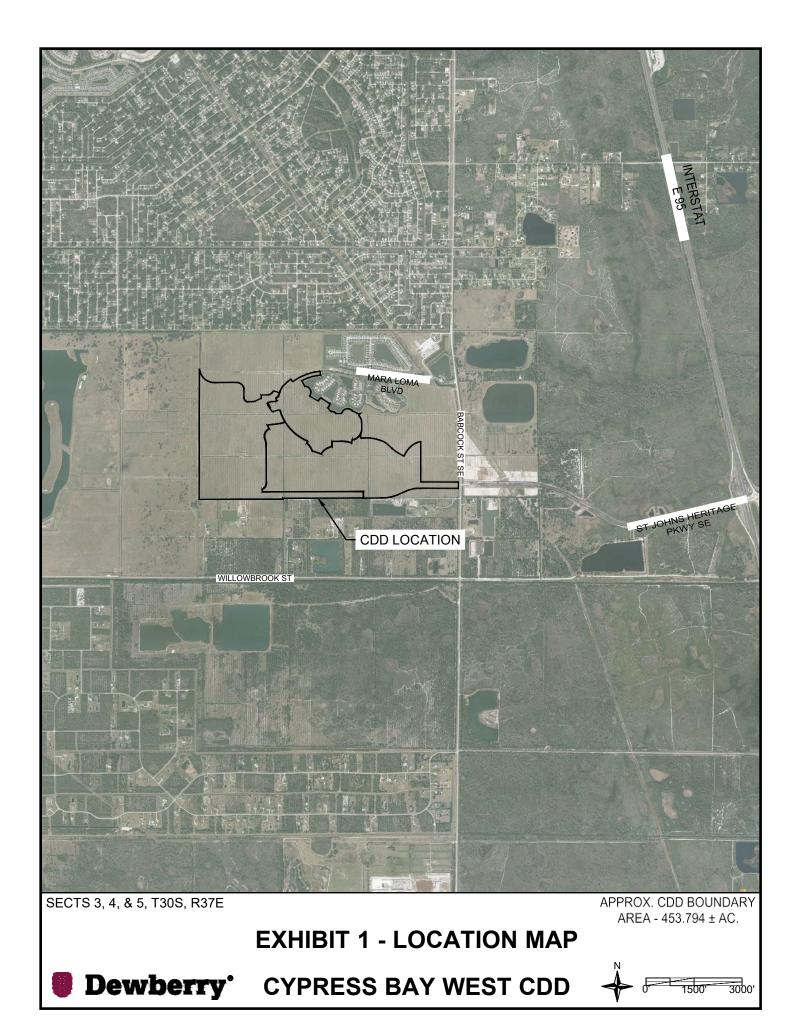
Based upon the presumption that the CIP construction continues in a timely manner, it is our opinion that the costs of the CIP proposed represent a system of improvements benefitting all developable property located within the District, are fair and reasonable, and that the District-funded improvements are assessable improvements within the meaning of Chapter 190, F.S. We have no reason to believe that the CIP improvements cannot be constructed at the cost described in this report. We expect the

Based upon the presumption that the CIP construction continues in a timely manner, it is our opinion that the costs of the CIP proposed represent a system of improvements benefitting all developable property located within the District, are fair and reasonable, and that the District-funded improvements are assessable improvements within the meaning of Chapter 190, F.S. We have no reason to believe that the CIP improvements cannot be constructed at the cost described in this report. We expect the improvements to be constructed or acquired by the District with bond proceeds, as indicated within this report. We believe that the District will be well served by the improvements discussed in this report and the CIP is feasible to construct.

I hereby certify that the foregoing is a true and correct copy of the engineer's report for Cypress Bay Community Development District.

Reinardo Malavé, P.E. Florida License No. 31588





DATE: November 29, 2021

#### LEGAL DESCRIPTION: CYPRESS BAY WEST PHASE 1

A PARCEL OF LAND BEING A PORTION OF SECTION 4, TOWNSHIP 30 SOUTH, RANGE 37 EAST, BREVARD COUNTY, FLORIDA, AND A PORTION OF LOT 32 AND LOT 33 OF SAN-SEBASTIAN FARMS, SECTION 5, TOWNSHIP 30 SOUTH, RANGE 37 EAST, ACCORDING TO THE PLAT THEREOF, AS RECORDED IN PLAT BOOK 6, PAGE 77, OF THE PUBLIC RECORDS OF BREVARD COUNTY, FLORIDA, BEING MORE PARTICULARLY DESCRIBED AS FOLLOWS:

BEGINNING AT THE NORTHWEST CORNER OF TRACT "OSS" WATERSTONE PLAT ONE P.U.D., ACCORDING TO THE PLAT THEREOF, AS RECORDED IN PLAT BOOK 55, PAGES 37 THROUGH 57, OF THE PUBLIC RECORDS OF BREVARD COUNTY, FLORIDA; THENCE RUN S 05° 37' 16" E FOR A DISTANCE OF 120.00 FEET TO A POINT OF INTERSECTION WITH A NON-TANGENT CURVE, CONCAVE SOUTHEAST, HAVING A RADIUS OF 1620.00 FEET, AND WHOSE CHORD BEARS S 73° 32' 14" W FOR A DISTANCE OF 609.42 FEET, ALSO BEING THE NORTH LINE OF TRACT "OS8" OF SAID WATERSTONE PLAT ONE P.U.D.; THENCE RUN SOUTHWESTERLY ALONG THE ARC OF AFORESAID CURVE AND NORTH LINE, THROUGH A CENTRAL ANGLE OF 21° 40' 59", FOR A DISTANCE OF 613.07 FEET TO A POINT OF INTERSECTION WITH A NON-TANGENT LINE; THENCE RUN S 27° 18' 15" E ALONG THE WEST LINE OF AFOREMENTIONED TRACT "OS8" AND THE SOUTHERLY LINE OF TRACT "S.M.T. - 3A" OF WATERSTONE PLAT ONE REPLAT NO. 2, ACCORDING TO THE PLAT THEREOF, AS RECORDED IN PLAT BOOK 55, PAGES 86 THROUGH 95, OF THE PUBLIC RECORDS OF BREVARD COUNTY, FLORIDA, FOR A DISTANCE OF 194.24 FEET TO A POINT OF INTERSECTION WITH A NON-TANGENT CURVE, CONCAVE SOUTHWEST, HAVING A RADIUS OF 187.00 FEET, AND WHOSE CHORD BEARS S 33° 11' 40" E FOR A DISTANCE OF 321.47 FEET; THENCE RUN THE FOLLOWING (4) CURVES, COURSES AND DISTANCES ALONG THE SOUTHERLY LINE OF SAID TRACT "S.M.T. - 3A": THENCE SOUTHEASTERLY ALONG THE ARC OF SAID CURVE, THROUGH A CENTRAL ANGLE OF 118° 31' 49", FOR A DISTANCE OF 386.86 FEET TO A POINT OF REVERSE CURVATURE OF A CURVE, CONCAVE EAST, HAVING A RADIUS OF 100.00 FEET, AND WHOSE CHORD BEARS S 12° 24' 48" W FOR A DISTANCE OF 47.22 FEET; THENCE RUN SOUTHEASTERLY ALONG THE ARC OF SAID CURVE, THROUGH A CENTRAL ANGLE OF 27° 18' 52", FOR A DISTANCE OF 47.67 FEET TO A POINT OF INTERSECTION WITH A NON-TANGENT LINE; THENCE RUN S 60° 15' 06" E FOR A DISTANCE OF 300.74 FEET TO A POINT OF INTERSECTION WITH A NON-TANGENT CURVE. CONCAVE SOUTHEAST. HAVING A RADIUS OF 187.00 FEET. AND WHOSE CHORD BEARS N 42° 30' 07" E FOR A DISTANCE OF 146.19 FEET; THENCE RUN NORTHEASTERLY ALONG THE ARC OF SAID CURVE, THROUGH A CENTRAL ANGLE OF 46° 01' 04", FOR A DISTANCE OF 150.19 FEET TO THE SOUTH LINE OF TRACT "OS21" OF AFOREMENTIONED WATERSTONE PLAT ONE REPLAT NO. 2, ALSO BEING A POINT OF INTERSECTION WITH A NON-TANGENT LINE; THENCE RUN THE FOLLOWING (5) CURVES, COURSES AND DISTANCES ALONG THE SOUTHERLY LINE OF SAID TRACT "OS21"; RUN S 27° 22' 41" E FOR A DISTANCE OF 15.61 FEET TO A POINT OF CURVATURE OF A CURVE, CONCAVE NORTHEAST, HAVING A RADIUS OF 50.00 FEET, AND WHOSE CHORD BEARS S 42° 12' 41" E FOR A DISTANCE OF 25.60 FEET; THENCE RUN SOUTHEASTERLY ALONG THE ARC OF SAID CURVE, THROUGH A CENTRAL ANGLE OF 29° 40' 00", FOR A DISTANCE OF 25.89 FEET; THENCE RUN S 57° 02' 41" E FOR A DISTANCE OF 239.97 FEET TO A POINT OF CURVATURE OF A CURVE, CONCAVE NORTH, HAVING A RADIUS OF 50.00 FEET, AND WHOSE CHORD BEARS S 75° 28' 31" E FOR A DISTANCE OF 31.62 FEET; THENCE RUN SOUTHEASTERLY ALONG THE ARC OF SAID CURVE, THROUGH A CENTRAL ANGLE OF 36° 51' 40", FOR A DISTANCE OF 32.17 FEET TO A POINT OF INTERSECTION WITH A NON-TANGENT LINE; THENCE RUN N 86° 05' 39" E FOR A DISTANCE OF 8.19 FEET TO THE SOUTHERLY LINE OF AFOREMENTIONED TRACT "S.M.T. - 3A", ALSO BEING A POINT OF INTERSECTION WITH A NON-TANGENT CURVE, CONCAVE NORTHWEST, HAVING A RADIUS OF 187.00 FEET, AND WHOSE CHORD BEARS S 25° 18' 51" W FOR A DISTANCE OF 158.91 FEET; THENCE RUN THE FOLLOWING (9) CURVES, COURSES AND DISTANCES ALONG THE SOUTHERLY LINES OF SAID TRACT S.M.T. - 3A"; RUN SOUTHEASTERLY ALONG THE ARC OF SAID CURVE, THROUGH A CENTRAL ANGLE OF 50° 17' 10", FOR A DISTANCE OF 164.12 FEET TO A POINT OF INTERSECTION WITH A NON-TANGENT LINE; THENCE RUN S 39° 32' 33" E FOR A DISTANCE OF 149.35 FEET TO A POINT OF INTERSECTION WITH A NON-TANGENT CURVE, CONCAVE SOUTHWEST, HAVING A RADIUS OF 187.00 FEET, AND WHOSE CHORD BEARS S 69° 10' 51" E FOR A DISTANCE OF 181.64 FEET; THENCE RUN SOUTHEASTERLY ALONG THE ARC OF SAID CURVE, THROUGH A CENTRAL ANGLE OF 58° 06' 50", FOR A DISTANCE OF 189.67 TO A POINT OF INTERSECTION WITH A NON-TANGENT LINE; THENCE RUN N 89° 53' 48" E FOR A DISTANCE OF 170.61 FEET TO A POINT OF INTERSECTION WITH A NON-TANGENT CURVE, CONCAVE SOUTHEAST, HAVING A RADIUS OF 187.00 FEET, AND WHOSE CHORD BEARS N 72° 37' 12" E FOR A DISTANCE OF 330.66 FEET; THENCE RUN NORTHEASTERLY ALONG THE ARC OF SAID CURVE, THROUGH A CENTRAL ANGLE OF 124° 17' 20", FOR A DISTANCE OF 405.65 FEET TO A POINT OF REVERSE CURVATURE OF A CURVE, CONCAVE NORTHEAST, HAVING A RADIUS OF 100.00 FEET, AND WHOSE CHORD BEARS S 57° 05' 56" E FOR A DISTANCE OF 41.12 FEET; THENCE RUN SOUTHEASTERLY ALONG THE ARC OF SAID CURVE, THROUGH A CENTRAL ANGLE OF 23° 43' 35", FOR A DISTANCE OF 41.41 FEET TO A POINT OF REVERSE CURVATURE OF A CURVE, CONCAVE SOUTHWEST, HAVING A RADIUS OF 655.00 FEET, AND WHOSE CHORD BEARS S 64° 22' 13" E FOR A DISTANCE OF 104.87 FEET; THENCE RUN SOUTHEASTERLY ALONG THE ARC OF SAID CURVE, THROUGH A CENTRAL ANGLE OF 09° 11' 00", FOR A DISTANCE OF 104.98 FEET TO A POINT OF TANGENCY; THENCE RUN S 59° 46' 43" E FOR A DISTANCE OF 59.96 FEET; THENCE RUN N 89° 53' 48" E FOR A DISTANCE OF 80.12 FEET TO THE SOUTHEAST CORNER OF SAID TRACT "S.M.T. - 3A"; THENCE RUN S 34° 43' 01" W, DEPARTING THE AFOREMENTIONED SOUTHERLY LINE, FOR A DISTANCE OF 84.77 FEET TO A POINT OF INTERSECTION WITH A NON-TANGENT CURVE, CONCAVE SOUTHWEST, HAVING A RADIUS OF 260,00 FEET, AND WHOSE CHORD BEARS \$ 25° 02' 28" E FOR A DISTANCE OF 220,10 FEET; THENCE RUN SOUTHEASTERLY ALONG THE ARC OF SAID CURVE, THROUGH A CENTRAL ANGLE OF 50° 04' 55", FOR A DISTANCE OF 227.26 FEET TO A POINT OF TANGENCY; THENCE RUN S 00° 00' 00" E FOR A DISTANCE OF 233.48 FEET TO A POINT OF CURVATURE OF A CURVE, CONCAVE NORTHWEST, HAVING A RADIUS OF 260.00 FEET, AND WHOSE CHORD BEARS S 15° 41' 10" W FOR A DISTANCE OF 140.59 FEET; THENCE RUN SOUTHWESTERLY ALONG THE ARC OF SAID CURVE, THROUGH A CENTRAL ANGLE OF 31° 22' 20", FOR A DISTANCE OF 142.36 FEET TO A POINT OF TANGENCY; THENCE RUN S 31° 22' 20" W FOR A DISTANCE OF 23.26 FEET TO A POINT OF CURVATURE OF A CURVE, CONCAVE NORTHWEST, HAVING A RADIUS OF 350.00 FEET, AND WHOSE CHORD BEARS \$ 55° 46' 05" W FOR A DISTANCE OF 289.13 FEET; THENCE RUN SOUTHWESTERLY ALONG THE ARC OF SAID CURVE, THROUGH A CENTRAL ANGLE OF 48° 47' 30", FOR A DISTANCE OF 298.05 FEET TO A POINT OF INTERSECTION WITH A NON-TANGENT LINE; THENCE RUN S 18° 45' 07" W FOR A DISTANCE OF 95.37 FEET TO A POINT OF INTERSECTION WITH A NON-TANGENT CURVE, CONCAVE SOUTHWEST, HAVING A RADIUS OF 887.50 FEET, AND WHOSE CHORD BEARS N 80° 41' 08" W FOR A DISTANCE OF 291.04 FEET; THENCE RUN NORTHWESTERLY ALONG THE ARC OF SAID CURVE, THROUGH A CENTRAL ANGLE OF 18° 52' 29", FOR A DISTANCE OF 292.36 FEET TO A POINT OF TANGENCY; THENCE RUN S 89° 52' 38" W FOR A DISTANCE OF 320.27 FEET; THENCE RUN S 00° 07' 22" E FOR A DISTANCE OF 156.73 FEET TO A POINT OF INTERSECTION WITH A NON-TANGENT CURVE, CONCAVE SOUTHEAST, HAVING A RADIUS OF 425.00 FEET, AND WHOSE CHORD BEARS S 71° 25' 40" W FOR A DISTANCE OF 17.04 FEET; THENCE RUN SOUTHWESTERLY ALONG THE ARC OF SAID CURVE, THROUGH A CENTRAL ANGLE OF 02° 17' 48", FOR A DISTANCE OF 17.04 FEET TO A POINT OF TANGENCY; THENCE RUN S 70° 16' 46" W FOR A DISTANCE OF 73.63 FEET TO A POINT OF CURVATURE OF A CURVE, CONCAVE SOUTHEAST, HAVING A RADIUS OF 450.00 FEET, AND WHOSE CHORD BEARS S 62° 19' 26" W FOR A DISTANCE OF 124.56 FEET; THENCE RUN SOUTHWESTERLY ALONG THE ARC OF SAID CURVE, THROUGH A CENTRAL ANGLE OF 15° 54' 40", FOR A DISTANCE OF 124.97 FEET TO A POINT OF COMPOUND CURVATURE OF A CURVE, CONCAVE SOUTHEAST, HAVING A RADIUS OF 575.00 FEET, AND WHOSE CHORD BEARS S 44° 10' 21" W FOR A DISTANCE OF 203.57 FEET; THENCE RUN SOUTHWESTERLY ALONG THE ARC OF SAID CURVE, THROUGH A CENTRAL ANGLE OF 20° 23' 31", FOR A DISTANCE OF 204.65 FEET TO A POINT OF INTERSECTION WITH A NON-TANGENT LINE: THENCE RUN N 71° 08' 43" W FOR A DISTANCE OF 277.37 FEET TO A POINT OF CURVATURE OF A CURVE. CONCAVE SOUTHWEST, HAVING A RADIUS OF 225.00 FEET, AND WHOSE CHORD BEARS N 73° 08' 02" W FOR A DISTANCE OF 15.62 FEET; THENCE RUN NORTHWESTERLY ALONG THE ARC OF SAID CURVE, THROUGH A CENTRAL ANGLE OF 03° 58' 38", FOR A DISTANCE OF 15.62 FEET TO A POINT OF INTERSECTION WITH A NON-TANGENT CURVE, CONCAVE SOUTHWEST, HAVING A RADIUS OF 675.00 FEET, AND WHOSE CHORD BEARS N 34° 36' 29" W FOR A DISTANCE OF 295.95 FEET; THENCE RUN NORTHWESTERLY ALONG THE ARC OF SAID CURVE, THROUGH A CENTRAL ANGLE OF 25° 19' 37", FOR A DISTANCE OF 298.38 FEET TO A POINT OF INTERSECTION WITH A NON-TANGENT LINE; THENCE RUN N 22° 10' 15" E FOR A DISTANCE OF 67.68 FEET TO A POINT OF INTERSECTION WITH A NON-TANGENT CURVE, CONCAVE NORTHEAST, HAVING A RADIUS OF 1487.50 FEET, AND WHOSE CHORD BEARS N 37° 24' 41" W FOR A DISTANCE OF 1506.24 FEET; THENCE RUN NORTHWESTERLY ALONG THE ARC OF SAID CURVE, THROUGH A CENTRAL ANGLE OF 60° 50' 08", FOR A DISTANCE OF 1579.40 FEET TO A POINT OF REVERSE CURVATURE OF A CURVE, CONCAVE SOUTHWEST, HAVING A RADIUS OF 25.00 FEET, AND WHOSE CHORD BEARS N 32° 42' 19" W FOR A DISTANCE OF 21.69 FEET; THENCE RUN NORTHWESTERLY ALONG THE ARC OF SAID CURVE, THROUGH A CENTRAL ANGLE OF 51° 25' 25", FOR A DISTANCE OF 22.44 FEET TO A POINT OF REVERSE CURVATURE OF A CURVE, CONCAVE NORTHEAST, HAVING A RADIUS OF 100.00 FEET, AND WHOSE CHORD BEARS N 46° 08' 46" W FOR A DISTANCE OF 42.51 FEET; THENCE RUN NORTHWESTERLY ALONG THE ARC OF SAID CURVE, THROUGH A CENTRAL ANGLE OF 24° 32' 31", FOR A DISTANCE OF 42.83 FEET TO A POINT OF REVERSE CURVATURE OF A CURVE, CONCAVE SOUTHWEST, HAVING A RADIUS OF 25.00 FEET, AND WHOSE CHORD BEARS N 63° 52' 31" W FOR A DISTANCE OF 25.00 FEET; THENCE RUN NORTHWESTERLY ALONG THE ARC OF SAID CURVE, THROUGH A CENTRAL ANGLE OF 60° 00' 00", FOR A DISTANCE OF 26.18 FEET TO A POINT OF INTERSECTION WITH A NON-TANGENT LINE; THENCE RUN N 03° 52' 31" W FOR A DISTANCE OF 75.00 FEET TO A POINT OF INTERSECTION WITH A NON-TANGENT CURVE, CONCAVE NORTHWEST, HAVING A RADIUS OF 25.00 FEET, AND WHOSE CHORD BEARS N 56° 07' 29" E FOR A DISTANCE OF 25.00 FEET; THENCE RUN NORTHEASTERLY ALONG THE ARC OF SAID CURVE, THROUGH A CENTRAL ANGLE OF 60° 00' 00", FOR A DISTANCE OF 26.18 FEET TO A POINT OF REVERSE CURVATURE OF A CURVE, CONCAVE SOUTHEAST, HAVING A RADIUS OF 100.00 FEET, AND WHOSE CHORD BEARS N 44° 35' 34" E FOR A DISTANCE OF 63.35 FEET; THENCE RUN NORTHEASTERLY ALONG THE ARC OF SAID CURVE, THROUGH A CENTRAL ANGLE OF 36° 56' 09", FOR A DISTANCE OF 64.47 FEET TO A POINT OF REVERSE CURVATURE CURVE, CONCAVE NORTHWEST, HAVING A RADIUS OF 25.00 FEET, AND WHOSE CHORD BEARS N 40° 16' 27" E FOR A DISTANCE OF 19.36 FEET; THENCE RUN NORTHEASTERLY ALONG THE ARC OF SAID CURVE, THROUGH A CENTRAL ANGLE OF 45° 34' 23", FOR A DISTANCE OF 19.88 FEET TO A POINT OF TANGENCY; THENCE RUN N 17° 29' 16" E FOR A DISTANCE OF 111.32 FEET TO A POINT OF CURVATURE OF A CURVE, CONCAVE SOUTHEAST, HAVING A RADIUS OF 600.00 FEET, AND WHOSE CHORD BEARS N 31° 45' 36" E FOR A DISTANCE OF 295.84 FEET; THENCE RUN NORTHEASTERLY ALONG THE ARC OF SAID CURVE, THROUGH A CENTRAL ANGLE OF 28° 32' 41", FOR A DISTANCE OF 295.84 FEET TO A POINT OF COMPOUND CURVATURE OF A CURVE, CONCAVE SOUTHEAST, HAVING A RADIUS OF 1840.00 FEET, AND WHOSE CHORD BEARS N 49° 56' 45" E FOR A DISTANCE OF 251.15 FEET; THENCE RUN NORTHEASTERLY ALONG THE ARC OF SAID CURVE, THROUGH A CENTRAL ANGLE OF 07° 49' 36", FOR A DISTANCE OF 251.35 FEET TO A POINT OF INTERSECTION WITH A NON-TANGENT LINE; THENCE RUN S 36° 08' 27" E FOR A DISTANCE OF 100.00 FEET TO A POINT OF INTERSECTION WITH A NON-TANGENT CURVE, CONCAVE SOUTHEAST, HAVING A RADIUS OF 1740.00 FEET, AND WHOSE CHORD BEARS N 69° 07' 06" E FOR A DISTANCE OF 915.92 FEET; THENCE RUN NORTHEASTERLY ALONG THE ARC OF SAID CURVE, THROUGH A CENTRAL ANGLE OF 30° 31' 10", FOR A DISTANCE OF 926.84 FEET TO THE POINT OF BEGINNING: CONTAINING 77.844 ACRES, MORE OR LESS.

SECTS 3, 4, & 5, T30S, R37E

APPROX. CDD BOUNDARY

### EXHIBIT 2 - LEGAL DESCRIPTION AREA - 453.794 ± AC. CYPRESS BAY WEST CDD • PHASE 1



DATE: November 29, 2021

#### LEGAL DESCRIPTION: CYPRESS BAY WEST PHASE 2

A PARCEL OF LAND BEING A PORTION OF SECTIONS 3 AND 4, TOWNSHIP 30 SOUTH, RANGE 37 EAST, BREVARD COUNTY, FLORIDA, AND A PORTION OF LOT 33, LOT 34, LOT 63 AND LOT 64 OF SAN-SEBASTIAN FARMS, SECTION 5, TOWNSHIP 30 SOUTH, RANGE 37 EAST, ACCORDING TO THE PLAT THEREOF, AS RECORDED IN PLAT BOOK 6, PAGE 77, OF THE PUBLIC RECORDS OF BREVARD COUNTY, FLORIDA, BEING MORE PARTICULARLY DESCRIBED AS FOLLOWS:

COMMENCE AT THE SOUTHEAST CORNER OF SAID SECTION 4; THENCE RUN N 01° 11' 38" W ALONG THE EAST LINE OF SAID SECTION 4 FOR A DISTANCE OF 7.46 FEET TO A POINT ON THE EAST LINE OF SAID SECTION 4; THENCE RUN N 89° 52' 37" E FOR A DISTANCE OF 129.17 FEET TO THE WEST RIGHT OF WAY LINE OF BABCOCK STREET (A 100 FOOT WIDE RIGHT OF WAY); THENCE RUN N 00° 45' 16" E ALONG SAID WEST RIGHT OF WAY LINE FOR A DISTANCE OF 291.62 FEET TO THE POINT OF BEGINNING OF THE HEREIN DESCRIBED PARCEL; THENCE RUN N 89° 42' 39" W FOR A DISTANCE OF 1214.31 FEET TO A POINT OF CURVATURE OF A CURVE, CONCAVE SOUTHEAST, HAVING A RADIUS OF 1000.00 FEET, AND WHOSE CHORD BEARS S 78° 39' 00" W FOR A DISTANCE OF 403.49 FEET; THENCE RUN SOUTHWESTERLY ALONG THE ARC OF SAID CURVE, THROUGH A CENTRAL ANGLE OF 23° 16' 41", FOR A DISTANCE OF 406.28 FEET TO A POINT OF TANGENCY; THENCE RUN S 67° 00' 40" W FOR A DISTANCE OF 328.03 FEET TO A POINT OF CURVATURE OF A CURVE, CONCAVE NORTHWEST, HAVING A RADIUS OF 1200.00 FEET, AND WHOSE CHORD BEARS S 78° 26' 39" W FOR A DISTANCE OF 475.74 FEET; THENCE RUN SOUTHWESTERLY ALONG THE ARC OF SAID CURVE, THROUGH A CENTRAL ANGLE OF 22° 51' 58", FOR A DISTANCE OF 478.91 FEET TO A POINT OF TANGENCY, ALSO BEING THE SOUTH LINE OF PARCEL B, AS DESCRIBED IN OFFICIAL RECORDS BOOK 3480, PAGE 685, OF THE PUBLIC RECORDS OF BREVARD COUNTY, FLORIDA; THENCE RUN S 89° 52' 38" W ALONG THE SOUTH LINE OF SAID PARCEL B FOR A DISTANCE OF 588.09 FEET; THENCE RUN N 00° 07' 22" W FOR A DISTANCE OF 200.00 FEET; THENCE RUN S 89° 52' 38" W FOR A DISTANCE OF 3155.67 FEET; THENCE RUN N 00° 07' 22" W FOR A DISTANCE OF 74.96 FEET TO A POINT OF INTERSECTION WITH A NON-TANGENT CURVE, CONCAVE NORTHWEST, HAVING A RADIUS OF 225.00 FEET AND WHOSE CHORD BEARS N 31° 44' 37" E FOR A DISTANCE OF 237.57 FEET; THENCE RUN NORTHEASTERLY ALONG THE ARC OF SAID CURVE, THROUGH A CENTRAL ANGLE OF 63° 43' 57", FOR A DISTANCE OF 250.28 FEET TO A POINT OF TANGENCY; THENCE RUN N 00° 07' 22" W FOR A DISTANCE OF 1143.70 FEET TO A POINT OF CURVATURE OF A CURVE, CONCAVE SOUTHWEST, HAVING A RADIUS OF 675.00 FEET, AND WHOSE CHORD BEARS N 09° 50' 34" W FOR A DISTANCE OF 227.92 FEET; THENCE RUN NORTHWESTERLY ALONG THE ARC OF SAID CURVE, THROUGH A CENTRAL ANGLE OF 19° 26' 23", FOR A DISTANCE OF 229.02 FEET TO A POINT OF REVERSE CURVATURE OF A CURVE, CONCAVE SOUTHEAST, HAVING A RADIUS OF 250.00 FEET AND WHOSE CHORD BEARS N 22° 47' 04" E FOR A DISTANCE OF 336.81 FEET; THENCE RUN NORTHEASTERLY ALONG THE ARC OF SAID CURVE, THROUGH A CENTRAL ANGLE OF 84° 41' 39", FOR A DISTANCE OF 369.55 FEET TO A POINT OF INTERSECTION WITH A NON-TANGENT LINE; THENCE RUN N 24° 52' 07" W FOR A DISTANCE OF 125.00 FEET; THENCE RUN N 65° 07' 53" E FOR A DISTANCE OF 20.65 FEET; THENCE RUN N 83° 26' 35" E FOR A DISTANCE OF 377.34 FEET TO A POINT OF CURVATURE OF A CURVE, CONCAVE NORTHWEST, HAVING A RADIUS OF 325.00 FEET, AND WHOSE CHORD BEARS N 71° 43' 01" E FOR A DISTANCE OF 132.10 FEET; THENCE RUN NORTHEASTERLY ALONG THE ARC OF SAID CURVE, THROUGH A CENTRAL ANGLE OF 23° 27' 08", FOR A DISTANCE OF 133.03 FEET TO A POINT OF TANGENCY; THENCE RUN N 59° 59' 27" E FOR A DISTANCE OF 33.34 FEET TO A POINT OF INTERSECTION WITH A NON-TANGENT CURVE, CONCAVE NORTHEAST, HAVING A RADIUS OF 1487.50 FEET, AND WHOSE CHORD BEARS S 49° 38' 29" E FOR A DISTANCE OF 928.59 FEET; THENCE RUN SOUTHEASTERLY ALONG THE ARC OF SAID CURVE, THROUGH A CENTRAL ANGLE OF 36° 22' 31", FOR A DISTANCE OF 944.37 FEET TO A POINT OF INTERSECTION WITH A NON-TANGENT LINE; THENCE RUN S 22° 10' 15" W FOR A DISTANCE OF 67.68 FEET TO A POINT OF INTERSECTION WITH A NON-TANGENT CURVE, CONCAVE SOUTHWEST, HAVING A RADIUS OF 675.00 FEET, AND WHOSE CHORD BEARS S 34° 36' 29" E FOR A DISTANCE OF 295.95 FEET; THENCE RUN SOUTHEASTERLY ALONG THE ARC OF SAID CURVE, THROUGH A CENTRAL ANGLE OF 25° 19' 37", FOR A DISTANCE OF 298.38 FEET TO A POINT OF INTERSECTION WITH A NON-TANGENT CURVE, CONCAVE SOUTHWEST, HAVING A RADIUS OF 225.00 FEET, AND WHOSE CHORD BEARS S 73° 08' 02" E FOR A DISTANCE OF 15.62 FEET; THENCE RUN SOUTHEASTERLY ALONG THE ARC OF SAID CURVE, THROUGH A CENTRAL ANGLE OF 03° 58' 38", FOR A DISTANCE OF 15.62 FEET TO A POINT OF TANGENCY; THENCE RUN S 71° 08' 43" E FOR A DISTANCE OF 277.37 FEET TO A POINT OF INTERSECTION WITH A NON-TANGENT CURVE, CONCAVE SOUTHEAST, HAVING A RADIUS OF 575.00 FEET, AND WHOSE CHORD BEARS N 44° 10' 21" E FOR A DISTANCE OF 203.57 FEET; THENCE RUN NORTHEASTERLY ALONG THE ARC OF SAID CURVE, THROUGH A CENTRAL ANGLE OF 20° 23' 31", FOR A DISTANCE OF 204.65 FEET TO A POINT OF COMPOUND CURVATURE OF A CURVE, CONCAVE SOUTHEAST, HAVING A RADIUS OF 450.00 FEET, AND WHOSE CHORD BEARS N 62° 19' 26" E FOR A DISTANCE OF 124.56 FEET; THENCE RUN NORTHEASTERLY ALONG THE ARC OF SAID CURVE, THROUGH A CENTRAL ANGLE OF 15° 54' 40", FOR A DISTANCE OF 124.97 FEET TO A POINT OF TANGENCY; THENCE RUN N 70° 16' 46" E FOR A DISTANCE OF 73.63 FEET TO A POINT OF CURVATURE OF A CURVE, CONCAVE SOUTHEAST, HAVING A RADIUS OF 425.00 FEET, AND WHOSE CHORD BEARS N 71° 25' 40" E FOR A DISTANCE OF 17.04 FEET; THENCE RUN NORTHEASTERLY ALONG THE ARC OF SAID CURVE, THROUGH A CENTRAL ANGLE OF 02° 17' 48", FOR A DISTANCE OF 17.04 FEET TO A POINT OF INTERSECTION WITH A NON-TANGENT LINE; THENCE RUN N 00° 07' 22" W FOR A DISTANCE OF 156.73 FEET; THENCE RUN N 89° 52' 38" E FOR A DISTANCE OF 320.27 FEET TO A POINT OF CURVATURE OF A CURVE, CONCAVE SOUTHWEST, HAVING A RADIUS OF 887.50 FEET, AND WHOSE CHORD BEARS S 80° 41' 08" E FOR A DISTANCE OF 291.04 FEET; THENCE RUN SOUTHEASTERLY ALONG THE ARC OF SAID CURVE, THROUGH A CENTRAL ANGLE OF 18° 52' 29", FOR A DISTANCE OF 292.36 FEET TO A POINT OF INTERSECTION WITH A NON-TANGENT LINE; THENCE RUN N 18° 45' 07" E FOR A DISTANCE OF 95.37 FEET TO A POINT OF INTERSECTION WITH A NON-TANGENT CURVE, CONCAVE NORTHWEST, HAVING A RADIUS OF 350.00 FEET, AND WHOSE CHORD BEARS N 55° 46' 05" E FOR A DISTANCE OF 289.13 FEET; THENCE RUN NORTHEASTERLY ALONG THE ARC OF SAID CURVE, THROUGH A CENTRAL ANGLE OF 48° 47' 30", FOR A DISTANCE OF 298.05 FEET TO A POINT OF TANGENCY; THENCE RUN N 31° 22' 20" E FOR A DISTANCE OF 23.26 FEET; THENCE RUN S 06° 50' 39" E FOR A DISTANCE OF 133.29 FEET TO A POINT OF INTERSECTION WITH A NON-TANGENT CURVE, CONCAVE SOUTHWEST, HAVING A RADIUS OF 1280.00 FEET, AND WHOSE CHORD BEARS S 81° 26' 45" E FOR A DISTANCE OF 720.14 FEET; THENCE RUN SOUTHEASTERLY ALONG THE ARC OF SAID CURVE, THROUGH A CENTRAL ANGLE OF 32° 40' 34", FOR A DISTANCE OF 729.99 FEET TO A POINT OF COMPOUND CURVATURE OF A CURVE, CONCAVE SOUTHWEST, HAVING A RADIUS OF 480.00 FEET, AND WHOSE CHORD BEARS S 55° 58' 25" E FOR A DISTANCE OF 152.40 FEET; THENCE RUN SOUTHEASTERLY ALONG THE ARC OF SAID CURVE, THROUGH A CENTRAL ANGLE OF 18° 16' 06", FOR A DISTANCE OF 153.04 FEET TO A POINT OF TANGENCY; THENCE RUN S 46° 50' 22" E FOR A DISTANCE OF 174.47 FEET TO A POINT OF CURVATURE OF A CURVE, CONCAVE NORTHEAST, HAVING A RADIUS OF 1000.00 FEET, AND WHOSE CHORD BEARS S 53° 30' 50" E FOR A DISTANCE OF 232.46 FEET; THENCE RUN SOUTHEASTERLY ALONG THE ARC OF SAID CURVE, THROUGH A CENTRAL ANGLE OF 13° 20' 57", FOR A DISTANCE OF 232.99 FEET TO A POINT OF TANGENCY; THENCE RUN S 60° 11' 18" E FOR A DISTANCE OF 191.82 FEET TO A POINT OF CURVATURE OF A CURVE, CONCAVE NORTHWEST, HAVING A RADIUS OF 25.00 FEET, AND WHOSE CHORD BEARS N 74° 48' 42" E FOR A DISTANCE OF 35.36 FEET; THENCE RUN NORTHEASTERLY ALONG THE ARC OF SAID CURVE, THROUGH A CENTRAL ANGLE OF 90° 00' 00", FOR A DISTANCE OF 39.27 FEET TO A POINT OF TANGENCY; THENCE RUN N 29° 48' 42" E FOR A DISTANCE OF 126.82 FEET TO A POINT OF CURVATURE OF A CURVE, CONCAVE SOUTHEAST, HAVING A RADIUS OF 680.00 FEET, AND WHOSE CHORD BEARS N 53° 54' 19" E FOR A DISTANCE OF 555.19 FEET; THENCE RUN NORTHEASTERLY ALONG THE ARC OF SAID CURVE, THROUGH A CENTRAL ANGLE OF 48° 11' 15", FOR A DISTANCE OF 571.90 FEET TO A POINT OF INTERSECTION WITH A NON-TANGENT LINE; THENCE RUN S 00° 01' 02" W FOR A DISTANCE OF 1252.63 FEET; THENCE RUN S 89° 42' 39" E FOR A DISTANCE OF 1181.14 FEET; THENCE S 00° 45' 16" W A DISTANCE OF 200.01 FEET TO THE POINT OF BEGINNING; CONTAINING 185.669 ACRES, MORE OR LESS.

SECTS 3, 4, & 5, T30S, R37E

APPROX. CDD BOUNDARY

### EXHIBIT 2 - LEGAL DESCRIPTION AREA - 453.794 ± AC. CYPRESS BAY WEST CDD Dewberry' PHASE 2

#### LEGAL DESCRIPTION: CYPRESS BAY WEST PHASE 3

A PARCEL OF LAND BEING A PORTION OF SECTION 4, TOWNSHIP 30 SOUTH, RANGE 37 EAST, BREVARD COUNTY, FLORIDA, AND A PORTION OF LOT 8, LOT 25 THROUGH LOT 34, ALL OF LOT 35 THROUGH LOT 39, A PORTION OF LOT 40 AND A PORTION OF LOT 57 THROUGH LOT 64 OF SAN-SEBASTIAN FARMS, SECTION 5, TOWNSHIP 30 SOUTH, RANGE 37 EAST, ACCORDING TO THE PLAT THEREOF, AS RECORDED IN PLAT BOOK 6, PAGE 77, OF THE PUBLIC RECORDS OF BREVARD COUNTY, FLORIDA, BEING MORE PARTICULARLY DESCRIBED AS FOLLOWS:

COMMENCE AT THE SOUTHEAST CORNER OF SECTION 5, TOWNSHIP 30 SOUTH, RANGE 37 EAST, BREVARD COUNTY, FLORIDA; THENCE RUN N 00° 12' 44" E ALONG THE EAST LINE OF SAID SECTION 5 FOR A DISTANCE OF 98.91 FEET TO THE POINT OF BEGINNING OF THE HEREIN DESCRIBED PARCEL; THENCE RUN S 89° 44' 18" W ALONG THE APPROXIMATE CENTERLINE OF A DITCH FOR A DISTANCE OF 2617.10 FEET; THENCE RUN N 00° 13' 32" E FOR A DISTANCE OF 4069.14 FEET; THENCE RUN S 13° 40' 29" E FOR A DISTANCE OF 150.76 FEET TO A POINT OF INTERSECTION WITH A NON-TANGENT CURVE, CONCAVE NORTHEAST, HAVING A RADIUS OF 461.27 FEET, AND WHOSE CHORD BEARS S 56° 07' 45" E FOR A DISTANCE OF 515.79 FEET; THENCE RUN SOUTHEASTERLY ALONG THE ARC OF SAID CURVE, THROUGH A CENTRAL ANGLE OF 67° 59' 16", FOR A DISTANCE OF 547.34 FEET TO A POINT OF TANGENCY; THENCE RUN N 89° 52' 37" E FOR A DISTANCE OF 700.04 FEET TO A POINT OF CURVATURE OF A CURVE, CONCAVE SOUTHWEST, HAVING A RADIUS OF 225.00 FEET, AND WHOSE CHORD BEARS S 44° 49' 10" E FOR A DISTANCE OF 319.88 FEET; THENCE RUN SOUTHEASTERLY ALONG THE ARC OF SAID CURVE, THROUGH A CENTRAL ANGLE OF 90° 36' 27", FOR A DISTANCE OF 355.81 FEET TO A POINT OF TANGENCY; THENCE RUN S 00° 29' 04" W FOR A DISTANCE OF 244.67 FEET TO A POINT OF CURVATURE OF A CURVE, CONCAVE NORTHEAST, HAVING A RADIUS OF 125.00 FEET, AND WHOSE CHORD BEARS S 44° 49' 10" E FOR A DISTANCE OF 177.71 FEET; THENCE RUN SOUTHEASTERLY ALONG THE ARC OF SAID CURVE, THROUGH A CENTRAL ANGLE OF 90° 36' 27", FOR A DISTANCE OF 197.67 FEET TO A POINT OF TANGENCY; THENCE RUN N 89° 52' 37" E FOR A DISTANCE OF 104.86 FEET TO A POINT OF CURVATURE OF A CURVE, CONCAVE NORTHWEST, HAVING A RADIUS OF 375.00 FEET, AND WHOSE CHORD BEARS N 76° 33' 44" E FOR A DISTANCE OF 172.73 FEET; THENCE RUN NORTHEASTERLY ALONG THE ARC OF SAID CURVE, THROUGH A CENTRAL ANGLE OF 26° 37' 46", FOR A DISTANCE OF 174.29 FEET TO A POINT OF TANGENCY; THENCE RUN N 63° 14' 51" E FOR A DISTANCE OF 158.48 FEET; THENCE RUN N 00° 00' 46" W FOR A DISTANCE OF 97.55 FEET; THENCE RUN N 89° 52' 37" E FOR A DISTANCE OF 178.45 FEET TO A POINT OF CURVATURE OF A CURVE, CONCAVE NORTHWEST, HAVING A RADIUS OF 225.00 FEET, AND WHOSE CHORD BEARS N 57° 39' 17" E FOR A DISTANCE OF 239.94 FEET; THENCE RUN NORTHEASTERLY ALONG THE ARC OF SAID CURVE, THROUGH A CENTRAL ANGLE OF 64° 26' 40", FOR A DISTANCE OF 253.07 FEET TO A POINT OF INTERSECTION WITH A NON-TANGENT LINE; THENCE RUN S 72° 30' 44" E FOR A DISTANCE OF 200.00 FEET; THENCE RUN S 17° 29' 16" W FOR A DISTANCE OF 99.80 FEET TO A POINT OF CURVATURE OF A CURVE, CONCAVE NORTHWEST, HAVING A RADIUS OF 25.00 FEET, AND WHOSE CHORD BEARS S 40° 16' 27" W FOR A DISTANCE OF 19.36 FEET; THENCE RUN SOUTHWESTERLY ALONG THE ARC OF SAID CURVE, THROUGH A CENTRAL ANGLE OF 45° 34' 23", FOR A DISTANCE OF 19.88 FEET TO A POINT REVERSE CURVATURE OF A CURVE, CONCAVE SOUTHEAST, HAVING A RADIUS OF 100.00 FEET, AND WHOSE CHORD BEARS S 44° 35' 34" W FOR A DISTANCE OF 63.35 FEET; THENCE RUN SOUTHWESTERLY ALONG THE ARC OF SAID CURVE, THROUGH A CENTRAL ANGLE OF 36° 56' 09", FOR A DISTANCE OF 64.47 FEET TO A POINT OF REVERSE CURVATURE OF A CURVE, CONCAVE NORTHWEST, HAVING A RADIUS OF 25.00 FEET, AND WHOSE CHORD BEARS S 56° 07' 29" W FOR A DISTANCE OF 25.00 FEET; THENCE RUN SOUTHWESTERLY ALONG THE ARC OF SAID CURVE, THROUGH A CENTRAL ANGLE OF 60° 00' 00", FOR A DISTANCE OF 26.18 FEET TO A POINT OF INTERSECTION WITH A NON-TANGENT LINE; THENCE RUN S 03° 52' 31" E FOR A DISTANCE OF 75.00 FEET TO A POINT OF INTERSECTION WITH A NON-TANGENT CURVE, CONCAVE SOUTHWEST, HAVING A RADIUS OF 25.00 FEET, AND WHOSE CHORD BEARS S 63° 52' 31" E FOR A DISTANCE OF 25.00 FEET; THENCE RUN SOUTHEASTERLY ALONG THE ARC OF SAID CURVE, THROUGH A CENTRAL ANGLE OF 60° 00' 00", FOR A DISTANCE OF 26.18 FEET TO A POINT OF REVERSE CURVATURE OF A CURVE, CONCAVE NORTHEAST, HAVING A RADIUS OF 100.00 FEET, AND WHOSE CHORD BEARS S 46° 08' 46" E FOR A DISTANCE OF 42.51 FEET; THENCE RUN SOUTHEASTERLY ALONG THE ARC OF SAID CURVE, THROUGH A CENTRAL ANGLE OF 24° 32' 31", FOR A DISTANCE OF 42.83 FEET TO A POINT OF REVERSE CURVATURE OF A CURVE, CONCAVE SOUTHWEST, HAVING A RADIUS OF 25.00 FEET, AND WHOSE CHORD BEARS S 32° 42' 19" E FOR A DISTANCE OF 21.69 FEET; THENCE RUN SOUTHEASTERLY ALONG THE ARC OF SAID CURVE, THROUGH A CENTRAL ANGLE OF 51° 25' 25", FOR A DISTANCE OF 22.44 FEET TO A POINT OF REVERSE CURVATURE OF A CURVE, CONCAVE NORTHEAST, HAVING A RADIUS OF 1487.50 FEET, AND WHOSE CHORD BEARS S 19° 13' 25" E FOR A DISTANCE OF 630.22 FEET; THENCE RUN SOUTHEASTERLY ALONG THE ARC OF SAID CURVE, THROUGH A CENTRAL ANGLE OF 24° 27' 37", FOR A DISTANCE OF 635.03 FEET TO A POINT OF INTERSECTION WITH A NON-TANGENT LINE; THENCE RUN S 59° 59' 27" W FOR A DISTANCE OF 33.34 FEET TO A POINT OF CURVATURE OF A CURVE, CONCAVE NORTHWEST, HAVING A RADIUS OF 325.00 FEET, AND WHOSE CHORD BEARS S 71° 43' 01" W FOR A DISTANCE OF 132.10 FEET; THENCE RUN SOUTHWESTERLY ALONG THE ARC OF SAID CURVE, THROUGH A CENTRAL ANGLE OF 23° 27' 08", FOR A DISTANCE OF 133.03 FEET TO A POINT OF TANGENCY; THENCE RUN S 83° 26' 35" W FOR A DISTANCE OF 377.34 FEET; THENCE RUN S 65° 07' 53" W FOR A DISTANCE OF 20.65 FEET; THENCE RUN S 24° 52' 07" E FOR A DISTANCE OF 125.00 FEET TO A POINT OF INTERSECTION WITH A NON-TANGENT CURVE, CONCAVE SOUTHEAST, HAVING A RADIUS OF 250.00 FEET AND WHOSE CHORD BEARS S 22° 47' 04" W FOR A DISTANCE OF 336.81 FEET; THENCE RUN SOUTHWESTERLY ALONG THE ARC OF SAID CURVE, THROUGH A CENTRAL ANGLE OF 84° 41' 39", FOR A DISTANCE OF 369.55 FEET TO A POINT OF REVERSE CURVATURE OF A CURVE, CONCAVE SOUTHWEST, HAVING A RADIUS OF 675.00 FEET AND WHOSE CHORD BEARS S 09° 50' 34" E FOR A DISTANCE OF 227.92 FEET; THENCE RUN SOUTHEASTERLY ALONG THE ARC OF SAID CURVE, THROUGH A CENTRAL ANGLE OF 19° 26' 23", FOR A DISTANCE OF 229.02 FEET TO A POINT OF TANGENCY; THENCE RUN S 00° 07' 22" E FOR A DISTANCE OF 1143.70 FEET TO A POINT OF CURVATURE OF A CURVE, CONCAVE NORTHWEST, HAVING A RADIUS OF 225.00 FEET, AND WHOSE CHORD BEARS S 31° 44' 37" W FOR A DISTANCE OF 237.57 FEET; THENCE RUN SOUTHWESTERLY ALONG THE ARC OF SAID CURVE, THROUGH A CENTRAL ANGLE OF 63° 43' 57", FOR A DISTANCE OF 250.28 FEET TO A POINT OF INTERSECTION WITH A NON-TANGENT LINE; THENCE RUN S 00° 07' 22" E FOR A DISTANCE OF 74.96 FEET; THENCE RUN N 89° 52' 38" E FOR A DISTANCE OF 3155.67 FEET; THENCE RUN S 00° 07' 22" E FOR A DISTANCE OF 200.00 FEET; THENCE RUN S 89° 52' 38" W FOR A DISTANCE OF 2514.25 FEET; THENCE RUN S 00° 13' 56" W FOR A DISTANCE OF 29.65 FEET TO THE POINT OF BEGINNING; CONTAINING 190.281 ACRES, MORE OR LESS.

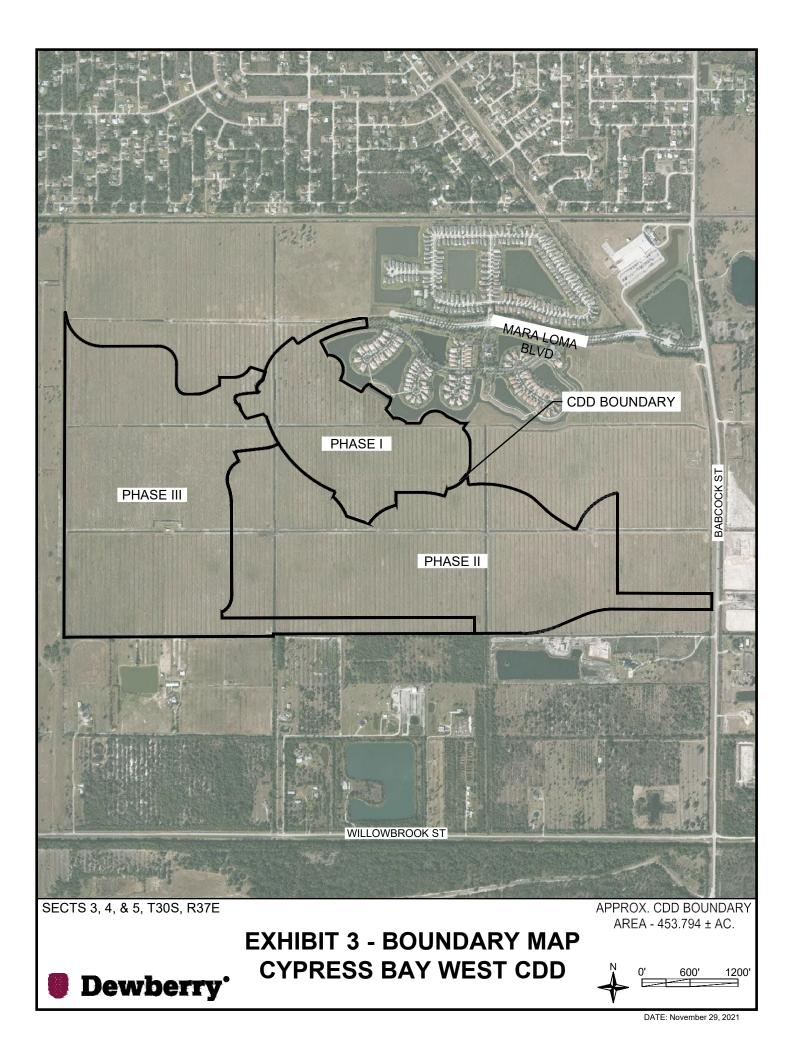
SECTS 3, 4, & 5, T30S, R37E

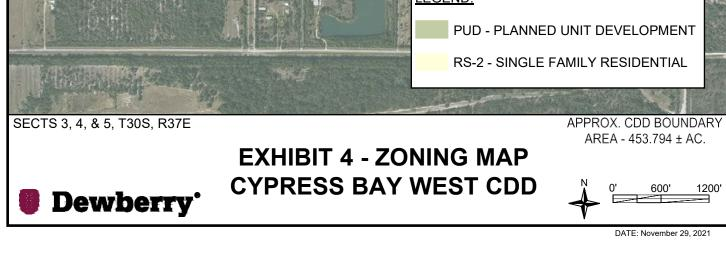
APPROX. CDD BOUNDARY

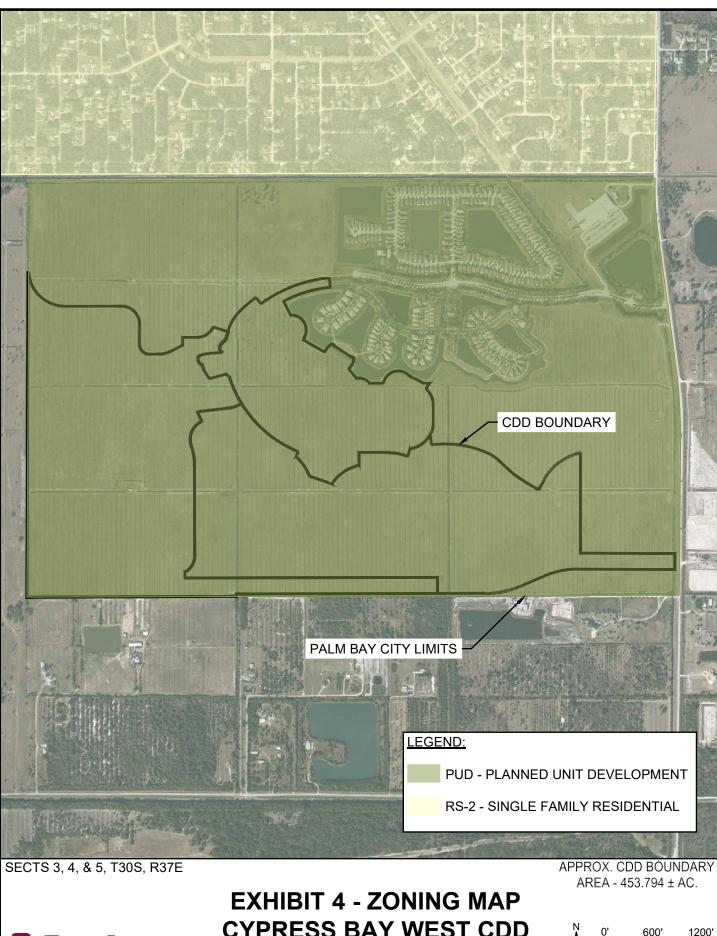
EXHIBIT 2 - LEGAL DESCRIPTION AREA - 453.794 ± AC. CYPRESS BAY WEST CDD • PHASE 3

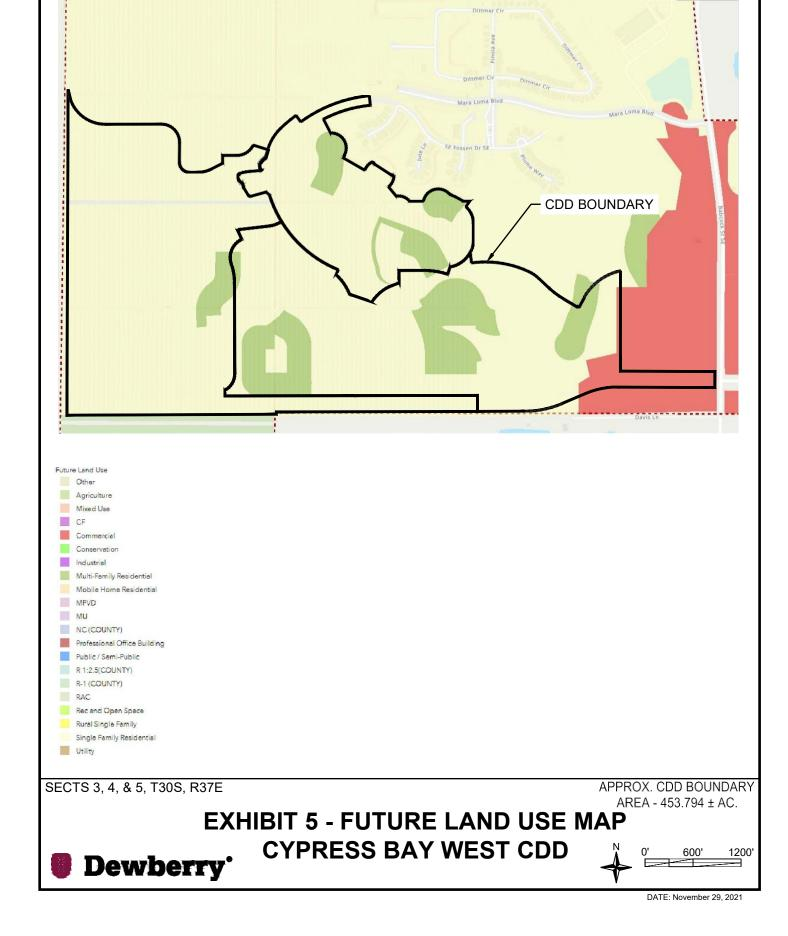
Dewberry'

DATE: November 29, 2021





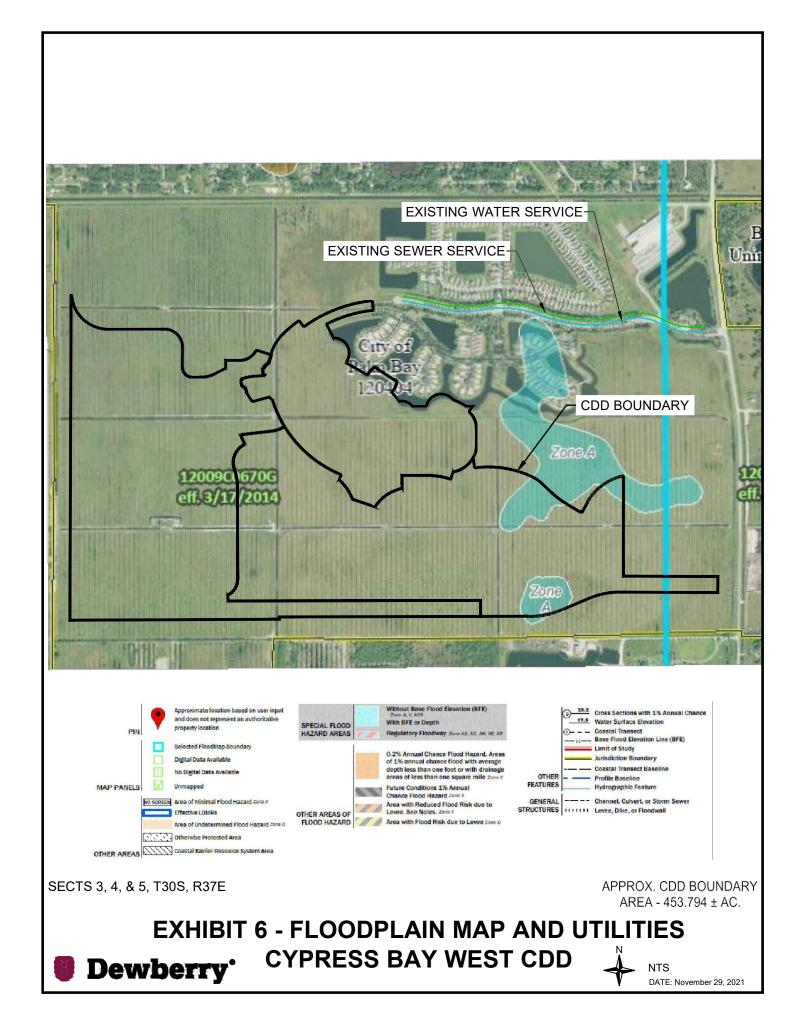




C 38

Find addre

v



#### Cypress Bay West CDD - Exhibit 7A -Summary of Probable Costs

<u>Infrastructure</u>	Subtotals
Offsite Improvements	\$ 6,624,920.00
Stormwater Management	\$ 9,641,200.00
Mass Grading and Master Stormwater Drainage	
Roadway Drainage	
Utilities (Water, Sewer, & Reuse)	\$ 11,057,480.00
Water	
Reuse	
Gravity Sewer	
Lift Station & Forcemains	
Electrical	\$ 3,012,920.00
Street Lighting	
Differential Cost of Undergrounding Electric	
Roadway	\$ 8,641,200.00
Entry Feature/Hardscaping	\$ 200,000.00
Parks, Amenities, and Landscaping	\$ 2,686,000.00
SUBTOTAL CONSTRUCTION	\$ 41,863,720.00
General Consulting (Engr & Legal) @ 10%	\$ 4,186,372.00
Contingency @ 10%	\$ 4,605,009.20
TOTAL	\$ 50,655,101.20

#### 3/23/2022

#### Notes:

1. Infrastructure consists of public roadway improvements, Stormwater management facilities, master sanitary sewer lift station and utilities, entry feature, landscaping and signage, and public neighborhood parks, all of which will be located on land owned by or subject to a permanent easement in favor of the District or another governmental entity.

- 2. Excludes grading of each lot in conjunction with home construction, which will be provided by home builder.
- 3. Includes Stormwater pond excavation. Does not include the cost of transportation of fill for use of private lots.
- 4. Includes subgrade, base, asphalt paving, curbing, and civil/site engineering.
- 5. Includes subdivision infrastructure and civil/site engineering.
- 6. Stormwater does not include grading associated with building pads.
- 7. Estimates are based on 2022 cost.
- 8. Includes entry features, signage, hardscape, landscape, irrigation and fencing.
- 9. CDD will enter into a Lighting Agreement with Duke Energy for the street light poles and lighting service. Includes only the cost of undergrounding.
- 10. Estimates based on 1,343 lots.

#### Cypress Bay West CDD Exhibit 7B - Summary of Proposed District Facilities

District Infrastructure	Construction	Ownership	Capital Financing*	Operation and Maintenance
Stormwater Facilities	District	District	District Bonds	District
Lift Stations/Water/Sewer	District	City of Palm Bay	District Bonds	City of Palm Bay
Onsite Road Construction	District	District	District Bonds	District
Offsite Road Construction	District	City of Palm Bay	District Bonds	City of Palm Bay
Entry Feature & Hardscape	District	District	District Bonds	District
Electric System (underground only)	District	District	District Bonds	Duke Energy
Conservation	District	District	District Bonds	District
Recreation Facilities/Amenities	District	District	District Bonds	District

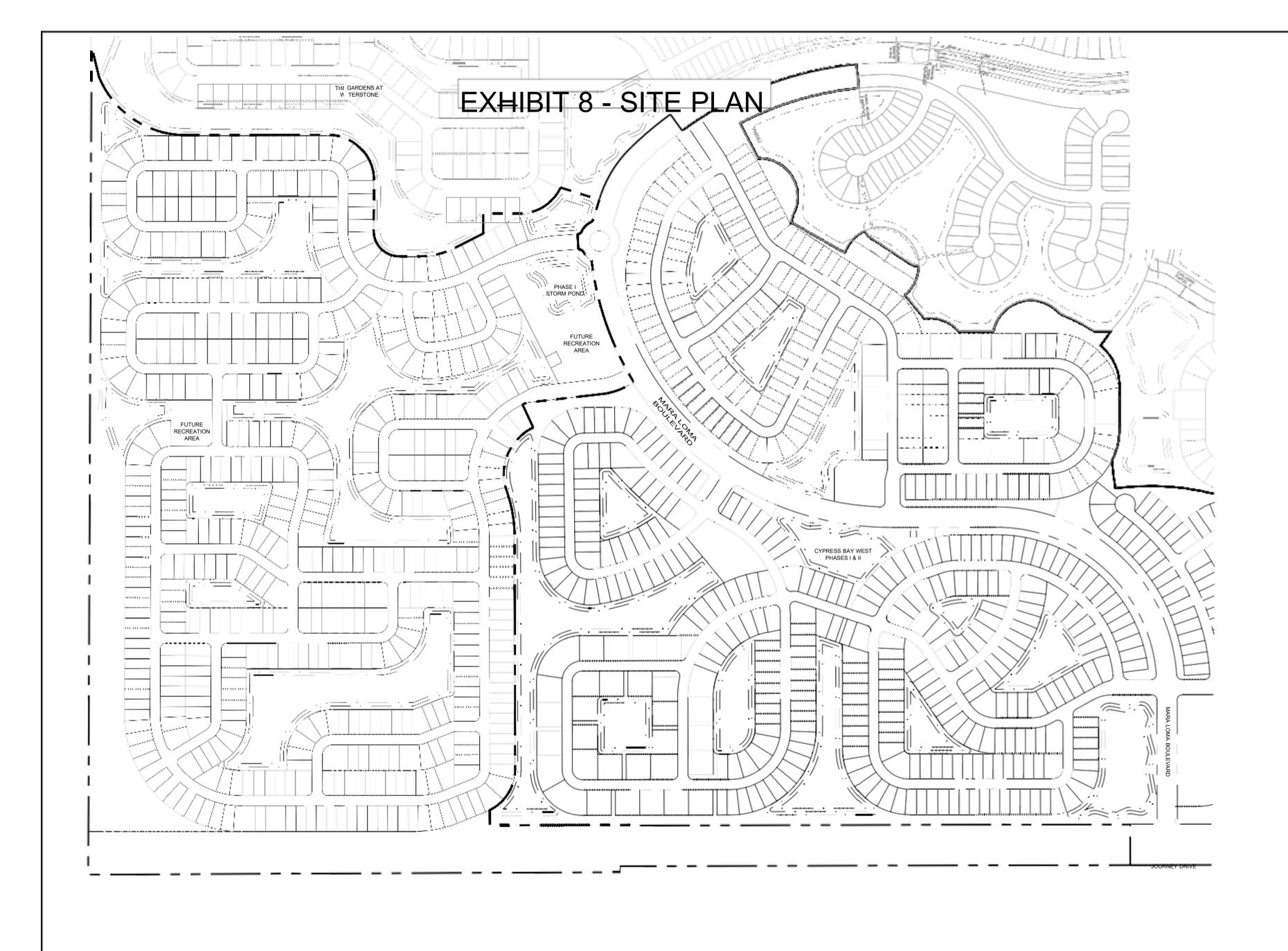
\*Costs not funded by bonds will be funded by the developer.

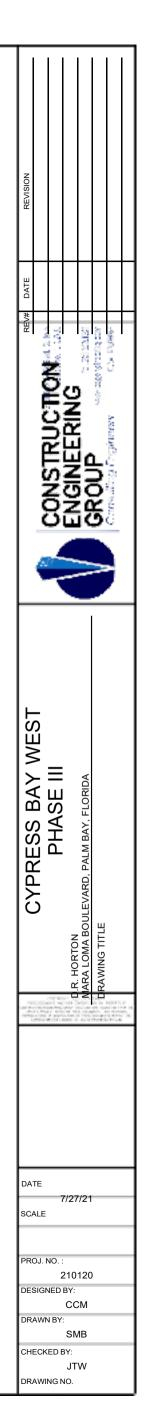
1. Roadway, landscape/hardscape/irrigation, and amenities improvements, if behind hard-gates, will not be part of the CIP.

2. The developer reserves the right to finance any of the improvements outlined above, and have such

improvements owned and maintained by a property owner's or homeowner's association (in which case such items would not be part of the CIP), the District or a third-party.

3. At the developer's option, a third-party, or an applicable property owner's or homeowner's association, may elect to maintain any District-owned improvements, subject to the terms of an agreement with the District.





# **CYPRESS BAY WEST** COMMUNITY DEVELOPMENT DISTRICT



# CYPRESS BAY WEST COMMUNITY DEVELOPMENT DISTRICT

Master Special Assessment Methodology Report

April 6, 2022



Provided by:

Wrathell, Hunt and Associates, LLC 2300 Glades Road, Suite 410W Boca Raton, FL 33431 Phone: 561-571-0010 Fax: 561-571-0013 Website: www.whhassociates.com

Cypress Bay West CDD Master Special Assessment Methodology Report\_v1.3

#### Table of Contents

1.0	Intro	duction	
	1.1	Purpose	1
	1.2	Scope of the Report	1
	1.3	Special Benefits and General Benefits	1
	1.4	Organization of the Report	2
2.0	Deve	elopment Program	
	2.1	Overview	2
	2.2	The Development Program	2
3.0	The	Capital Improvement Plan	
	3.1	Overview	
	3.2	Capital Improvement Plan	3
4.0	Fina	ncing Program	
	4.1	Overview	
	4.2	Types of Bonds Proposed	4
5.0		essment Methodology	
	5.1	Overview	
	5.2	Benefit Allocation	5
	5.3	Assigning Bond Assessments	
	5.4	Lienability Test: Special and Peculiar Benefit to the Property	
	5.5	Lienability Test: Reasonable and Fair Apportionment of the Duty t Pay	
	5.6	True-Up Mechanism	
	5.7	Preliminary Assessment Roll1	
	5.8	Additional Items Regarding Bond Assessment Imposition an Allocation1	d
6.0	ibbA	tional Stipulations	
0.0	6.1	Overview1	2
7.0	Арре	endix	
	Table	e 11	3
	Table	e 21	3
	Table	e 3 1	4
	Table	e 4 1	4
	Table	ə 5 1	5

#### 1.0 Introduction

#### 1.1 Purpose

This Master Special Assessment Methodology Report (the "Report") was developed to provide a master financing plan and a master special assessment methodology (the "Methodology") for the Cypress Bay West Community Development District (the "District"), located in the City of Palm Bay, Brevard County, Florida, as related to funding the costs of the acquisition and construction of public infrastructure improvements contemplated to be provided by the District.

#### **1.2** Scope of the Report

This Report presents projections for financing the District's public infrastructure improvements (the "Capital Improvement Plan") as described in the Engineer's Report of Dewberry Engineers, Inc. dated March 6, 2022 (the "Engineer's Report"), as well as describes the method for the allocation of special benefits and the apportionment of special assessment debt resulting from the provision and funding of the Capital Improvement Plan.

#### 1.3 Special Benefits and General Benefits

Public capital improvements undertaken and funded by the District as part of the Capital Improvement Plan create special and peculiar benefits, different in kind and degree than general benefits, for properties within its borders as well as general benefits to the public at large. However, as discussed within this Report, these general benefits are incidental in nature and are readily distinguishable from the special and peculiar benefits which accrue to property within the District. The District's Capital Improvement Plan enables properties within its boundaries to be developed.

There is no doubt that the general public, property owners, and property outside the District will benefit from the provision of the Capital Improvement Plan. However, these benefits are only incidental since the Capital Improvement Plan is designed solely to provide special benefits peculiar to property within the District. Properties outside the District are not directly served by the Capital Improvement Plan and do not depend upon the Capital Improvement Plan to obtain or to maintain their development entitlements. This fact alone clearly distinguishes the special benefits which District properties receive compared to those lying outside of the District's boundaries. The Capital Improvement Plan will provide public infrastructure improvements which are all necessary in order to make the lands within the District developable and saleable. The installation of such improvements will cause the value of the developable and saleable lands within the District to increase by more than the sum of the financed cost of the individual components of the Capital Improvement Plan. Even though the exact value of the benefits provided by the Capital Improvement Plan is hard to estimate at this point, it is without doubt greater than the costs associated with providing same.

#### **1.4** Organization of the Report

*Section Two* describes the development program as proposed by the Developer, as defined below.

*Section Three* provides a summary of the Capital Improvement Plan as determined by the District Engineer.

Section Four discusses the current financing program for the District.

*Section Five* discusses the special assessment methodology for the District.

#### 2.0 Development Program

#### 2.1 Overview

The District serves the Cypress Bay West development (the "Development" or "Cypress Bay West"), a master planned, residential development located in the City of Palm Bay, Brevard County, Florida, Florida. The land within the District consists of approximately 453.79 +/- acres and is located south of Mara Loma Boulevard, west of Babcock Street Southeast, and north of Davis Lane.

#### 2.2 The Development Program

The development of Cypress Bay West is anticipated to be conducted by Forestar (USA) Real Estate Group, Inc. or its associates (the "Developer"). Based upon the information provided by the Developer, the current development plan for the District envisions a total of 1,343 residential units developed in one or more phases, although development phasing, land use types and unit numbers may change throughout the development period. Table 1 in the *Appendix* illustrates the development plan for the District.

#### 3.0 The Capital Improvement Plan

#### 3.1 Overview

The public infrastructure costs to be funded by the District are described by the District Engineer in the Engineer's Report. Only public infrastructure that may qualify for bond financing by the District under Chapter 190, Florida Statutes and under the Internal Revenue Code of 1986, as amended, was included in these estimates.

#### 3.2 Capital Improvement Plan

The Capital Improvement Plan needed to serve the Development is projected to consist of roadway offsite improvements, stormwater management, water/sewer/reuse utilities, street lighting, undergrounding of electrical conduit, roadways, entry features/ hardscaping and parks/amenities/landscaping, all as set forth in more detail in the Engineer's Report.

All of the infrastructure included in the Capital Improvement Plan will comprise an interrelated system of improvements, which means that all of the improvements will serve the entire District and all improvements will be interrelated such that they will reinforce one another. At the time of this writing, the total costs of the Capital Improvement Plan, including the costs of land acquisition and professional services, as well as a contingency are estimated at \$50,655,101.20. Table 2 in the *Appendix* illustrates the specific components of the Capital Improvement Plan and their costs.

#### 4.0 Financing Program

#### 4.1 Overview

As noted above, the District is embarking on a program of capital improvements which will facilitate the development of lands within the District. Generally, construction of public improvements is either funded by the Developer and then acquired by the District or funded directly by the District. The choice of the exact mechanism for providing public infrastructure has not yet been made at the time of this writing, and the District may either acquire the public infrastructure from the Developer or construct it, or even partly acquire it and partly construct it.

Even though the actual financing plan may change, it is likely that in order to fully fund the costs of the Capital Improvement Plan as described in *Section 3.2* in one financing transaction consisting of long-term bonds, the District would have to issue approximately \$64,655,000 in par amount of special assessment bonds (the "Bonds").

Please note that the purpose of this Report is to allocate the benefit of the Capital Improvement Plan to the various land uses in the District and based on such benefit allocation to apportion the maximum debt necessary to fund the Capital Improvement Plan. The discussion of the structure and size of the indebtedness is based on various estimates and is subject to change.

#### 4.2 Types of Bonds Proposed

The proposed financing plan for the District provides for the issuance of the Bonds in the principal amount of \$64,655,000 in one or more Series with various maturities to finance Capital Improvement Plan costs at \$50,655,101.20. The Bonds as projected under this master financing plan would be structured to be amortized in 30 annual installments following a 24-month capitalized interest period. Interest payments on the Bonds would be made every May 1 and November 1, and principal payments on the Bonds would be made every May 1 or November 1.

In order to finance the improvement costs, the District would need to borrow more funds and incur indebtedness in the total amount of \$64,655,000. The difference is comprised of debt service reserve, capitalized interest, and costs of issuance, including the underwriter's discount. Preliminary sources and uses of funding for the Bonds are presented in Table 3 in the *Appendix*.

Please note that the structure of the Bonds as presented in this Report is preliminary and may change due to changes in the development program, market conditions, timing of infrastructure installation as well as for other reasons. The District maintains complete flexibility as to the structure of the Bonds and reserves the right to modify it as necessary.

#### 5.0 Assessment Methodology

#### 5.1 Overview

The issuance of the Bonds provides the District with funds necessary to construct/acquire the public infrastructure improvements which are part of the Capital Improvement Plan outlined in *Section 3.2* and described in more detail by the District Engineer in the Engineer's Report. These improvements lead to special and general benefits, with special benefits accruing to properties within the boundaries of the District. General benefits accrue to areas outside the District, but are only incidental in nature. The debt incurred in financing the public infrastructure improvements will be secured by assessing properties that derive special and peculiar benefits from the Capital Improvement Plan. All properties that receive special benefits from the Capital Improvement Plan will be assessed for their fair share of the debt issued in order to finance the Capital Improvement Plan.

#### 5.2 Benefit Allocation

The current development plan for the District envisions the development of a total of 1,343 residential units, although unit numbers and land use types may change throughout the development period.

The public infrastructure included in the Capital Improvement Plan will comprise an interrelated system of improvements, which means that all of the improvements will serve the entire District and such public improvements will be interrelated such that they will reinforce each other and their combined benefit will be greater than the sum of their individual benefits. All of the land uses within the District will benefit from each infrastructure improvement category, as the improvements provide basic infrastructure to all land within the District and benefit all land within the District as an integrated system of improvements.

As stated previously, the public infrastructure improvements included in the Capital Improvement Plan have a logical connection to the special and peculiar benefits received by the land within the District, as without such improvements, the development of the properties within the District would not be possible. Based upon the connection between the improvements and the special and peculiar benefits to the land within the District, the District can assign or allocate a portion of the District's debt through the imposition of non-ad valorem assessments, to the land receiving such special and peculiar benefits. Even though these special and peculiar benefits are real and ascertainable, the precise amount of the benefit cannot yet be calculated with mathematical certainty. However, such benefit is more valuable than the cost of, or the actual non-ad valorem assessment amount levied for, the improvement or debt allocated to the parcel of land.

This Report proposes to allocate the benefit associated with the Capital Improvement Plan to the different product types proposed to be developed within the District in proportion to their density of development and intensity of use of infrastructure as measured by a standard unit called an Equivalent Residential Unit ("ERU"). Table 4 in the *Appendix* illustrates the ERU weights that are proposed to be assigned to the product types contemplated to be developed within the District based on the densities of development and the intensities of use of infrastructure, total ERU counts for each product type, and the share of the benefit received by each product type.

The rationale behind the different ERU weights is supported by the fact that generally and on average products with smaller lot sizes will use and benefit from the improvements which are part of the Capital Improvement Plan less than products with larger lot sizes. For instance, generally and on average products with smaller lot sizes will produce less storm water runoff or may need less water/sewer capacity than products with larger lot sizes. Additionally, the value of the products with larger lot sizes is likely to appreciate by more in terms of dollars than that of the products with smaller lot sizes as a result of the implementation of the infrastructure improvements. As the exact amount of the benefit and appreciation is not possible to be calculated at this time, the use of ERU measures serves as a reasonable approximation of the relative amount of benefit received from the District's public infrastructure improvements that are part of the Capital Improvement Plan.

Table 5 in the *Appendix* presents the apportionment of the assessment associated with the Bonds (the "Bond Assessments") to the product types contemplated to be developed within the District in accordance with the ERU benefit allocation method presented in Table 4. Table 5 also presents the annual levels of the Bond Assessments annual debt service assessments per unit.

No Bond Assessments are allocated herein to the amenities or other common areas planned for the development. If owned by a homeowner's association, the amenities and common areas would be considered a common element for the exclusive benefit of property owners. Accordingly, any benefit to the amenities and common areas would directly to the benefit of all platted lots in the District. As such, no Bond Assessments will be assigned to the amenities and common areas. If the amenities are owned by the District, then they would be governmental property not subject to the Bond Assessments and would be open to the general public, subject to District rules and policies.

#### 5.3 Assigning Bond Assessments

As the land in the District is not yet platted for its intended final use and the precise location of the various product types by lot or parcel is unknown, the Bond Assessments will initially be levied on all of the land in the District on an equal pro-rata gross acre basis and thus the total bonded debt in the amount of \$64,655,000 will be preliminarily levied on approximately 453.79 +/- gross acres at a rate of \$142,477.80 per gross acre.

When the land is platted, the Bond Assessments will be allocated to each platted parcel on a first platted-first assigned basis based on the planned use for that platted parcel as reflected in Table 5 in the *Appendix*. Such allocation of Bond Assessments from unplatted gross acres to platted parcels will reduce the amount of Bond Assessments levied on unplatted gross acres within the District.

In the event unplatted land (the "Transferred Property") is sold to a third party not affiliated with the Developer, the Bond Assessments will be assigned to such Transferred Property at the time of the sale based on the maximum total number of ERUs assigned by the Developer to that Transferred Property, subject to review by the District's methodology consultant, to ensure that any such assignment is reasonable, supported by current development rights and plans, and otherwise consistent with this Report. The owner of the Transferred Property will be responsible for the total Bond Assessments applicable to the Transferred Property, regardless of the total number of ERUs ultimately actually platted. These total Bond Assessments are fixed to the Transferred Property at the time of the sale. If the Transferred Property is subsequently sub-divided into smaller parcels, the total Bond Assessments initially allocated to the Transferred Property will be re-allocated to the smaller parcels pursuant to the Methodology as described herein (i.e. equal assessment per acre until platting).

#### 5.4 Lienability Test: Special and Peculiar Benefit to the Property

As first discussed in *Section 1.3*, Special Benefits and General Benefits, improvements undertaken by the District create special and peculiar benefits to certain properties within the District. The

District's improvements benefit assessable properties within the District and accrue to all such assessable properties on an ERU basis.

Public infrastructure improvements undertaken by the District can be shown to be creating special and peculiar benefits to the property within the District. The special and peculiar benefits resulting from each improvement are:

- a. added use of the property;
- b. added enjoyment of the property;
- c. decreased insurance premiums; and
- d. increased marketability and value of the property.

The public infrastructure improvements which are part of the Capital Improvement Plan make the land in the District developable and saleable and when implemented jointly as parts of the Capital Improvement Plan, provide special and peculiar benefits which are greater than the benefits of any single category of improvements. These special and peculiar benefits are real and ascertainable, but not yet capable of being calculated and assessed in terms of numerical value; however, such benefits are more valuable than either the cost of, or the actual assessment levied for, the improvement or debt allocated to the parcel of land.

# 5.5 Lienability Test: Reasonable and Fair Apportionment of the Duty to Pay

A reasonable estimate of the proportion of special and peculiar benefits received by the various product types from the improvements is delineated in Table 4 (expressed as the ERU factors).

The apportionment of the assessments is fair and reasonable because it was conducted on the basis of consistent application of the Methodology described in *Section 5.2* across all assessable property within the District according to reasonable estimates of the Capital Improvement Plan.

Accordingly, no acre or parcel of property within the District will be liened for the payment of Bond Assessments more than the determined special benefit peculiar to that property.

#### 5.6 True-Up Mechanism

The Methodology described herein is based on conceptual information obtained from the Developer prior to construction. As development occurs it is possible that the number of ERUs may change. The mechanism for maintaining the Methodology over the changes is referred to as true-up.

This mechanism is to be utilized to ensure that the Bond Assessments on a per ERU basis never exceed the initially allocated assessment as contemplated in the adopted assessment Methodology. Bond Assessments per ERU preliminarily equal \$48,206.83 (\$64,655,000 in Bond Assessments divided by 1,341.20 ERUs) and may change based on the final bond sizing. If such changes occur, the Methodology is applied to the land based on the number of and type of units of a particular product type within each and every parcel as signified by the number of ERUs.

As the land in the District is platted, the Bond Assessments are assigned to platted parcels based on the figures in Table 5 in the *Appendix.* If as a result of platting and apportionment of the Bond Assessments to the platted parcels, the Bond Assessments per ERU for land that remains unplatted remain equal to \$48,206.83, then no true-up adjustment will be necessary.

If as a result of platting and apportionment of the Bond Assessments to the platted parcels the Bond Assessments per ERU for land that remains unplatted equal less than \$48,206.83 (for instance as a result of a larger number of units) then the per ERU Bond Assessments for all parcels within the District will be lowered if that state persists at the conclusion of platting of all land within the District.

If, in contrast, as a result of platting and apportionment of the Bond Assessments to the platted parcels, the Bond Assessments per ERU for land that remains unplatted equal more than \$48,206.83<sup>1</sup> (for instance as a result of a smaller number of units), taking into account any future development plans for the unplatted lands – in the District's sole discretion and to the extent such future development plans are feasible, consistent with existing entitlements and governmental requirements, and reasonably expected to be implemented, then the difference in Bond Assessments plus

<sup>&</sup>lt;sup>1</sup> For example, if the first platting includes 50 Single-Family 50' lots, which equates to a total allocation of \$2,410,341.49 in Bond Assessments, then the remaining unplatted land would be required to absorb 124 Townhomes, 992 Single-Family 50' and 177 Single-Family 60' lots, or \$62,244,658.51 in Bond Assessments. If the remaining unplatted land would only be able to absorb 124 Townhomes, 990 Single-Family 50' and 177 Single-Family 60' lots, or \$62,148,244.86 in Bond Assessments, then a true-up, payable by the owner of the unplatted land, would be due in the amount of \$96,413.66 in Bond Assessments plus applicable accrued interest to the extent described in this Section.

applicable accrued interest (to the extent described below in this Section) will be collected from the owner(s) of the property which platting caused the increase of assessment per ERU to occur, in accordance with the assessment resolution and/or a true-up agreement to be entered into between the District and the Developer, which will be binding on assignees.

The owner(s) of the property will be required to immediately remit to the Trustee for redemption a true-up payment equal to the difference between the actual Bond Assessments per ERU and \$48,206.83, multiplied by the actual number of ERUs plus accrued interest to the next succeeding interest payment date on the Bonds, unless such interest payment date occurs within 45 days of such true-up payment, in which case the accrued interest shall be paid to the following interest payment date (or such other time as set forth in the supplemental indenture for the applicable series of Bonds secured by the Bond Assessments).

In addition to platting of property within the District, any planned sale of an unplatted parcel to another builder or developer will cause the District to initiate a true-up test as described above to test whether the amount of the Bond Assessments per ERU for land that remains unplatted within the District remains equal to \$48,206.83. The test will be based upon the development rights as signified by the number of ERUs associated with such parcel that are transferred from seller to buyer. The District shall provide an estoppel or similar document to the buyer evidencing the amount of Bond Assessments transferred at sale.

In considering whether to require a true-up payment, the District shall consider any requests for a deferral of true-up. In order to obtain such a deferral, a landowner seeking such deferral must provide to the District the following: a) proof of the amount of entitlements remaining on the undeveloped lands, b) a revised overall development plan showing the number and type of units reasonably planned for the remainder of the development. c) evidence of allowable zoning conditions that would enable those entitlements to be placed in accordance with the revised development plan, and d) documentation prepared by a licensed engineer that shows the feasibility of implementing the proposed development plan. The District's decision whether to grant a deferral shall be in its reasonable discretion. Prior to any decision by the District not to impose a true-up payment, a supplemental methodology shall be produced demonstrating that there will be sufficient Bond Assessment to pay debt service on the applicable bonds and the District will conduct new proceedings under Chapter 170, Florida *Statutes* upon the advice of District Counsel. Any true-up payment shall become due and payable that tax year by the landowner of the lands subject to the proposed plat, shall be in addition to the regular Bond Assessments installment payable for such lands, and shall constitute part of the Bond Assessments liens imposed against the proposed plat property until paid.

All Bond Assessment levied run with the land, and such Bond Assessment liens include any true-up payment. The District will not release any liens on property for which true-up payments are due, until provision for such payment has been satisfactorily made. Further, upon the District's review of the final plat for the developable acres, any unallocated Bond Assessment shall become due and payable and must be paid prior to the District's approval of that plat. This true-up process applies for both plats and/or re-plats.

#### 5.7 Preliminary Assessment Roll

Based on the per gross acre assessment proposed in Section 5.2, the Bond Assessments of \$64,655,000 are proposed to be levied uniformly over the area described in Exhibit "A". Excluding any capitalized interest period, debt service assessments shall be paid in thirty (30) annual installments.

# 5.8 Additional Items Regarding Bond Assessments Imposition and Allocation

This master assessment allocation methodology is intended to establish, without the need for a further public hearing, the necessary benefit and fair and reasonable allocation findings for a master assessment lien, which may give rise to one or more individual assessment liens relating to individual bond issuances necessary to fund all or a portion of the project(s) referenced herein. All such liens shall be within the benefit limits established herein and using the allocation Methodology described herein, and shall be described in one or more supplemental reports.

As set forth in any supplemental report, and for any particular bond issuance, the land developer may opt to "buy down" the Bond Assessments on particular product types and/or lands using a contribution of cash, infrastructure or other consideration, and in order for Bond Assessments to reach certain target levels. Note that any "true-up," as described herein, may require a payment to satisfy "true-up" obligations as well as additional contributions to maintain such target assessment levels. Any amounts contributed by the developer to pay down Bond Assessments will not be eligible for "deferred costs," if any are provided for in connection with any particular bond issuance.

In the event that the Capital Improvement Plan is not completed, required contributions are not made, additional benefitted lands are added to the District and/or assessment area(s), or under certain other circumstances, the District may elect to reallocate the special assessments, and the District expressly reserves the right to do so, provided however that any such reallocation shall not be construed to relieve any party of contractual or other obligations to the District.

As noted herein, the Capital Improvement Plan functions as a system of improvements. Among other implications, this means that proceeds from any particular bond issuance can be used to fund improvements within any benefitted property within the District, regardless of where the Bond Assessments are levied, provided that Bond Assessments are fairly and reasonably allocated across all benefitted properties.

#### 6.0 Additional Stipulations

#### 6.1 Overview

Wrathell, Hunt and Associates, LLC was retained by the District to prepare a methodology to fairly allocate the special assessments related to the District's Capital Improvement Plan. Certain financing, development and engineering data was provided by members of District Staff and/or the Developer. The allocation methodology described herein was based on information provided by those professionals. Wrathell, Hunt and Associates, LLC makes no representations regarding said information beyond restatement of the factual information necessary for compilation of this Report. For additional information on the structure of any bonds and related items, please refer to the offering statement associated with any bonding transaction.

Wrathell, Hunt and Associates, LLC does not represent the District as a Municipal Advisor or Securities Broker nor is Wrathell, Hunt and Associates, LLC registered to provide such services as described in Section 15B of the Securities and Exchange Act of 1934, as amended. Similarly, Wrathell, Hunt and Associates, LLC does not provide the District with financial advisory services or offer investment advice in any form.

#### 7.0 Appendix

Table 1

# **Cypress Bay West**

### Community Development District

**Development Plan** 

Product Type	Number of Units
Townhomes	124
Single-Family 50'	1,042
Single-Family 60'	177_
Total	1,343

Table 2

## **Cypress Bay West**

#### **Community Development District**

**Capital Improvement Plan Costs** 

Improvement	Total Costs
Offsite Improvements	\$6,624,920.00
Stormwater Management	\$9,641,200.00
Utilities (Water/Sewer/Reuse)	\$11,057,480.00
Street Lighting	\$864,120.00
Undergrounding of Electrical Conduit	\$2,148,800.00
Roadway	\$8,641,200.00
Entry Features/Hardscaping	\$200,000.00
Parks/Amenities/Landscaping	\$2,686,000.00
Professional Services	\$4,186,372.00
Contingency	\$4,605,009.20
Total	\$50,655,101.20

Table 3

# **Cypress Bay West**

**Community Development District** 

#### Preliminary Sources and Uses of Funds

Sources	
Bond Proceeds:	
Par Amount	\$64,655,000.00
Total Sources	\$64,655,000.00
Uses	
Project Fund Deposits:	
Project Fund	\$50,655,101.20
Other Fund Deposits:	
Debt Service Reserve Fund	\$4,697,115.37
Capitalized Interest Fund	\$7,758,600.00
Delivery Date Expenses:	
Costs of Issuance	\$1,543,100.00
Rounding	\$1,083.43
Total Uses	\$64,655,000.00

Table 4

## **Cypress Bay West**

#### **Community Development District**

**Benefit Allocation** 

Product Type	Number of Units	ERU Weight	Total ERU
Townhomes	124	0.70	86.80
Single-Family 50'	1,042	1.00	1,042.00
Single-Family 60'	177	1.20	212.40
Total	1,343		1,341.20

Table 5

## **Cypress Bay West**

**Community Development District** 

Bond Assessments Apportionment

Product Type	Number of Units	Total Cost Allocation*	Total Bond Assessments Apportionment	Bond Assessments Apportionment per Unit	Annual Debt Service Payment per Unit**
Townhomes	124	\$3,278,305.09	\$4,184,352.82	\$33,744.78	\$2,608.00
Single-Family 50'	1,042	\$39,354,768.45	\$50,231,516.55	\$48,206.83	\$3,725.72
Single-Family 60'	177	\$8,022,027.66	\$10,239,130.63	\$57,848.20	\$4,470.86
Total	1,343	\$50,655,101.20	\$64,655,000.00		

\* Please note that cost allocations to units herein are based on the ERU benefit allocation illustrated in Table 4

\*\* Includes applicable costs of collection and early payment discounts

## Exhibit "A"

Bond Assessment in the total amount of \$64,655,000 will be levied on an equal pro-rata gross acre basis based on the area described below:

### LEGAL DESCRIPTION: CYPRESS BAY WEST PHASE 1

A PARCEL OF LAND BEING A PORTION OF SECTION 4. TOWNSHIP 30 SOUTH. RANGE 37 EAST. BREVARD COUNTY, FLORIDA, AND A PORTION OF LOT 32 AND LOT 33 OF SAN-SEBASTIAN FARMS, SECTION 5, TOWNSHIP 30 SOUTH, RANGE 37 EAST, ACCORDING TO THE PLAT THEREOF, AS RECORDED IN PLAT BOOK 6, PAGE 77, OF THE PUBLIC RECORDS OF BREVARD COUNTY, FLORIDA, BEING MORE PARTICULARLY DESCRIBED AS FOLLOWS: BEGINNING AT THE NORTHWEST CORNER OF TRACT "OS5" WATERSTONE PLAT ONE P.U.D., ACCORDING TO THE PLAT THEREOF, AS RECORDED IN PLAT BOOK 55, PAGES 37 THROUGH 57, OF THE PUBLIC RECORDS OF BREVARD COUNTY, FLORIDA; THENCE RUN S 05° 37' 16" E FOR A DISTANCE OF 120.00 FEET TO A POINT OF INTERSECTION WITH A NON-TANGENT CURVE, CONCAVE SOUTHEAST, HAVING A RADIUS OF 1620.00 FEET, AND WHOSE CHORD BEARS S 73° 32' 14" W FOR A DISTANCE OF 609.42 FEET, ALSO BEING THE NORTH LINE OF TRACT "OS8" OF SAID WATERSTONE PLAT ONE P.U.D.; THENCE RUN SOUTHWESTERLY ALONG THE ARC OF AFORESAID CURVE AND NORTH LINE, THROUGH A CENTRAL ANGLE OF 21° 40' 59", FOR A DISTANCE OF 613.07 FEET TO A POINT OF INTERSECTION WITH A NON-TANGENT LINE; THENCE RUN S 27° 18' 15" E ALONG THE WEST LINE OF AFOREMENTIONED TRACT "OS8" AND THE SOUTHERLY LINE OF TRACT "S.M.T. - 3A" OF WATERSTONE PLAT ONE REPLAT NO. 2, ACCORDING TO THE PLAT THEREOF, AS RECORDED IN PLAT BOOK 55, PAGES 86 THROUGH 95, OF THE PUBLIC RECORDS OF BREVARD COUNTY, FLORIDA, FOR A DISTANCE OF 194.24 FEET TO A POINT OF INTERSECTION WITH A NON-TANGENT CURVE, CONCAVE SOUTHWEST, HAVING A RADIUS OF 187.00 FEET. AND WHOSE CHORD BEARS S 33° 11' 40" E FOR A DISTANCE OF 321.47 FEET; THENCE RUN THE FOLLOWING (4) CURVES, COURSES AND DISTANCES ALONG THE SOUTHERLY LINE OF SAID TRACT "S.M.T. - 3A": THENCE SOUTHEASTERLY ALONG THE ARC OF SAID CURVE, THROUGH A CENTRAL ANGLE OF 118° 31' 49", FOR A DISTANCE OF 386.86 FEET TO A POINT OF REVERSE CURVATURE OF A CURVE, CONCAVE EAST, HAVING A RADIUS OF 100.00 FEET, AND WHOSE CHORD BEARS S 12° 24' 48" W FOR A DISTANCE OF 47.22 FEET; THENCE RUN SOUTHEASTERLY ALONG THE ARC OF SAID CURVE, THROUGH A CENTRAL ANGLE OF 27° 18' 52", FOR A DISTANCE OF 47.67 FEET TO A POINT OF INTERSECTION WITH A NON-TANGENT LINE: THENCE RUN S 60° 15' 06" E FOR A DISTANCE OF 300.74 FEET TO A POINT OF INTERSECTION WITH A NON-TANGENT CURVE, CONCAVE SOUTHEAST, HAVING A RADIUS OF 187.00 FEET, AND WHOSE CHORD BEARS N 42° 30' 07" E FOR A DISTANCE OF 146.19 FEET; THENCE RUN NORTHEASTERLY ALONG THE ARC OF SAID CURVE. THROUGH A CENTRAL ANGLE OF 46° 01' 04", FOR A DISTANCE OF 150.19 FEET TO THE SOUTH LINE OF TRACT "OS21" OF AFOREMENTIONED WATERSTONE PLAT ONE REPLAT NO. 2, ALSO BEING A POINT OF INTERSECTION WITH A NON-TANGENT LINE; THENCE RUN THE FOLLOWING (5) CURVES, COURSES AND DISTANCES ALONG THE SOUTHERLY LINE OF SAID TRACT "OS21"; RUN S 27° 22' 41" E FOR A DISTANCE OF 15.61 FEET TO A POINT OF CURVATURE OF A CURVE, CONCAVE NORTHEAST, HAVING A RADIUS OF 50.00 FEET, AND WHOSE CHORD BEARS S 42° 12' 41" E FOR A DISTANCE OF 25.60 FEET; THENCE RUN SOUTHEASTERLY ALONG THE ARC OF SAID CURVE, THROUGH A CENTRAL ANGLE OF 29° 40' 00", FOR A DISTANCE OF 25.89 FEET; THENCE RUN S 57° 02' 41" E FOR A DISTANCE OF 239.97 FEET TO A POINT OF CURVATURE OF A CURVE, CONCAVE NORTH, HAVING A RADIUS OF 50.00 FEET, AND WHOSE CHORD BEARS S 75° 28' 31" E FOR A DISTANCE OF 31.62 FEET; THENCE RUN SOUTHEASTERLY ALONG THE ARC OF SAID CURVE, THROUGH A CENTRAL ANGLE OF 36° 51' 40", FOR A DISTANCE OF 32.17 FEET TO A POINT OF INTERSECTION WITH A NON-TANGENT LINE; THENCE RUN N 86° 05' 39" E FOR A DISTANCE OF 8.19 FEET TO THE SOUTHERLY LINE OF AFOREMENTIONED TRACT "S.M.T. - 3A", ALSO BEING A POINT OF INTERSECTION WITH A NON-TANGENT CURVE. CONCAVE NORTHWEST. HAVING A RADIUS OF 187.00 FEET, AND WHOSE CHORD BEARS S 25° 18' 51" W FOR A DISTANCE OF 158.91 FEET; THENCE RUN THE FOLLOWING (9) CURVES, COURSES AND DISTANCES ALONG THE SOUTHERLY LINES OF SAID TRACT "S.M.T. - 3A"; RUN SOUTHEASTERLY ALONG THE ARC OF SAID CURVE, THROUGH A CENTRAL ANGLE OF 50° 17' 10", FOR A DISTANCE OF 164.12 FEET TO A POINT OF INTERSECTION WITH A NON-TANGENT LINE; THENCE RUN S 39° 32' 33" E FOR A DISTANCE OF 149.35 FEET TO A POINT OF INTERSECTION WITH A NON-TANGENT CURVE, CONCAVE SOUTHWEST, HAVING A RADIUS OF 187.00 FEET, AND WHOSE CHORD BEARS S 69° 10' 51" E FOR A DISTANCE OF 181.64 FEET; THENCE RUN SOUTHEASTERLY ALONG THE ARC OF SAID CURVE, THROUGH A CENTRAL ANGLE OF 58° 06' 50", FOR A DISTANCE OF 189.67 TO A POINT OF INTERSECTION WITH A NON-TANGENT LINE; THENCE RUN N 89° 53' 48" E FOR A DISTANCE OF 170.61 FEET TO A POINT OF INTERSECTION WITH A NON-TANGENT CURVE. CONCAVE SOUTHEAST, HAVING A RADIUS OF 187.00 FEET, AND WHOSE CHORD BEARS N 72° 37' 12" E FOR A DISTANCE OF 330.66 FEET; THENCE RUN NORTHEASTERLY ALONG THE ARC OF SAID CURVE, THROUGH A CENTRAL ANGLE OF 124° 17' 20", FOR A DISTANCE OF 405.65 FEET TO A POINT OF REVERSE CURVATURE OF A CURVE, CONCAVE NORTHEAST, HAVING A RADIUS OF 100.00 FEET, AND WHOSE CHORD BEARS S 57° 05' 56" E FOR A DISTANCE OF 41.12 FEET; THENCE RUN SOUTHEASTERLY ALONG THE ARC OF SAID CURVE, THROUGH A CENTRAL ANGLE OF 23° 43' 35", FOR A DISTANCE OF 41.41 FEET TO A POINT OF REVERSE CURVATURE OF A CURVE, CONCAVE SOUTHWEST, HAVING A RADIUS OF 655.00 FEET, AND WHOSE CHORD BEARS S 64° 22' 13" E FOR A DISTANCE OF 104.87 FEET; THENCE RUN SOUTHEASTERLY ALONG THE ARC OF SAID CURVE, THROUGH A CENTRAL ANGLE OF 09° 11' 00", FOR A DISTANCE OF 104.98 FEET TO A POINT OF TANGENCY; THENCE RUN S 59° 46' 43" E FOR A DISTANCE OF 59.96 FEET; THENCE RUN N 89° 53' 48" E FOR A DISTANCE OF 80.12 FEET TO THE SOUTHEAST CORNER OF SAID TRACT "S.M.T. - 3A"; THENCE RUN S 34° 43' 01" W, DEPARTING THE AFOREMENTIONED SOUTHERLY LINE, FOR A DISTANCE OF 84.77 FEET TO A POINT OF INTERSECTION WITH A NON-TANGENT CURVE, CONCAVE SOUTHWEST, HAVING A RADIUS OF 260.00 FEET, AND WHOSE CHORD BEARS S 25° 02' 28" E FOR A DISTANCE OF 220.10 FEET: THENCE RUN SOUTHEASTERLY ALONG THE ARC OF SAID CURVE, THROUGH A CENTRAL ANGLE OF 50° 04' 55", FOR A DISTANCE OF 227.26 FEET TO A POINT OF TANGENCY; THENCE RUN S 00° 00' 00" E FOR A DISTANCE OF 233.48 FEET TO A POINT OF CURVATURE OF A CURVE, CONCAVE NORTHWEST, HAVING A RADIUS OF 260.00 FEET, AND WHOSE CHORD BEARS S 15° 41' 10" W FOR A DISTANCE OF 140.59 FEET: THENCE RUN SOUTHWESTERLY ALONG THE ARC OF SAID CURVE, THROUGH A CENTRAL ANGLE OF 31° 22' 20", FOR A DISTANCE OF 142.36 FEET TO A POINT OF TANGENCY; THENCE RUN S 31° 22' 20" W FOR A DISTANCE OF 23.26 FEET TO A POINT OF CURVATURE OF A CURVE, CONCAVE NORTHWEST, HAVING A RADIUS OF 350.00 FEET, AND WHOSE CHORD BEARS S 55° 46' 05" W FOR A DISTANCE OF 289.13 FEET; THENCE RUN SOUTHWESTERLY ALONG THE ARC OF SAID CURVE, THROUGH A CENTRAL ANGLE OF 48° 47' 30", FOR A DISTANCE OF 298.05 FEET TO A POINT OF INTERSECTION WITH A NON-TANGENT LINE; THENCE RUN S 18° 45' 07" W FOR A DISTANCE OF 95.37 FEET TO A POINT OF INTERSECTION WITH A NON-TANGENT CURVE, CONCAVE SOUTHWEST, HAVING A RADIUS OF 887.50 FEET, AND WHOSE CHORD BEARS N 80° 41' 08" W FOR A DISTANCE OF 291.04 FEET; THENCE RUN NORTHWESTERLY ALONG THE ARC OF SAID CURVE, THROUGH A CENTRAL ANGLE OF 18° 52' 29", FOR A DISTANCE OF 292.36 FEET TO A POINT OF TANGENCY; THENCE RUN S 89° 52' 38" W FOR A DISTANCE OF 320.27 FEET; THENCE RUN S 00° 07' 22" E FOR A DISTANCE OF 156.73 FEET TO A POINT OF INTERSECTION WITH A NON-TANGENT CURVE, CONCAVE SOUTHEAST, HAVING A RADIUS OF 425.00 FEET, AND WHOSE CHORD BEARS S 71° 25' 40" W FOR A DISTANCE OF 17.04 FEET; THENCE RUN SOUTHWESTERLY ALONG THE ARC OF SAID CURVE, THROUGH A CENTRAL ANGLE OF 02° 17' 48", FOR A DISTANCE OF 17.04 FEET TO A POINT OF TANGENCY; THENCE RUN S 70° 16' 46" W FOR A DISTANCE OF 73.63 FEET TO A POINT OF CURVATURE OF A CURVE, CONCAVE SOUTHEAST, HAVING A RADIUS OF 450.00 FEET, AND WHOSE CHORD BEARS S 62° 19' 26" W FOR A DISTANCE OF 124.56 FEET; THENCE RUN SOUTHWESTERLY ALONG THE ARC OF SAID CURVE, THROUGH A CENTRAL ANGLE OF 15° 54' 40". FOR A DISTANCE OF 124.97 FEET TO A POINT OF COMPOUND CURVATURE OF A CURVE, CONCAVE SOUTHEAST, HAVING A RADIUS OF 575.00 FEET, AND WHOSE CHORD BEARS S 44° 10' 21" W FOR A DISTANCE OF 203.57 FEET; THENCE RUN SOUTHWESTERLY ALONG THE ARC OF SAID CURVE, THROUGH A CENTRAL ANGLE OF 20° 23' 31", FOR A DISTANCE OF 204.65 FEET TO A POINT OF INTERSECTION WITH A NON-TANGENT LINE: THENCE RUN N 71° 08' 43" W FOR A DISTANCE OF 277.37 FEET TO A POINT OF CURVATURE OF A CURVE, CONCAVE SOUTHWEST, HAVING A RADIUS OF 225.00 FEET, AND WHOSE CHORD BEARS N 73° 08' 02" W FOR A DISTANCE OF 15.62 FEET; THENCE RUN NORTHWESTERLY ALONG THE ARC OF SAID CURVE, THROUGH A CENTRAL ANGLE OF 03° 58' 38", FOR A DISTANCE OF 15.62 FEET TO A POINT OF INTERSECTION WITH A NON-TANGENT CURVE, CONCAVE SOUTHWEST, HAVING A RADIUS OF 675.00 FEET, AND WHOSE CHORD BEARS N 34° 36' 29" W FOR A DISTANCE OF 295.95 FEET; THENCE RUN NORTHWESTERLY ALONG THE ARC OF SAID CURVE, THROUGH A CENTRAL ANGLE OF 25° 19' 37", FOR A DISTANCE OF 298.38 FEET TO A POINT OF INTERSECTION WITH A NON-TANGENT LINE; THENCE RUN N 22° 10' 15" E FOR A DISTANCE OF 67.68 FEET TO A POINT OF INTERSECTION WITH A NON-TANGENT CURVE, CONCAVE NORTHEAST, HAVING A RADIUS OF 1487.50 FEET, AND WHOSE CHORD BEARS N 37° 24' 41" W FOR A DISTANCE OF 1506.24 FEET; THENCE RUN NORTHWESTERLY ALONG THE ARC OF SAID CURVE, THROUGH A CENTRAL ANGLE OF 60° 50' 08", FOR A DISTANCE OF 1579.40 FEET TO A POINT OF REVERSE CURVATURE OF A CURVE, CONCAVE SOUTHWEST, HAVING A RADIUS OF 25.00 FEET, AND WHOSE CHORD BEARS N 32° 42' 19" W FOR A DISTANCE OF 21.69 FEET; THENCE RUN NORTHWESTERLY ALONG THE ARC OF SAID CURVE, THROUGH A CENTRAL ANGLE OF 51° 25'', FOR A DISTANCE OF 22.44 FEET TO A POINT OF REVERSE CURVATURE OF A CURVE, CONCAVE NORTHEAST, HAVING A RADIUS OF 100.00 FEET, AND WHOSE CHORD BEARS N 46° 08' 46" W FOR A DISTANCE OF 42.51 FEET; THENCE RUN NORTHWESTERLY ALONG THE ARC OF SAID CURVE, THROUGH A CENTRAL ANGLE OF 24° 32' 31", FOR A DISTANCE OF 42.83 FEET TO A POINT OF REVERSE CURVATURE OF A CURVE, CONCAVE SOUTHWEST, HAVING A RADIUS OF 25.00 FEET, AND WHOSE CHORD BEARS N 63° 52' 31" W FOR A DISTANCE OF 25.00 FEET; THENCE RUN NORTHWESTERLY ALONG THE ARC OF SAID CURVE. THROUGH A CENTRAL ANGLE OF 60° 00' 00". FOR A DISTANCE OF 26.18 FEET TO A POINT OF INTERSECTION WITH A NON-TANGENT LINE; THENCE RUN N 03° 52' 31" W FOR A DISTANCE OF 75.00 FEET TO A POINT OF INTERSECTION WITH A NON-TANGENT CURVE, CONCAVE NORTHWEST, HAVING A RADIUS OF 25.00 FEET, AND WHOSE CHORD BEARS N 56° 07' 29" E FOR A DISTANCE OF 25.00 FEET: THENCE RUN NORTHEASTERLY ALONG THE ARC OF SAID CURVE, THROUGH A CENTRAL ANGLE OF 60° 00' 00", FOR A DISTANCE OF 26.18 FEET TO A POINT OF REVERSE CURVATURE OF A CURVE, CONCAVE SOUTHEAST, HAVING A RADIUS OF 100.00 FEET, AND WHOSE CHORD BEARS N 44° 35' 34" E FOR A DISTANCE OF 63.35 FEET; THENCE RUN NORTHEASTERLY ALONG THE ARC OF SAID CURVE, THROUGH A CENTRAL ANGLE OF 36° 56' 09", FOR A DISTANCE OF 64.47 FEET TO A POINT OF REVERSE CURVATURE CURVE, CONCAVE NORTHWEST, HAVING A RADIUS OF 25.00 FEET, AND WHOSE CHORD BEARS N 40° 16' 27" E FOR A DISTANCE OF 19.36 FEET; THENCE RUN NORTHEASTERLY ALONG THE ARC OF SAID CURVE, THROUGH A CENTRAL ANGLE OF 45° 34' 23", FOR A DISTANCE OF 19.88 FEET TO A POINT OF TANGENCY; THENCE RUN N 17° 29' 16" E FOR A DISTANCE OF 111.32 FEET TO A POINT OF CURVATURE OF A CURVE, CONCAVE SOUTHEAST, HAVING A RADIUS OF 600.00 FEET, AND WHOSE CHORD BEARS N 31° 45' 36" E FOR A DISTANCE OF 295.84 FEET; THENCE RUN NORTHEASTERLY ALONG THE ARC OF SAID CURVE, THROUGH A CENTRAL ANGLE OF 28° 32' 41", FOR A DISTANCE OF 295.84 FEET TO A POINT OF COMPOUND CURVATURE OF A CURVE, CONCAVE SOUTHEAST, HAVING A RADIUS OF 1840.00 FEET, AND WHOSE CHORD BEARS N 49° 56' 45" E FOR A DISTANCE OF 251.15 FEET; THENCE RUN NORTHEASTERLY ALONG THE ARC OF SAID CURVE, THROUGH A CENTRAL ANGLE OF 07° 49' 36", FOR A DISTANCE OF 251.35 FEET TO A POINT OF INTERSECTION WITH A NON-TANGENT LINE; THENCE RUN S 36° 08' 27" E FOR A DISTANCE OF 100.00 FEET TO A POINT OF INTERSECTION WITH A NON-TANGENT CURVE, CONCAVE SOUTHEAST, HAVING A RADIUS OF 1740.00 FEET, AND WHOSE CHORD BEARS N 69°

07' 06" E FOR A DISTANCE OF 915.92 FEET; THENCE RUN NORTHEASTERLY ALONG THE ARC OF SAID CURVE, THROUGH A CENTRAL ANGLE OF 30° 31' 10", FOR A DISTANCE OF 926.84 FEET TO THE POINT OF BEGINNING; CONTAINING 77.844 ACRES, MORE OR LESS.

LEGAL DESCRIPTION: CYPRESS BAY WEST PHASE 2

A PARCEL OF LAND BEING A PORTION OF SECTIONS 3 AND 4, TOWNSHIP 30 SOUTH, RANGE 37 EAST, BREVARD COUNTY, FLORIDA, AND A PORTION OF LOT 33, LOT 34, LOT 63 AND LOT 64 OF SAN-SEBASTIAN FARMS. SECTION 5. TOWNSHIP 30 SOUTH. RANGE 37 EAST. ACCORDING TO THE PLAT THEREOF, AS RECORDED IN PLAT BOOK 6, PAGE 77, OF THE PUBLIC RECORDS OF BREVARD COUNTY, FLORIDA, BEING MORE PARTICULARLY DESCRIBED AS FOLLOWS: COMMENCE AT THE SOUTHEAST CORNER OF SAID SECTION 4; THENCE RUN N 01° 11' 38" W ALONG THE EAST LINE OF SAID SECTION 4 FOR A DISTANCE OF 7.46 FEET TO A POINT ON THE EAST LINE OF SAID SECTION 4: THENCE RUN N 89° 52' 37" E FOR A DISTANCE OF 129.17 FEET TO THE WEST RIGHT OF WAY LINE OF BABCOCK STREET (A 100 FOOT WIDE RIGHT OF WAY); THENCE RUN N 00° 45' 16" E ALONG SAID WEST RIGHT OF WAY LINE FOR A DISTANCE OF 291.62 FEET TO THE POINT OF BEGINNING OF THE HEREIN DESCRIBED PARCEL; THENCE RUN N 89° 42' 39" W FOR A DISTANCE OF 1214.31 FEET TO A POINT OF CURVATURE OF A CURVE, CONCAVE SOUTHEAST, HAVING A RADIUS OF 1000.00 FEET, AND WHOSE CHORD BEARS S 78° 39' 00" W FOR A DISTANCE OF 403.49 FEET; THENCE RUN SOUTHWESTERLY ALONG THE ARC OF SAID CURVE, THROUGH A CENTRAL ANGLE OF 23° 16' 41", FOR A DISTANCE OF 406.28 FEET TO A POINT OF TANGENCY; THENCE RUN S 67° 00' 40" W FOR A DISTANCE OF 328.03 FEET TO A POINT OF CURVATURE OF A CURVE, CONCAVE NORTHWEST, HAVING A RADIUS OF 1200.00 FEET, AND WHOSE CHORD BEARS S 78° 26' 39" W FOR A DISTANCE OF 475.74 FEET; THENCE RUN SOUTHWESTERLY ALONG THE ARC OF SAID CURVE, THROUGH A CENTRAL ANGLE OF 22° 51' 58". FOR A DISTANCE OF 478.91 FEET TO A POINT OF TANGENCY. ALSO BEING THE SOUTH LINE OF PARCEL B, AS DESCRIBED IN OFFICIAL RECORDS BOOK 3480, PAGE 685, OF THE PUBLIC RECORDS OF BREVARD COUNTY, FLORIDA; THENCE RUN S 89° 52' 38" W ALONG THE SOUTH LINE OF SAID PARCEL B FOR A DISTANCE OF 588.09 FEET: THENCE RUN N 00° 07' 22" W FOR A DISTANCE OF 200.00 FEET: THENCE RUN S 89° 52' 38" W FOR A DISTANCE OF 3155.67 FEET: THENCE RUN N 00° 07' 22" W FOR A DISTANCE OF 74.96 FEET TO A POINT OF INTERSECTION WITH A NON-TANGENT CURVE, CONCAVE NORTHWEST, HAVING A RADIUS OF 225.00 FEET AND WHOSE CHORD BEARS N 31° 44' 37" E FOR A DISTANCE OF 237.57 FEET; THENCE RUN NORTHEASTERLY ALONG THE ARC OF SAID CURVE, THROUGH A CENTRAL ANGLE OF 63° 43' 57", FOR A DISTANCE OF 250.28 FEET TO A POINT OF TANGENCY; THENCE RUN N 00° 07' 22" W FOR A DISTANCE OF 1143.70 FEET TO A POINT OF CURVATURE OF A CURVE, CONCAVE SOUTHWEST, HAVING A RADIUS OF 675.00 FEET, AND WHOSE CHORD BEARS N 09° 50' 34" W FOR A DISTANCE OF 227.92 FEET; THENCE RUN NORTHWESTERLY ALONG THE ARC OF SAID CURVE, THROUGH A CENTRAL ANGLE OF 19° 26' 23", FOR A DISTANCE OF 229.02 FEET TO A POINT OF REVERSE CURVATURE OF A CURVE, CONCAVE SOUTHEAST, HAVING A RADIUS OF 250.00 FEET AND WHOSE CHORD BEARS N 22° 47' 04" E FOR A DISTANCE OF 336.81 FEET; THENCE RUN NORTHEASTERLY ALONG THE ARC OF SAID CURVE, THROUGH A CENTRAL ANGLE OF 84° 41' 39", FOR A DISTANCE OF 369.55 FEET TO A POINT OF INTERSECTION WITH A NON-TANGENT LINE; THENCE RUN N 24° 52' 07" W FOR A DISTANCE OF 125.00 FEET; THENCE RUN N 65° 07' 53" E FOR A DISTANCE OF 20.65 FEET; THENCE RUN N 83° 26' 35" E FOR A DISTANCE OF 377.34 FEET TO A POINT OF CURVATURE OF A CURVE, CONCAVE NORTHWEST, HAVING A RADIUS OF 325.00 FEET, AND WHOSE CHORD BEARS N 71° 43' 01" E FOR A DISTANCE OF 132.10 FEET; THENCE RUN NORTHEASTERLY ALONG THE ARC OF SAID CURVE, THROUGH A CENTRAL ANGLE OF 23° 27' 08", FOR A DISTANCE OF 133.03 FEET TO A POINT OF TANGENCY; THENCE RUN N 59° 59' 27" E FOR A DISTANCE OF 33.34 FEET TO A POINT OF INTERSECTION WITH A NON-TANGENT CURVE, CONCAVE NORTHEAST, HAVING A RADIUS OF 1487.50 FEET, AND WHOSE CHORD BEARS S 49° 38' 29" E FOR A DISTANCE OF 928.59 FEET; THENCE RUN SOUTHEASTERLY ALONG THE ARC OF SAID CURVE, THROUGH A CENTRAL ANGLE OF 36° 22' 31", FOR A DISTANCE OF 944.37 FEET TO A POINT OF INTERSECTION WITH A NON-TANGENT LINE: THENCE RUN S 22° 10' 15" W FOR A DISTANCE OF 67.68 FEET TO A POINT OF INTERSECTION WITH A NON-TANGENT CURVE, CONCAVE SOUTHWEST, HAVING A RADIUS OF 675.00 FEET, AND WHOSE CHORD BEARS S 34° 36' 29" E FOR A DISTANCE OF 295.95 FEET; THENCE RUN SOUTHEASTERLY ALONG THE ARC OF SAID CURVE. THROUGH A CENTRAL ANGLE OF 25° 19' 37", FOR A DISTANCE OF 298.38 FEET TO A POINT OF INTERSECTION WITH A NON-TANGENT CURVE, CONCAVE SOUTHWEST, HAVING A RADIUS OF 225.00 FEET, AND WHOSE CHORD BEARS S 73° 08' 02" E FOR A DISTANCE OF 15.62 FEET; THENCE RUN SOUTHEASTERLY ALONG THE ARC OF SAID CURVE, THROUGH A CENTRAL ANGLE OF 03° 58' 38", FOR A DISTANCE OF 15.62 FEET TO A POINT OF TANGENCY; THENCE RUN S 71° 08' 43" E FOR A DISTANCE OF 277.37 FEET TO A POINT OF INTERSECTION WITH A NON-TANGENT CURVE, CONCAVE SOUTHEAST, HAVING A RADIUS OF 575.00 FEET, AND WHOSE CHORD BEARS N 44° 10' 21" E FOR A DISTANCE OF 203.57 FEET: THENCE RUN NORTHEASTERLY ALONG THE ARC OF SAID CURVE, THROUGH A CENTRAL ANGLE OF 20° 23' 31", FOR A DISTANCE OF 204.65 FEET TO A POINT OF COMPOUND CURVATURE OF A CURVE, CONCAVE SOUTHEAST, HAVING A RADIUS OF 450.00 FEET, AND WHOSE CHORD BEARS N 62° 19' 26" E FOR A DISTANCE OF 124.56 FEET; THENCE RUN NORTHEASTERLY ALONG THE ARC OF SAID CURVE, THROUGH A CENTRAL ANGLE OF 15° 54' 40", FOR A DISTANCE OF 124.97 FEET TO A POINT OF TANGENCY; THENCE RUN N 70° 16' 46" E FOR A DISTANCE OF 73.63 FEET TO A POINT OF CURVATURE OF A CURVE, CONCAVE SOUTHEAST, HAVING A RADIUS OF 425.00 FEET, AND WHOSE CHORD BEARS N 71° 25' 40" E FOR A DISTANCE OF 17.04 FEET; THENCE RUN NORTHEASTERLY ALONG THE ARC OF SAID CURVE, THROUGH A CENTRAL ANGLE OF 02° 17' 48". FOR A DISTANCE OF 17.04 FEET TO A POINT OF INTERSECTION WITH A NON-TANGENT LINE: THENCE RUN N 00° 07' 22" W FOR A DISTANCE OF 156.73 FEET; THENCE RUN N 89° 52' 38" E FOR A DISTANCE OF 320.27 FEET TO A POINT OF CURVATURE OF A CURVE, CONCAVE SOUTHWEST, HAVING A RADIUS OF 887.50 FEET, AND WHOSE CHORD BEARS S 80° 41' 08" E FOR A DISTANCE OF 291.04 FEET; THENCE RUN SOUTHEASTERLY ALONG THE ARC OF SAID CURVE, THROUGH A CENTRAL ANGLE OF 18° 52' 29", FOR A DISTANCE OF 292.36 FEET TO A POINT OF INTERSECTION WITH A NON-TANGENT LINE: THENCE RUN N 18° 45' 07" E FOR A DISTANCE OF 95.37 FEET TO A POINT OF INTERSECTION WITH A NON-TANGENT CURVE, CONCAVE NORTHWEST, HAVING A RADIUS OF 350.00 FEET, AND WHOSE CHORD BEARS N 55° 46' 05" E FOR A DISTANCE OF 289.13 FEET; THENCE RUN NORTHEASTERLY ALONG THE ARC OF SAID CURVE, THROUGH A CENTRAL ANGLE OF 48° 47' 30". FOR A DISTANCE OF 298.05 FEET TO A POINT OF TANGENCY: THENCE RUN N 31° 22' 20" E FOR A DISTANCE OF 23.26 FEET; THENCE RUN S 06° 50' 39" E FOR A DISTANCE OF 133.29 FEET TO A POINT OF INTERSECTION WITH A NON-TANGENT CURVE, CONCAVE SOUTHWEST, HAVING A RADIUS OF 1280.00 FEET, AND WHOSE CHORD BEARS S 81° 26' 45" E FOR A DISTANCE OF 720.14 FEET; THENCE RUN SOUTHEASTERLY ALONG THE ARC OF SAID CURVE, THROUGH A CENTRAL ANGLE OF 32° 40' 34", FOR A DISTANCE OF 729.99 FEET TO A POINT OF COMPOUND CURVATURE OF A CURVE, CONCAVE SOUTHWEST, HAVING A RADIUS OF 480.00 FEET, AND WHOSE CHORD BEARS S 55° 58' 25" E FOR A DISTANCE OF 152.40 FEET; THENCE RUN SOUTHEASTERLY ALONG THE ARC OF SAID CURVE, THROUGH A CENTRAL ANGLE OF 18° 16' 06", FOR A DISTANCE OF 153.04 FEET TO A POINT OF TANGENCY; THENCE RUN S 46° 50' 22" E FOR A DISTANCE OF 174.47 FEET TO A POINT OF CURVATURE OF A CURVE, CONCAVE NORTHEAST, HAVING A RADIUS OF 1000.00 FEET, AND WHOSE CHORD BEARS S 53° 30' 50" E FOR A DISTANCE OF 232.46 FEET; THENCE RUN SOUTHEASTERLY ALONG THE ARC OF SAID CURVE, THROUGH A CENTRAL ANGLE OF 13° 20' 57", FOR A DISTANCE OF 232.99 FEET TO A POINT OF TANGENCY; THENCE RUN S 60° 11' 18" E FOR A DISTANCE OF 191.82 FEET TO A POINT OF CURVATURE OF A CURVE, CONCAVE NORTHWEST, HAVING A RADIUS OF 25.00 FEET, AND WHOSE CHORD BEARS N 74° 48' 42" E FOR A DISTANCE OF 35.36 FEET: THENCE RUN NORTHEASTERLY ALONG THE ARC OF SAID CURVE, THROUGH A CENTRAL ANGLE OF 90° 00' 00", FOR A DISTANCE OF 39.27 FEET TO A POINT OF TANGENCY; THENCE RUN N 29° 48' 42" E FOR A DISTANCE OF 126.82 FEET TO A POINT OF CURVATURE OF A CURVE, CONCAVE SOUTHEAST, HAVING A RADIUS OF 680.00 FEET, AND WHOSE CHORD BEARS N 53° 54' 19" E FOR A DISTANCE OF 555.19 FEET; THENCE RUN NORTHEASTERLY ALONG THE ARC OF SAID CURVE, THROUGH A CENTRAL ANGLE OF 48° 11' 15", FOR A DISTANCE OF 571.90 FEET TO A POINT OF INTERSECTION WITH A NON-TANGENT LINE; THENCE RUN S 00° 01' 02" W FOR A DISTANCE OF 1252.63 FEET; THENCE RUN S 89° 42' 39" E FOR A DISTANCE OF 1181.14 FEET; THENCE S 00° 45' 16" W A DISTANCE OF 200.01 FEET TO THE POINT OF BEGINNING; CONTAINING 185.669 ACRES, MORE OR LESS.

LEGAL DESCRIPTION: CYPRESS BAY WEST PHASE 3

A PARCEL OF LAND BEING A PORTION OF SECTION 4, TOWNSHIP 30 SOUTH, RANGE 37 EAST, BREVARD COUNTY, FLORIDA, AND A PORTION OF LOT 8, LOT 25 THROUGH LOT 34, ALL OF LOT 35 THROUGH LOT 39, A PORTION OF LOT 40 AND A PORTION OF LOT 57 THROUGH LOT 64 OF SAN-SEBASTIAN FARMS, SECTION 5, TOWNSHIP 30 SOUTH, RANGE 37 EAST, ACCORDING TO THE PLAT THEREOF, AS RECORDED IN PLAT BOOK 6, PAGE 77, OF THE PUBLIC RECORDS OF BREVARD COUNTY, FLORIDA, BEING MORE PARTICULARLY DESCRIBED AS FOLLOWS: COMMENCE AT THE SOUTHEAST CORNER OF SECTION 5, TOWNSHIP 30 SOUTH, RANGE 37 EAST, BREVARD COUNTY, FLORIDA; THENCE RUN N 00° 12' 44" E ALONG THE EAST LINE OF SAID SECTION 5 FOR A DISTANCE OF 98.91 FEET TO THE POINT OF BEGINNING OF THE HEREIN DESCRIBED PARCEL; THENCE RUN S 89° 44' 18" W ALONG THE APPROXIMATE CENTERLINE OF A DITCH FOR A DISTANCE OF 2617.10 FEET; THENCE RUN N 00° 13' 32" E FOR A DISTANCE OF 4069.14 FEET; THENCE RUN S 13° 40' 29" E FOR A DISTANCE OF 150.76 FEET TO A POINT OF INTERSECTION WITH A NON-TANGENT CURVE, CONCAVE NORTHEAST, HAVING A RADIUS OF 461.27 FEET, AND WHOSE CHORD BEARS S 56° 07' 45" E FOR A DISTANCE OF 515.79 FEET; THENCE RUN SOUTHEASTERLY ALONG THE ARC OF SAID CURVE, THROUGH A CENTRAL ANGLE OF 67° 59' 16", FOR A DISTANCE OF 547.34 FEET TO A POINT OF TANGENCY; THENCE RUN N 89° 52' 37" E FOR A DISTANCE OF 700.04 FEET TO A POINT OF CURVATURE OF A CURVE, CONCAVE SOUTHWEST, HAVING A RADIUS OF 225.00 FEET, AND WHOSE CHORD BEARS S 44° 49' 10" E FOR A DISTANCE OF 319.88 FEET: THENCE RUN SOUTHEASTERLY ALONG THE ARC OF SAID CURVE. THROUGH A CENTRAL ANGLE OF 90° 36' 27", FOR A DISTANCE OF 355.81 FEET TO A POINT OF TANGENCY; THENCE RUN S 00° 29' 04" W FOR A DISTANCE OF 244.67 FEET TO A POINT OF CURVATURE OF A CURVE, CONCAVE NORTHEAST, HAVING A RADIUS OF 125.00 FEET, AND WHOSE CHORD BEARS S 44° 49' 10" E FOR A DISTANCE OF 177.71 FEET: THENCE RUN SOUTHEASTERLY ALONG THE ARC OF SAID CURVE, THROUGH A CENTRAL ANGLE OF 90° 36' 27", FOR A DISTANCE OF 197.67 FEET TO A POINT OF TANGENCY; THENCE RUN N 89° 52' 37" E FOR A DISTANCE OF 104.86 FEET TO A POINT OF CURVATURE OF A CURVE, CONCAVE NORTHWEST, HAVING A RADIUS OF 375.00 FEET, AND WHOSE CHORD BEARS N 76° 33' 44" E FOR A DISTANCE OF 172.73 FEET; THENCE RUN NORTHEASTERLY ALONG THE ARC OF SAID CURVE, THROUGH A CENTRAL ANGLE OF 26° 37' 46", FOR A DISTANCE OF 174.29 FEET TO A POINT OF TANGENCY; THENCE RUN N 63° 14' 51" E FOR A DISTANCE OF 158.48 FEET; THENCE RUN N 00° 00' 46" W FOR A DISTANCE OF 97.55 FEET; THENCE RUN N 89° 52' 37" E FOR A DISTANCE OF 178.45 FEET TO A POINT OF CURVATURE OF A CURVE, CONCAVE NORTHWEST, HAVING A RADIUS OF 225.00 FEET, AND WHOSE CHORD BEARS N 57° 39' 17" E FOR A DISTANCE OF 239.94 FEET; THENCE RUN NORTHEASTERLY ALONG THE ARC OF SAID CURVE, THROUGH A CENTRAL ANGLE OF 64° 26' 40", FOR A DISTANCE OF 253.07 FEET TO A POINT OF INTERSECTION WITH A NON-TANGENT LINE; THENCE RUN S 72° 30' 44" E FOR A DISTANCE OF 200.00 FEET; THENCE RUN S 17° 29' 16" W FOR A DISTANCE OF 99.80 FEET TO A POINT OF CURVATURE OF A CURVE, CONCAVE NORTHWEST, HAVING A RADIUS OF 25.00 FEET, AND WHOSE CHORD BEARS S 40° 16' 27" W FOR A DISTANCE OF 19.36 FEET; THENCE RUN SOUTHWESTERLY ALONG THE ARC OF SAID CURVE, THROUGH A CENTRAL ANGLE OF 45° 34' 23", FOR A DISTANCE OF 19.88 FEET TO A POINT REVERSE CURVATURE OF A CURVE, CONCAVE SOUTHEAST, HAVING A RADIUS OF 100.00 FEET, AND WHOSE CHORD BEARS S 44° 35' 34" W FOR A DISTANCE OF 63.35 FEET; THENCE RUN

SOUTHWESTERLY ALONG THE ARC OF SAID CURVE, THROUGH A CENTRAL ANGLE OF 36° 56' 09". FOR A DISTANCE OF 64.47 FEET TO A POINT OF REVERSE CURVATURE OF A CURVE. CONCAVE NORTHWEST, HAVING A RADIUS OF 25.00 FEET, AND WHOSE CHORD BEARS S 56° 07' 29" W FOR A DISTANCE OF 25.00 FEET; THENCE RUN SOUTHWESTERLY ALONG THE ARC OF SAID CURVE, THROUGH A CENTRAL ANGLE OF 60° 00' 00", FOR A DISTANCE OF 26.18 FEET TO A POINT OF INTERSECTION WITH A NON-TANGENT LINE: THENCE RUN S 03° 52' 31" E FOR A DISTANCE OF 75.00 FEET TO A POINT OF INTERSECTION WITH A NON-TANGENT CURVE, CONCAVE SOUTHWEST, HAVING A RADIUS OF 25.00 FEET, AND WHOSE CHORD BEARS S 63° 52' 31" E FOR A DISTANCE OF 25.00 FEET; THENCE RUN SOUTHEASTERLY ALONG THE ARC OF SAID CURVE, THROUGH A CENTRAL ANGLE OF 60° 00' 00", FOR A DISTANCE OF 26.18 FEET TO A POINT OF REVERSE CURVATURE OF A CURVE, CONCAVE NORTHEAST, HAVING A RADIUS OF 100.00 FEET, AND WHOSE CHORD BEARS S 46° 08' 46" E FOR A DISTANCE OF 42.51 FEET; THENCE RUN SOUTHEASTERLY ALONG THE ARC OF SAID CURVE, THROUGH A CENTRAL ANGLE OF 24° 32' 31", FOR A DISTANCE OF 42.83 FEET TO A POINT OF REVERSE CURVATURE OF A CURVE, CONCAVE SOUTHWEST, HAVING A RADIUS OF 25.00 FEET, AND WHOSE CHORD BEARS S 32° 42' 19" E FOR A DISTANCE OF 21.69 FEET; THENCE RUN SOUTHEASTERLY ALONG THE ARC OF SAID CURVE, THROUGH A CENTRAL ANGLE OF 51° 25' 25'', FOR A DISTANCE OF 22.44 FEET TO A POINT OF REVERSE CURVATURE OF A CURVE, CONCAVE NORTHEAST, HAVING A RADIUS OF 1487.50 FEET, AND WHOSE CHORD BEARS S 19° 13' 25" E FOR A DISTANCE OF 630.22 FEET; THENCE RUN SOUTHEASTERLY ALONG THE ARC OF SAID CURVE, THROUGH A CENTRAL ANGLE OF 24° 27' 37", FOR A DISTANCE OF 635.03 FEET TO A POINT OF INTERSECTION WITH A NON-TANGENT LINE; THENCE RUN S 59° 59' 27" W FOR A DISTANCE OF 33.34 FEET TO A POINT OF CURVATURE OF A CURVE, CONCAVE NORTHWEST, HAVING A RADIUS OF 325.00 FEET, AND WHOSE CHORD BEARS S 71° 43' 01" W FOR A DISTANCE OF 132.10 FEET; THENCE RUN SOUTHWESTERLY ALONG THE ARC OF SAID CURVE, THROUGH A CENTRAL ANGLE OF 23° 27' 08", FOR A DISTANCE OF 133.03 FEET TO A POINT OF TANGENCY; THENCE RUN S 83° 26' 35" W FOR A DISTANCE OF 377.34 FEET; THENCE RUN S 65° 07' 53" W FOR A DISTANCE OF 20.65 FEET; THENCE RUN S 24° 52' 07" E FOR A DISTANCE OF 125.00 FEET TO A POINT OF INTERSECTION WITH A NON-TANGENT CURVE, CONCAVE SOUTHEAST. HAVING A RADIUS OF 250.00 FEET AND WHOSE CHORD BEARS S 22° 47' 04" W FOR A DISTANCE OF 336.81 FEET; THENCE RUN SOUTHWESTERLY ALONG THE ARC OF SAID CURVE, THROUGH A CENTRAL ANGLE OF 84° 41' 39", FOR A DISTANCE OF 369.55 FEET TO A POINT OF REVERSE CURVATURE OF A CURVE, CONCAVE SOUTHWEST, HAVING A RADIUS OF 675.00 FEET AND WHOSE CHORD BEARS S 09° 50' 34" E FOR A DISTANCE OF 227.92 FEET: THENCE RUN SOUTHEASTERLY ALONG THE ARC OF SAID CURVE, THROUGH A CENTRAL ANGLE OF 19° 26' 23", FOR A DISTANCE OF 229.02 FEET TO A POINT OF TANGENCY; THENCE RUN S 00° 07' 22" E FOR A DISTANCE OF 1143.70 FEET TO A POINT OF CURVATURE OF A CURVE, CONCAVE NORTHWEST, HAVING A RADIUS OF 225.00 FEET, AND WHOSE CHORD BEARS S 31° 44' 37" W FOR A DISTANCE OF 237.57 FEET; THENCE RUN SOUTHWESTERLY ALONG THE ARC OF SAID CURVE, THROUGH A CENTRAL ANGLE OF 63° 43' 57", FOR A DISTANCE OF 250.28 FEET TO A POINT OF INTERSECTION WITH A NON-TANGENT LINE; THENCE RUN S 00° 07' 22" E FOR A DISTANCE OF 74.96 FEET; THENCE RUN N 89° 52' 38" E FOR A DISTANCE OF 3155.67 FEET; THENCE RUN S 00° 07' 22" E FOR A DISTANCE OF 200.00 FEET; THENCE RUN S 89° 52' 38" W FOR A DISTANCE OF 2514.25 FEET; THENCE RUN S 00° 13' 56" W FOR A DISTANCE OF 29.65 FEET TO THE POINT OF BEGINNING; CONTAINING 190.281 ACRES, MORE OR LESS.

# **CYPRESS BAY WEST** COMMUNITY DEVELOPMENT DISTRICT



## **RESOLUTION 2022-30**

## [MASTER DEBT ASSESSMENT RESOLUTION]

A RESOLUTION MAKING CERTAIN FINDINGS; AUTHORIZING A CAPITAL IMPROVEMENT PLAN; ADOPTING AN ENGINEER'S **REPORT; PROVIDING AN ESTIMATED COST OF IMPROVEMENTS;** ADOPTING AN ASSESSMENT REPORT; EQUALIZING, APPROVING, CONFIRMING AND LEVYING DEBT ASSESSMENTS; ADDRESSING THE FINALIZATION OF SPECIAL ASSESSMENTS; ADDRESSING THE PAYMENT OF DEBT ASSESSMENTS AND THE METHOD OF COLLECTION; PROVIDING FOR THE ALLOCATION OF DEBT ASSESSMENTS AND TRUE-UP PAYMENTS; ADDRESSING **GOVERNMENT PROPERTY, AND TRANSFERS OF PROPERTY TO** UNITS OF LOCAL, STATE AND FEDERAL GOVERNMENT; AUTHORIZING AN ASSESSMENT NOTICE; AND PROVIDING FOR SEVERABILITY, CONFLICTS AND AN EFFECTIVE DATE.

**WHEREAS,** the Cypress Bay West Community Development District ("**District**") is a local unit of special-purpose government established pursuant to the Uniform Community Development District Act of 1980, Chapter 190, *Florida Statutes,* as amended ("**Act**"); and

WHEREAS, the District has previously indicated its intention to construct certain types of improvements and to finance such improvements through the issuance of bonds, notes or other specific financing mechanisms, which bonds, notes or other specific financing mechanisms would be repaid by the imposition of special assessments on benefited property within the District; and

WHEREAS, the District's Board of Supervisors ("Board") has noticed and conducted a public hearing pursuant to Chapters 170, 190 and 197, *Florida Statutes*, relating to the imposition, levy, collection and enforcement of such assessments, and now desires to adopt a resolution imposing and levying such assessments as set forth herein.

## NOW, THEREFORE, BE IT RESOLVED BY THE BOARD OF SUPERVISORS OF THE CYPRESS BAY WEST COMMUNITY DEVELOPMENT DISTRICT AS FOLLOWS:

1. **AUTHORITY.** This Resolution is adopted pursuant to Chapters 170, 190 and 197, *Florida Statutes*, including without limitation, Section 170.08, *Florida Statutes*. The recitals stated above are incorporated herein; are adopted by the Board as true and correct statements; and are further declared to be findings made and determined by the Board.

2. **FINDINGS.** The Board further finds and determines as follows:

## The Capital Improvement Plan

- a. The District is authorized by Chapter 190, *Florida Statutes*, to finance, fund, plan, establish, acquire, install, equip, operate, extend, construct, or reconstruct roadways, sewer and water distribution systems, stormwater management/earthwork improvements, landscape, irrigation and entry features, conservation and mitigation, street lighting and other infrastructure projects and services necessitated by the development of, and serving lands within, the District; and
- b. On April 6, 2022, and pursuant to Section 170.03, *Florida Statutes*, among other laws, the Board adopted Resolution 2022-25 ("Declaring Resolution"), and in doing so determined to undertake a capital improvement plan to undertake, install, plan, establish, construct or reconstruct, enlarge or extend, equip, acquire, operate and/or maintain the District's infrastructure improvements planned for the District's capital improvement plan ("Project"); and
- c. The Project is described in the Declaring Resolution and the *Engineer's Report* dated April 6, 2022 ("**Engineer's Report**," attached hereto as **Exhibit A** and incorporated herein by this reference), and the plans and specifications for the Project are on file in the offices of the District Manager at c/o Wrathell, Hunt and Associates, LLC, 2300 Glades Road, Suite 410W, Boca Raton, Florida 33431 ("**District Records Office**"); and

## The Debt Assessment Process

- d. Also as part of the Declaring Resolution, the Board expressed an intention to issue bonds, notes or other specific financing mechanisms to provide a portion of the funds needed for the Project, and further declared its intention to defray the whole or any part of the expense of the Project by levying special assessments ("Debt Assessments") on specially benefited property within all of the District ("Assessment Area"); and
- e. The Declaring Resolution was adopted in compliance with the requirements of Section 170.03, *Florida Statutes*, and prior to the time it was adopted, the requirements of Section 170.04, *Florida Statutes*, had been met; and
- f. As directed by the Declaring Resolution, said Declaring Resolution was published as required by Section 170.05, *Florida Statutes*, and a copy of the publisher's affidavit of publication is on file with the Secretary of the District; and
- g. As directed by the Declaring Resolution, the Board caused to be made a preliminary assessment roll as required by Section 170.06, *Florida Statutes*; and
- h. As required by Section 170.07, *Florida Statutes*, and as part of the Declaring Resolution, the Board fixed the time and place of a public hearing at which owners

of the property to be assessed and other persons interested therein could appear before the Board and be heard as to (i) the propriety and advisability of making the improvements, (ii) the cost thereof, (iii) the manner of payment therefore, and (iv) the amount thereof to be assessed against each specially benefited property or parcel, and the Board further authorized publication of notice of such public hearing and individual mailed notice of such public hearing in accordance with Chapters 170, 190, and 197, *Florida Statutes*; and

- i. Notice of the scheduled public hearing was given by publication and also by mail as required by Sections 170.07 and 197.3632, *Florida Statutes*, and affidavits as to such publication and mailings are on file in the office of the Secretary of the District; and
- j. On June 15, 2022, and at the time and place specified in the Declaring Resolution, the Board conducted such public hearing and heard and considered all complaints and testimony as to the matters described above; the Board further met as an "Equalization Board;" and the Board has made such modifications in the preliminary assessment roll as it deems necessary, just and right in the making of the final assessment roll; and

## **Equalization Board Additional Findings**

- k. Having considered the estimated costs of the Project, the estimated financing costs and all comments and evidence presented at such public hearing, the Board further finds and determines that:
  - i. It is necessary to the public health, safety and welfare and in the best interests of the District that: (1) the District provide the Project as set forth in the Engineer's Report; (2) the cost of such Project be assessed against the lands specially benefited by such Project, and within the Assessment Area; and (3) the District issue bonds, notes or other specific financing mechanisms to provide funds for such purposes pending the receipt of such Debt Assessments; and
  - ii. The provision of said Project, the levying of the Debt Assessments, and the sale and issuance of such bonds, notes, or other specific financing mechanisms serve a proper, essential, and valid public purpose and are in the best interests of the District, its landowners and residents; and
  - iii. The estimated costs of the Project are as specified in the Engineer's Report and Assessment Report (defined below), and the amount of such costs is reasonable and proper; and

- iv. It is reasonable, proper, just and right to assess the cost of such Project against the properties specially benefited thereby in the Assessment Area, using the method determined by the Board and set forth in the *Master Special Assessment Methodology Report*, dated April 6, 2022 ("Assessment Report," attached hereto as Exhibit B and incorporated herein by this reference), which results in the Debt Assessments set forth on the final assessment roll; and
- v. The Project benefits all developable property within the Assessment Area; and
- vi. Accordingly, the Debt Assessments as set forth in the Assessment Report constitute a special benefit to all parcels of real property listed on said final assessment roll, and the benefit, in the case of each such parcel, will be equal to or in excess of the Debt Assessments imposed thereon, as set forth in **Exhibit B**; and
- vii. All developable property within the Assessment Area is deemed to be benefited by the Project, and the Debt Assessments will be allocated in accordance with the Assessment Report at **Exhibit B**; and
- viii. The Debt Assessments are fairly and reasonably allocated across the benefitted property, as set forth in **Exhibit B**; and
- ix. It is in the best interests of the District that the Debt Assessments be paid and collected as herein provided; and
- x. In order to provide funds with which to pay the costs of the Project which are to be assessed against the benefited properties, pending the collection of the Debt Assessments, it is necessary for the District to issue revenue bonds, notes or other specific financing mechanisms, including refunding bonds (together, "**Bonds**").

3. **AUTHORIZATION FOR PROJECT; ADOPTION OF ENGINEER'S REPORT.** The Engineer's Report identifies and describes the infrastructure improvements to be financed in part with the Bonds and sets forth the costs of the Project. The District hereby confirms that the Project serves a proper, essential, and valid public purpose. The use of the Engineer's Report in connection with the sale of the Bonds is hereby authorized, approved and ratified, and the proper officers, employees and/or agents of the District are hereby authorized and directed to take such further action as may be necessary or desirable to cause the same to be made.

4. **ESTIMATED COST OF IMPROVEMENTS.** The total estimated costs of the Project and the costs to be paid by the Debt Assessments on all specially benefited property are set forth in **Exhibits A** and **B**, respectively, hereto.

5. **ADOPTION OF ASSESSMENT REPORT.** The Assessment Report setting forth the allocation of Debt Assessments to the benefitted lands within the Assessment Area is hereby approved, adopted, and confirmed. The District ratifies its use in connection with the sale of the Bonds.

6. EQUALIZATION, APPROVAL, CONFIRMATION AND LEVY OF DEBT ASSESSMENTS. The Debt Assessments imposed on the parcels specially benefited by the Project within the Assessment Area, all as specified in the final assessment roll set forth in Exhibit B, attached hereto, are hereby equalized, approved, confirmed and levied. Immediately following the adoption of this Resolution, the lien of Debt Assessments as reflected in Exhibit B, attached hereto, shall be recorded by the Secretary of the District in the District's "Improvement Lien Book." The Debt Assessments against each respective parcel shown on such final assessment roll and interest, costs, and penalties thereon, as hereafter provided, shall be and shall remain a legal, valid and binding first lien on such parcel, coequal with the lien of all state, county, district, municipal or other governmental taxes and superior in dignity to all other liens, titles, and claims.

- a. *Supplemental Assessment Resolutions for Bonds.* The lien for the Debt Assessments established hereunder shall be inchoate until the District issues Bonds. In connection with the issuance of any particular series of the Bonds, the District may adopt, without the need for further public hearing, a supplemental assessment resolution establishing specific Debt Assessments, in one or more separately enforceable Debt Assessment liens, securing such Bonds. Such subsequent resolutions shall be adopted at a noticed meeting of the District, and shall set forth the actual amounts financed, costs of issuance, expected costs of collection, and the total amount of the assessments pledged to that issue, which amount shall be consistent with the lien imposed by this Resolution. Among other things, the supplemental assessment resolutions may provide for the issuance of multiple series of Bonds each secured by one or more different assessment areas within the Assessment Area.
- b. *Adjustments to Debt Assessments.* The District may, by subsequent resolution, adjust the acreage assigned to particular parcel identification numbers listed on the final assessment roll to reflect accurate apportionment of acreage amongst individual parcel identification numbers. The District may make any other such acreage and boundary adjustments to parcels listed on the final assessment roll as may be necessary and in the best interests of the District, as determined by the Board by subsequent resolution. Any such adjustment in the assessment roll shall be consistent with the requirements of law.
- c. **Contributions.** In connection with the issuance of a series of the Bonds, the project developer may request that any related Debt Assessments be reduced for certain product types. To accomplish any such requested reduction, and pursuant to the terms of an applicable acquisition agreement, and this resolution, the developer will agree to provide a contribution of infrastructure, work product, or

land based on appraised value, comprising a portion of the Project and to meet the minimum requirements set forth in the Assessment Report, if any. Any such contributions shall not be eligible for payment under the Bonds.

d. *Impact Fee Credits.* The District may or may not be entitled to impact fee credits as a result of the development of the Project, based on applicable laws and/or agreements governing impact fee credits. Unless otherwise addressed by supplemental assessment resolution, the proceeds from any impact fee credits received may be used in the District's sole discretion as an offset for any acquisition of any portion of the Project (e.g., land based on appraised value, infrastructure and/or work product), for completion of the Project, or otherwise used against the outstanding indebtedness of any debt issuance that funded the improvement giving rise to the credits.

7. **FINALIZATION OF DEBT ASSESSMENTS.** When a project has been constructed or otherwise provided to the satisfaction of the Board, the Board shall adopt a resolution accepting the same and determining the actual costs (including financing costs) thereof, as required by Sections 170.08 and 170.09, *Florida Statutes*. Pursuant to Section 170.08, *Florida Statutes*, the District shall credit to each Debt Assessment the difference, if any, between the Debt Assessment as hereby made, approved and confirmed and the actual costs incurred in completing the applicable project. In making such credits, no credit shall be given for bond, note or other specific financing mechanism costs, capitalized interest, funded reserves or bond or other discounts. Such credits, if any, shall be entered in the Improvement Lien Book.

## 8. PAYMENT OF DEBT ASSESSMENTS AND METHOD OF COLLECTION.

- a. **Payment.** The Debt Assessments, as further set forth in each supplemental assessment resolution, and securing the issuance of each series of the Bonds, may be paid in not more than thirty (30) yearly installments of principal and interest beginning upon the issuance of the particular series of the Bonds (and after taking into account any capitalized interest periods), provided, however, that the Board shall at any time make such adjustments by resolution, and at a noticed meeting of the Board, to that payment schedule as may be necessary and in the best interests of the District to account for changes in long and short term debt as actually issued by the District.
- b. **Prepayment.** Subject to the provisions of any supplemental assessment resolution, any owner of property subject to the Debt Assessments may, at its option, pre-pay the entire amount of the Debt Assessment any time, or a portion of the amount of the Debt Assessment up to two times, plus accrued interest to the next succeeding interest payment date (or the second succeeding interest payment date if such prepayment is made within forty-five (45) calendar days before an interest payment date (or such other time as set forth in the supplemental indenture for the applicable series of bonds secured by the Debt

Assessments in question)), attributable to the property subject to Debt Assessments owned by such owner. Prepayment of Debt Assessments does not entitle the property owner to any discounts for early payment. If authorized by a supplemental assessment resolution, the District may grant a discount equal to all or a part of the payee's proportionate share of the cost of the Project consisting of bond financing costs, such as capitalized interest, funded reserves, and bond discount included in the estimated cost of the Project, upon payment in full of any Debt Assessment during such period prior to the time such financing costs are incurred as may be specified by the District.

- c. Uniform Method; Alternatives. The District may elect to use the method of collecting Debt Assessments authorized by Sections 197.3632 and 197.3635, Florida Statutes ("Uniform Method"). The District has heretofore taken all required actions to comply with Sections 197.3632 and 197.3635, Florida Statutes. Such Debt Assessments may be subject to all of the collection provisions of Chapter 197, Florida Statutes. Notwithstanding the above, in the event the Uniform Method of collecting its Debt Assessments is not available to the District in any year, or if determined by the District to be in its best interests, and subject to the terms of any applicable trust indenture, the Debt Assessments may be collected as is otherwise permitted by law. In particular, the District may, in its sole discretion, collect Debt Assessments by directly billing landowners and enforcing said collection in any manner authorized by law. Any prejudgment interest on delinguent assessments that are directly billed shall accrue at the applicable rate of any bonds or other debt instruments secured by the Debt Assessments. The decision to collect Debt Assessments by any particular method - e.g., on the tax roll or by direct bill - does not mean that such method will be used to collect Debt Assessments in future years, and the District reserves the right in its sole discretion to select collection methods in any given year, regardless of past practices.
- d. Uniform Method Agreements Authorized. For each year the District uses the Uniform Method, the District shall enter into an agreement with the County Tax Collector who may notify each owner of a lot or parcel within the District of the amount of the special assessment, including interest thereon, in the manner provided in Section 197.3635, *Florida Statutes*.
- e. *Re-amortization.* Any particular lien of the Debt Assessments shall be subject to re-amortization where the applicable series of Bonds is subject to re-amortization pursuant to the applicable trust indenture and where the context allows.

## 9. ALLOCATION OF DEBT ASSESSMENTS; APPLICATION OF TRUE-UP PAYMENTS.

a. At such time as parcels of land, or portions thereof, are included in a plat or site plan, it shall be an express condition of the lien established by this Resolution that,

prior to County approval, any and all plats or site plans for any portion of the lands within the District, as the District's boundaries may be amended from time to time, shall be presented to the District Manager for review. As parcels of land, or portions thereof, are included in a plat or site plan, the District Manager shall review the plat or site plan and cause the Debt Assessments securing each series of Bonds to be reallocated to the units being included in the plat or site plan and the remaining property in accordance with **Exhibit B**, and cause such reallocation to be recorded in the District's Improvement Lien Book.

- b. Pursuant to the Assessment Report, attached hereto as Exhibit B, and which terms are incorporated herein, there may be required from time to time certain true-up payments. When a plat or site plan is presented to the District, the District Manager shall review the plat or site plan to determine whether, taking into account the plat or site plan, there is a net shortfall in the overall principal amount of assessments reasonably able to be assigned to benefitted lands within the Assessment Area. Such determination shall be made based on the language in this Resolution and/or the tests or other methods set forth in **Exhibit B** (if any), or any tests or methods set forth in a supplemental assessment resolution and corresponding assessment report. If the overall principal amount of assessments reasonably cannot be assigned, or is not reasonably expected to be assigned, as set forth in more detail in and subject to the terms of Exhibit B (or any supplemental resolution and report, as applicable), to the platted and site planned lands as well as the undeveloped lands, then a debt reduction payment ("True-Up **Payment**") in the amount of such shortfall shall become due and payable that tax year by the landowner(s) of record of the land subject to the proposed plat or site plan and of the remaining undeveloped lands, in addition to any regular assessment installment. The District's review shall be limited solely to this function and the enforcement of the lien established by this Resolution. In the event a True-Up Payment is due and unpaid, the lien established herein for the True-Up Payment amount shall remain in place until such time as the True-Up Payment is made. The District shall record all True-Up Payments in its Improvement Lien Book.
- c. In connection with any true-up determination, affected landowner(s) may request that such true-up determination be deferred because the remaining undeveloped lands are able to support the development of all of the originally planned units within the Assessment Area. To support the request, the affected landowner(s) shall provide the following evidence for the District's consideration: a) proof of the amount of entitlements remaining on the undeveloped lands within the Assessment Area, b) a revised overall development plan showing the number and type of units reasonably planned for the remainder of the development, c) evidence of allowable zoning conditions that would enable those entitlements to be placed in accordance with the revised development plan, and d) documentation prepared by a licensed engineer that shows the feasibility of

implementing the proposed development plan. Any deferment shall be in the District's reasonable discretion.

- d. The foregoing is based on the District's understanding that the community would be developed with the type and number of units set forth in **Exhibit B**, on the developable acres. However, more than the stated number of units may be developed. In no event shall the District collect Debt Assessments pursuant to this Resolution in excess of the total debt service related to the Project, including all costs of financing and interest. The District recognizes that such things as regulatory requirements and market conditions may affect the timing and scope of the development in the District. If the strict application of the true-up methodology to any assessment reallocation pursuant to this paragraph would result in Debt Assessments collected in excess of the District's total debt service obligations for the Project, the Board shall by resolution take appropriate action to equitably reallocate the Debt Assessments.
- e. As set forth in any supplemental assessment resolution and/or supplemental assessment report for a specific series of Bonds, the District may assign a specific debt service assessment lien comprising a portion of the Debt Assessments to an assessment area comprised of specific unplatted lands which are less than all of the unplatted lands in the Assessment Area, and, accordingly, any related true-up determinations may be limited to determining whether the planned units for such specified lands in the assessment area have been and/or will be developed.

10. GOVERNMENT PROPERTY; TRANSFERS OF PROPERTY TO UNITS OF LOCAL, STATE, AND FEDERAL GOVERNMENT. Real property owned by units of local, state, and federal governments, or similarly exempt entities, shall not be subject to the Debt Assessments without specific consent thereto. If at any time, any real property on which Debt Assessments are imposed by this Resolution is sold or otherwise transferred to a unit of local, state, or federal government (without consent of such governmental unit to the imposition of Debt Assessments thereon), or similarly exempt entity, all future unpaid Debt Assessments for such tax parcel shall become due and payable immediately prior to such transfer without any further action of the District.

**11. ASSESSMENT NOTICE.** The District's Secretary is hereby directed to record a general Notice of Assessments in the Official Records of the County in which the District is located, which shall be updated from time to time in a manner consistent with changes in the boundaries of the District.

12. SEVERABILITY. If any section or part of a section of this Resolution is declared invalid or unconstitutional, the validity, force and effect of any other section or part of a section of this Resolution shall not thereby be affected or impaired unless it clearly appears that such other section or part of a section of this Resolution is wholly or necessarily dependent upon the section or part of a section so held to be invalid or unconstitutional.

**13. CONFLICTS.** All resolutions or parts thereof in conflict herewith are, to the extent of such conflict, superseded and repealed.

**14. EFFECTIVE DATE.** This Resolution shall become effective upon its adoption.

## [CONTINUED ON NEXT PAGE]

## APPROVED AND ADOPTED THIS 15TH DAY OF JUNE, 2022.

ATTEST:

## CYPRESS BAY WEST COMMUNITY DEVELOPMENT DISTRICT

Secretary/Assistant Secretary

Chair/Vice Chair, Board of Supervisors

Exhibit A:Engineer's Report, dated April 6, 2022Exhibit B:Master Special Assessment Methodology Report, dated April 6, 2022

# **CYPRESS BAY WEST** COMMUNITY DEVELOPMENT DISTRICT





#### CYPRESS BAY WEST COMMUNITY DEVELOPMENT DISTRICT 2300 GLADES RD STE 410W

alge the english and and

BOCA RATON, FL, 33431

#### STATE OF WISCONSIN COUNTY OF BROWN:

Before the undersigned authority personally appeared said legal clerk, who on oath says that he or she is a Legal Advertising Representative of the <u>FLORIDA TODAY</u>, a daily newspaper published in Brevard County, Florida that the attached copy of advertisement, being a Legal Ad in the matter of

#### Legal Notices

as published in <u>FLORIDA TODAY</u> in the issue(s) dated: or by publication on the newspaper's website, if authorized, on

#### 05/16/2022

Affiant further says that the said <u>FLORIDA TODAY</u> is a newspaper in said Brevard County, Florida and that the said newspaper has heretofore been continuously published in said Brevard County, Florida each day and has been entered as periodicals matter at the post office in **MELBOURNE** in said Brevard County, Florida, for a period of one year next preceding the first publication of the attached copy of advertisement; and affiant further says that he or she has never paid nor promised any person, firm or coporation any discount, rebate, commission or refund for the purpose of securing this advertisement for publication in the said newspaper.

Sworn to and Subscribed before me this 16th of May 2022, by legal clerk who is personally known to me

		/
	()M	they Ellboy
Notary	State of Wiscon	sin dounty of Brown

Publication Cost: \$185.09 Ad No: 0005257762 Customer No: 5615710010CYPR This is not an invoice

# of Affidavits1

VICKY FELTY Notary Public State of Wisconsin

#### Ad#5257762 5/16/2022 NOTICE OF RULE DEVELOPMENT BY THE CYPRESS BAY WEST COMMUNITY DE-VELOPMENT DISTRICT

In accord with Chapters 120 and 190, Florida Statutes, the Cypress Bay West Community Development District ('District') hereby gives notice of its intention to develop Rules of Procedure to govern the operations of the District.

govern me operations of me buildt. The Rules of Procedure will address such areas as the Board of Supervisors, officers and voting, district offices, public information and inspection of records, policies, public meetings, hearings and workshops, rulemaking proceedings and competitive purchase including procedure under the Consultants Competitive Negotiation Act, procedure regarding auditor selection, purchase of insurance, pre-qualification, construction contracts, goods, supplies and materials, maintenance services, contractual services and protests with respect to proceedings, as well as any other area of the general operation of the District.

eration of the District. The purpose and effect of the Rules of Procedure is to provide for efficient and effective District operations and to ensure compliance with recent changes to adoption of the proposed Rules of Procedure includes sections 190.011(5), 190.011(15) and 190.035, florida Statutes (2018). The specific laws implemented in the Rules of Procedure include, but utes (2018). The specific laws implemented in the Rules of Procedure include, but 119.0701, 189.053, 189.059(2)(a)16, 190.005, 190.007, 190.008, 190.011(3), 190.0015, 218.33, 218.391, 255.05, 255.0518, 255.0525, 255.20, 286.0113, 286.0113, 286.0113, 286.0114, 287.017, 287.055 and 287.084, Florida Statutes (2019).

A copy of the proposed Rules of Procedure may be obtained by contacting the District Manager, do Wrathell, Hunt & Associates, LLC, 2300 Glades Road, Suite 410W, Boca Raton, Florida 33431. A Daily Publication By:



#### CYPRESS BAY WEST COMMUNITY DEVELOPMENT DISTRICT 2300 GLADES RD STE 410W

BOCA RATON, FL, 33431

#### STATE OF WISCONSIN COUNTY OF BROWN:

Before the undersigned authority personally appeared said legal clerk, who on oath says that he or she is a Legal Advertising Representative of the <u>FLORIDA TODAY</u>, a daily newspaper published in Brevard County, Florida that the attached copy of advertisement, being a Legal Ad in the matter of

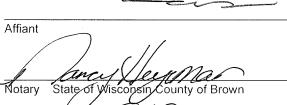
#### Legal Notices

as published in <u>FLORIDA TODAY</u> in the issue(s) dated: or by publication on the newspaper's website, if authorized, on

#### 05/17/2022

Affiant further says that the said <u>FLORIDA TODAY</u> is a newspaper in said Brevard County, Florida and that the said newspaper has heretofore been continuously published in said Brevard County, Florida each day and has been entered as periodicals matter at the post office in **MELBOURNE** in said Brevard County, Florida, for a period of one year next preceding the first publication of the attached copy of advertisement; and affiant further says that he or she has never paid nor promised any person, firm or coporation any discount, rebate, commission or refund for the purpose of securing this advertisement for publication in the said newspaper.

Sworn to and Subscribed before me this 17th of May 2022, by legal clerk who is personally known to me



5.15.23

My commission expires Publication Cost: \$350.23 Ad No: 0005257777 Customer No: 5615710010CYPR This is not an invoice

# of Affidavits1

#### Ad#5257762 5/17/2022 NOTICE OF RULEMAKING REGARDING THE RULES OF PROCEDURE OF THE CYPRESS BAY WEST COMMUNITY DE-VELOPMENT DISTRICT

A public hearing will be conducted by the Board of Supervisors of the Cypress Bay West Community Development District (\*District\*) on June 15, 2022 at 11:00 a.m., at Kays Bar-B-Que & Steaks, 1552 West King Street, Cocoa, Florida 2926.

In accord with Chapters 120 and 190, Florida Statutes, the District hereby gives the public notice of its intent to adopt its proposed Rules of Procedure. The purpose and effect of the proposed Rules of Procedure is to provide for efficient and effective District operations and to ensure compliance with recent changes to Florida law. Prior notice of rule development was published in the Florida Today on May 16, 2022.

The Rules of Procedure may address such areas as the Board of Supervisors, officers and voting, district offices, public information and inspection of records, policies, public meetings, hearings and workshops, rulemaking proceedings and competitive purchase including procedure under the Consultants Competitive Negotiation Act, procedure regarding auditor selection, purchase of insurance, pre-qualification, construction contracts, goods, supplies and materials, maintenance services, contractual services and protests with respect to proceeding, as well as any other area of the general operation of the District.

Parlino of the posteries of the adoption of the proposed Rules of Procedure includes Sections 190.011(5), 190.011(5), and 190.035, Florida Statutes (2019). The specific laws implemented in the Rules of Procedure include, but are not limited to, Sections 112.08, 112.3143, 112.31446, 112.3145, 119.07, 119.0701, 189.053, 189.069(2)(a)16, 190.001, 189.053, 190.008, 190.011(3), 09.001, (5), 190.011(5), 190.031, 100.035, 218.33, 218.391, 255.05, 255.0518, 255.0525, 255.20, 236.0105, 236.011, 236.013, 236.014, 287.017, 287.055 Priords Statutes (2019).

A copy of the proposed Rules of Procedure may be obtained by contacting the District Manager's Office at do Wrathell, Hunt & Associates, LLC, 2300 Glades Road, Suite 410W, Boca Raton, Florida 33431 (877):Co889 (\*District Manager's Office\*).

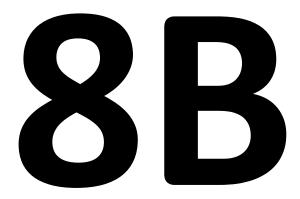
Any person who wishes to provide the District with a proposal for a lower cost regulatory alternative as provided by Section 120.541(1), Florida Statutes, must do so in writing within twenty one (21) days after publication of this notice to the District Manager's Office.

This public hearing may be continued to a date, time, and place to be specified on the record at the hearing without additional notice. If anyone chooses to appeal any decision of the Board with respect to any matter considered at a public hearing, such person will need a record of the proceedings and should accordingly ensure that a verbatim record of the proceedings is made which includes the testimony and evidence upon which such appeal is to be based. At the hearing, staff or Supervisor may participate in the public hearing by speaker telephone.

Telephone. Pursuant to the provisions of the Americans with Disabilities Act, any person requiring special accommodations at this meeting because of a disability or physical impairment should contact the District Manager's Office at least fortyeight (48) hours prior to the meeting. If you are hearing or speech impared, please contact the Florida Relay Service at 1-800-955-8771 or 1.800-955-8770 for aid in contacting the District Office.

District Manager Cypress Bay West Community Development District NANCY HEYRMAN Notary Public State of Wisconsin

# **CYPRESS BAY WEST** COMMUNITY DEVELOPMENT DISTRICT



### **RESOLUTION 2022-31**

## A RESOLUTION OF THE BOARD OF SUPERVISORS OF THE CYPRESS BAY WEST COMMUNITY DEVELOPMENT DISTRICT ADOPTING RULES OF PROCEDURE; PROVIDING A SEVERABILITY CLAUSE; AND PROVIDING AN EFFECTIVE DATE.

**WHEREAS,** the Cypress Bay West Community Development District ("**District**") is a local unit of special purpose government created and existing pursuant to Chapter 190, *Florida Statutes*, being situated entirely within unincorporated City of Palm Bay, Brevard County, Florida; and

WHEREAS, Chapter 190, *Florida Statutes*, authorizes the District to adopt rules to govern the administration of the District and to adopt resolutions as may be necessary for the conduct of District business; and

WHEREAS, to provide for efficient and effective District operations and to maintain compliance with Florida law, the Board of Supervisors finds that it is in the best interests of the District to adopt by resolution the Rules of Procedure attached hereto as **Exhibit A** for immediate use and application; and

**WHEREAS,** the Board of Supervisors has complied with applicable Florida law concerning rule development and adoption.

## NOW, THEREFORE, BE IT RESOLVED BY THE BOARD OF SUPERVISORS OF THE CYPRESS BAY WEST COMMUNITY DEVELOPMENT DISTRICT:

**SECTION 1.** The attached Rules of Procedure are hereby adopted pursuant to this resolution as necessary for the conduct of District business. These Rules of Procedure shall stay in full force and effect until such time as the Board of Supervisors may amend these rules in accordance with Chapter 190, *Florida Statutes*.

**SECTION 2.** If any provision of this resolution is held to be illegal or invalid, the other provisions shall remain in full force and effect.

**SECTION 3.** This resolution shall become effective upon its passage and shall remain in effect unless rescinded or repealed.

**PASSED AND ADOPTED** this 15th day of June, 2022.

ATTEST:

## CYPRESS BAY WEST COMMUNITY DEVELOPMENT DISTRICT

Secretary/Assistant Secretary

Exhibit A Rules of Procedure

## RULES OF PROCEDURE CYPRESS BAY WEST COMMUNITY DEVELOPMENT DISTRICT

## **EFFECTIVE AS OF JUNE 15, 2022**

### **TABLE OF CONTENTS**

Rule	1.0	General		2
Rule 1.1 Rule 1.2		e 1.1	Board of Supervisors; Officers and Voting	3
		e 1.2	District Offices; Public Information and Inspection of Records; Policies; Service Contract Requirements; Financial Disclosure Coordination	7
	Ru	e 1.3	Public Meetings, Hearings, and Workshops	C
	Ru	e 1.4	Internal Controls to Prevent Fraud, Waste and Abuse1	5
Rule 2	2.0	Rulemakin	g Proceedings	6
Rule	3.0	Competitiv	ve Purchase	2
	Ru	e 3.1	Procedure Under the Consultants' Competitive Negotiations Act	7
	Ru	e 3.2	Procedure Regarding Auditor Selection	1
	Ru	e 3.3	Purchase of Insurance	6
	Ru	e 3.4	Pre-qualification	8
	Ru	e 3.5	Construction Contracts, Not Design-Build4	3
	Ru	e 3.6	Construction Contracts, Design-Build4	7
	Ru	e 3.7	Payment and Performance Bonds 5	2
	Ru	e 3.8	Goods, Supplies, and Materials	3
	Ru	e 3.9	Maintenance Services	7
	Ru	e 3.10	Contractual Services	1
	Ru	e 3.11	Protests with Respect to Proceedings under Rules 3.1, 3.2, 3.3, 3.4, 3.5, 3.6, 3.8, and 3.9	2
Rule 4	4.0	Effective D	0ate	5

## Rule 1.0 General.

- (1) The Cypress Bay West Community Development District ("District") was created pursuant to the provisions of Chapter 190 of the Florida Statutes, and was established to provide for the ownership, operation, maintenance, and provision of various capital facilities and services within its jurisdiction. The purpose of these rules ("Rules") is to describe the general operations of the District.
- (2) Definitions located within any section of these Rules shall be applicable within all other sections, unless specifically stated to the contrary.
- (3) Unless specifically permitted by a written agreement with the District, the District does not accept documents filed by electronic mail or facsimile transmission. Filings are only accepted during normal business hours.
- (4) A Rule of the District shall be effective upon adoption by affirmative vote of the District Board. After a Rule becomes effective, it may be repealed or amended only through the rulemaking procedures specified in these Rules. Notwithstanding, the District may immediately suspend the application of a Rule if the District determines that the Rule conflicts with Florida law. In the event that a Rule conflicts with Florida law and its application has not been suspended by the District, such Rule should be interpreted in the manner that best effectuates the intent of the Rule while also complying with Florida law. If the intent of the Rule absolutely cannot be effectuated while complying with Florida law, the Rule shall be automatically suspended.

Specific Authority: §§ 190.011(5), 190.011(15), Fla. Stat. Law Implemented: §§ 190.011(5), 190.011(15), Fla. Stat.

## Rule 1.1 Board of Supervisors; Officers and Voting.

- (1) <u>Board of Supervisors.</u> The Board of Supervisors of the District ("Board") shall consist of five (5) members. Members of the Board ("Supervisors") appointed by ordinance or rule or elected by landowners must be citizens of the United States of America and residents of the State of Florida. Supervisors elected or appointed by the Board to elector seats must be citizens of the United States of America, residents of the State of Florida and of the District and registered to vote with the Supervisor of Elections of the county in which the District is located and for those elected, shall also be qualified to run by the Supervisor of Elections. The Board shall exercise the powers granted to the District under Florida law.
  - (a) Supervisors shall hold office for the term specified by Section 190.006 of the Florida Statutes. If, during the term of office, any Board member(s) vacates their office, the remaining member(s) of the Board shall fill the vacancies by appointment for the remainder of the term(s). If three or more vacancies exist at the same time, a quorum, as defined herein, shall not be required to appoint replacement Board members.
  - (b) Three (3) members of the Board shall constitute a quorum for the purposes of conducting business, exercising powers and all other purposes. A Board member shall be counted toward the quorum if physically present at the meeting, regardless of whether such Board member is prohibited from, or abstains from, participating in discussion or voting on a particular item.
  - (c) Action taken by the Board shall be upon a majority vote of the members present, unless otherwise provided in the Rules or required by law. Subject to Rule 1.3(10), a Board member participating in the Board meeting by teleconference or videoconference shall be entitled to vote and take all other action as though physically present.
  - (d) Unless otherwise provided for by an act of the Board, any one Board member may attend a mediation session on behalf of the Board. Any agreement resulting from such mediation session must be approved pursuant to subsection (1)(c) of this Rule.
- (2) <u>Officers.</u> At the first Board meeting held after each election where the newly elected members take office, the Board shall select a Chairperson, Vice-Chairperson, Secretary, Assistant Secretary, and Treasurer.
  - (a) The Chairperson must be a member of the Board. If the Chairperson resigns from that office or ceases to be a member of the Board, the Board shall select a Chairperson. The Chairperson serves at the pleasure of the Board. The Chairperson shall be authorized to execute resolutions and

contracts on the District's behalf. The Chairperson shall convene and conduct all meetings of the Board. In the event the Chairperson is unable to attend a meeting, the Vice-Chairperson shall convene and conduct the meeting. The Chairperson or Vice-Chairperson may delegate the responsibility of conducting the meeting to the District's manager ("District Manager") or District Counsel, in whole or in part.

- (b) The Vice-Chairperson shall be a member of the Board and shall have such duties and responsibilities as specifically designated by the Board from time to time. The Vice-Chairperson has the authority to execute resolutions and contracts on the District's behalf in the absence of the Chairperson. If the Vice-Chairperson resigns from office or ceases to be a member of the Board, the Board shall select a Vice-Chairperson. The Vice-Chairperson serves at the pleasure of the Board.
- (c) The Secretary of the Board serves at the pleasure of the Board and need not be a member of the Board. The Secretary shall be responsible for maintaining the minutes of Board meetings and may have other duties assigned by the Board from time to time. An employee of the District Manager may serve as Secretary. The Secretary shall be bonded by a reputable and qualified bonding company in at least the amount of one million dollars (\$1,000,000), or have in place a fidelity bond, employee theft insurance policy, or a comparable product in at least the amount of one million dollars (\$1,000,000) that names the District as an additional insured.
- (d) The Treasurer need not be a member of the Board but must be a resident of the State of Florida. The Treasurer shall perform duties described in Section 190.007(2) and (3) of the Florida Statutes, as well as those assigned by the Board from time to time. The Treasurer shall serve at the pleasure of the Board. The Treasurer shall either be bonded by a reputable and qualified bonding company in at least the amount of one million dollars (\$1,000,000), or have in place a fidelity bond, employee theft insurance policy, or a comparable product in at least the amount of one million dollars (\$1,000,000) that names the District as an additional insured.
- (e) In the event that both the Chairperson and Vice-Chairperson are absent from a Board meeting and a quorum is present, the Board may designate one of its members or a member of District staff to convene and conduct the meeting. In such circumstances, any of the Board members present are authorized to execute agreements, resolutions, and other documents approved by the Board at such meeting. In the event that the Chairperson and Vice-Chairperson are both unavailable to execute a document

previously approved by the Board, the Secretary or any Assistant Secretary may execute such document.

- (f) The Board may assign additional duties to District officers from time to time, which include, but are not limited to, executing documents on behalf of the District.
- (g) The Chairperson, Vice-Chairperson, and any other person authorized by District Resolution may sign checks and warrants for the District, countersigned by the Treasurer or other persons authorized by the Board.
- (3) <u>Committees.</u> The Board may establish committees of the Board, either on a permanent or temporary basis, to perform specifically designated functions. Committees may include individuals who are not members of the Board. Such functions may include, but are not limited to, review of bids, proposals, and qualifications, contract negotiations, personnel matters, and budget preparation.
- (4) <u>Record Book.</u> The Board shall keep a permanent record book entitled "Record of Proceedings," in which shall be recorded minutes of all meetings, resolutions, proceedings, certificates, and corporate acts. The Records of Proceedings shall be located at a District office and shall be available for inspection by the public.
- (5) <u>Meetings.</u> For each fiscal year, the Board shall establish a schedule of regular meetings, which shall be published in a newspaper of general circulation in the county in which the District is located and filed with the local general-purpose governments within whose boundaries the District is located. All meetings of the Board and Committees serving an advisory function shall be open to the public in accord with the provisions of Chapter 286 of the Florida Statutes.
- (6) <u>Voting Conflict of Interest.</u> The Board shall comply with Section 112.3143 of the Florida Statutes, so as to ensure the proper disclosure of conflicts of interest on matters coming before the Board for a vote. For the purposes of this section, "voting conflict of interest" shall be governed by the Florida Constitution and Chapters 112 and 190 of the Florida Statutes, as amended from time to time. Generally, a voting conflict exists when a Board member is called upon to vote on an item which would inure to the Board member's special private gain or loss or the Board member knows would inure to the special private gain or loss of a principal by whom the Board member is retained, the parent organization or subsidiary of a corporate principal, a business associate, or a relative including only a father, mother, son, daughter, husband, wife, brother, sister, father-in-law, mother-in-law, and daughter-in-law.
  - (a) When a Board member knows the member has a conflict of interest on a matter coming before the Board, the member should notify the Board's

Secretary prior to participating in any discussion with the Board on the matter. The member shall publicly announce the conflict of interest at the meeting. This announcement shall appear in the minutes.

If the Board member was elected at a landowner's election or appointed to fill a vacancy of a seat last filled at a landowner's election, the Board member may vote or abstain from voting on the matter at issue. If the Board member was elected by electors residing within the District, the Board member is prohibited from voting on the matter at issue. In the event that the Board member intends to abstain or is prohibited from voting, such Board member shall not participate in the discussion on the item subject to the vote.

The Board's Secretary shall prepare a Memorandum of Voting Conflict (Form 8B) which shall then be signed by the Board member, filed with the Board's Secretary, and provided for attachment to the minutes of the meeting within fifteen (15) days of the meeting.

- (b) If a Board member inadvertently votes on a matter and later learns he or she has a conflict on the matter, the member shall immediately notify the Board's Secretary. Within fifteen (15) days of the notification, the member shall file the appropriate Memorandum of Voting Conflict, which will be attached to the minutes of the Board meeting during which the vote on the matter occurred. The Memorandum of Voting Conflict shall immediately be provided to other Board members and shall be read publicly at the next meeting held subsequent to the filing of the Memorandum of Voting Conflict. The Board member's vote is unaffected by this filing.
- (c) It is not a conflict of interest for a Board member, the District Manager, or an employee of the District to be a stockholder, officer or employee of a landowner or of an entity affiliated with a landowner.
- (d) In the event that a Board member elected at a landowner's election or appointed to fill a vacancy of a seat last filled at a landowner's election, has a continuing conflict of interest, such Board member is permitted to file a Memorandum of Voting Conflict at any time in which it shall state the nature of the continuing conflict. Only one such continuing Memorandum of Voting Conflict shall be required to be filed for each term the Board member is in office.

Specific Authority: §§ 190.011(5), 190.011(15), Fla. Stat. Law Implemented: §§ 112.3143, 190.006, 190.007, Fla. Stat.

## Rule 1.2District Offices; Public Information and Inspection of Records; Policies; Service<br/>Contract Requirements; Financial Disclosure Coordination.

- (1) <u>District Offices.</u> Unless otherwise designated by the Board, the official District office shall be the District Manager's office identified by the District Manager. If the District Manager's office is not located within the county in which the District is located, the Board shall designate a local records office within such county which shall at a minimum contain, but not be limited to, the following documents:
  - (a) Agenda packages for prior 24 months and next meeting;
  - (b) Official minutes of meetings, including adopted resolutions of the Board;
  - (c) Names and addresses of current Board members and District Manager, unless such addresses are protected from disclosure by law;
  - (d) Adopted engineer's reports;
  - (e) Adopted assessment methodologies/reports;
  - (f) Adopted disclosure of public financing;
  - (g) Limited Offering Memorandum for each financing undertaken by the District;
  - (h) Proceedings, certificates, bonds given by all employees, and any and all corporate acts;
  - (i) District policies and rules;
  - (j) Fiscal year end audits; and
  - (k) Adopted budget for the current fiscal year.

The District Manager shall ensure that each District records office contains the documents required by Florida law.

(2) <u>Public Records.</u> District public records include all documents, papers, letters, maps, books, tapes, photographs, films, sound recordings, data processing software, or other material, regardless of the physical form, characteristics, or means of transmission, made or received in connection with the transaction of official business of the District. All District public records not otherwise restricted by law may be copied or inspected at the District Manager's office during regular business hours. Certain District records can also be inspected and copied at the

District's local records office during regular business hours. All written public records requests shall be directed to the Secretary who by these rules is appointed as the District's records custodian. Regardless of the form of the request, any Board member or staff member who receives a public records request shall immediately forward or communicate such request to the Secretary for coordination of a prompt response. The Secretary, after consulting with District Counsel as to the applicability of any exceptions under the public records laws, shall be responsible for responding to the public records request. At no time can the District be required to create records or summaries of records, or prepare opinions regarding District policies, in response to a public records request.

- (3) <u>Service Contracts.</u> Any contract for services, regardless of cost, shall include provisions required by law that require the contractor to comply with public records laws. The District Manager shall be responsible for initially enforcing all contract provisions related to a contractor's duty to comply with public records laws.
- (4) Fees; Copies. Copies of public records shall be made available to the requesting person at a charge of \$0.15 per page for one-sided copies and \$0.20 per page for two-sided copies if not more than 8 ½ by 14 inches. For copies of public records in excess of the sizes listed in this section and for outside duplication services, the charge shall be equal to the actual cost of reproduction. Certified copies of public records shall be made available at a charge of one dollar (\$1.00) per page. If the nature or volume of records requested requires extensive use of information technology resources or extensive clerical or supervisory assistance, the District may charge, in addition to the duplication charge, a special service charge that is based on the cost the District incurs to produce the records requested. This charge may include, but is not limited to, the cost of information technology resource, employee labor, and fees charged to the District by consultants employed in fulfilling the request. In cases where the special service charge is based in whole or in part on the costs incurred by the District due to employee labor, consultant fees, or other forms of labor, those portions of the charge shall be calculated based on the lowest labor cost of the individual(s) who is/are qualified to perform the labor, taking into account the nature or volume of the public records to be inspected or copied. The charge may include the labor costs of supervisory and/or clerical staff whose assistance is required to complete the records request, in accordance with Florida law. For purposes of this Rule, the word "extensive" shall mean that it will take more than 15 minutes to locate, review for confidential information, copy and re-file the requested material. In cases where extensive personnel time is determined by the District to be necessary to safeguard original records being inspected, the special service charge provided for in this section shall apply. If the total fees, including but not limited to special service charges, are anticipated to exceed twenty-five dollars (\$25.00), then, prior to commencing work on the request, the District will inform the person

making the public records request of the estimated cost, with the understanding that the final cost may vary from that estimate. If the person making the public records request decides to proceed with the request, payment of the estimated cost is required in advance. Should the person fail to pay the estimate, the District is under no duty to produce the requested records. After the request has been fulfilled, additional payments or credits may be due. The District is under no duty to produce records in response to future records requests if the person making the request owes the District for past unpaid duplication charges, special service charges, or other required payments or credits.

- (5) <u>Records Retention.</u> The Secretary of the District shall be responsible for retaining the District's records in accordance with applicable Florida law.
- (6) <u>Policies.</u> The Board may adopt policies related to the conduct of its business and the provision of services either by resolution or motion.
- (7) <u>Financial Disclosure Coordination.</u> Unless specifically designated by Board resolution otherwise, the Secretary shall serve as the Financial Disclosure Coordinator ("Coordinator") for the District as required by the Florida Commission on Ethics ("Commission"). The Coordinator shall create, maintain and update a list of the names, e-mail addresses, physical addresses, and names of the agency of, and the office or position held by, all Supervisors and other persons required by Florida law to file a statement of financial interest due to his or her affiliation with the District ("Reporting Individual"). The Coordinator shall provide this list to the Commission by February 1 of each year, which list shall be current as of December 31 of the prior year. Each Supervisor and Reporting Individual shall promptly notify the Coordinator in writing if there are any changes to such person's name, e-mail address, or physical address. Each Supervisor and Reporting Individual shall promptly notify the Commission in the manner prescribed by the Commission if there are any changes to such person's e-mail address.

Specific Authority: §§ 190.011(5), 190.011(15), Fla. Stat. Law Implemented: §§ 112.31446(3), 112.3145(8)(a)1., 119.07, 119.0701, 190.006, Fla. Stat.

## Rule 1.3 Public Meetings, Hearings, and Workshops.

- (1) Notice. Except in emergencies, or as otherwise authorized or required by statute or these Rules, at least seven (7) days' public notice shall be given of any public meeting, hearing or workshop of the Board. Public notice shall be given by publication in a newspaper of general circulation in the District and in the county in which the District is located. A newspaper is deemed to be a newspaper of "general circulation" within the District and county in which the District is located if such newspaper has been in existence for two (2) years at the time of publication of the applicable notice (unless no newspaper within the county has been published for such length) and satisfies the criteria of section 50.011(1), Florida Statutes, or if such newspaper is a direct successor of a newspaper which has been so published, as such provisions may be amended from time to time by law. The annual meeting notice required to be published by Section 189.015 of the Florida Statutes, shall be published as provided in Chapter 50, Florida Statutes, and such notice published consistent with Chapter 50 shall satisfy the requirement to give at least seven (7) days' public notice stated herein. Each Notice shall state, as applicable:
  - (a) The date, time and place of the meeting, hearing or workshop;
  - (b) A brief description of the nature, subjects, and purposes of the meeting, hearing, or workshop;
  - (c) The District office address for the submission of requests for copies of the agenda, as well as a contact name and telephone number for verbal requests for copies of the agenda; and
  - (d) The following or substantially similar language: "Pursuant to provisions of the Americans with Disabilities Act, any person requiring special accommodations to participate in this meeting/hearing/workshop is asked to advise the District Office at least forty-eight (48) hours before the meeting/hearing/workshop by contacting the District Manager at 561-571-0010. If you are hearing or speech impaired, please contact the Florida Relay Service at 1 (800) 955-8770 or 1 (800) 955-8771, who can aid you in contacting the District Office."
  - (e) The following or substantially similar language: "A person who decides to appeal any decision made at the meeting/hearing/workshop with respect to any matter considered at the meeting/hearing/workshop is advised that person will need a record of the proceedings and that accordingly, the person may need to ensure that a verbatim record of the proceedings is made including the testimony and evidence upon which the appeal is to be based."

(f) The following or substantially similar language: "The meeting [or hearing or workshop] may be continued in progress without additional notice to a time, date, and location stated on the record."

The date, time, and place of each meeting, hearing, or workshop of the Board shall additionally be posted on the District's website at least seven (7) days before each meeting, hearing, or workshop.

- (2) <u>Mistake.</u> In the event that a meeting is held under the incorrect assumption that notice required by law and these Rules has been given, the Board at its next properly noticed meeting shall cure such defect by considering the agenda items from the prior meeting individually and anew.
- (3) Agenda. The District Manager, under the guidance of District Counsel and the Chairperson or Vice-Chairperson, shall prepare an agenda of the meeting/hearing/workshop. The agenda and any meeting materials available in an electronic format, excluding any confidential and any confidential and exempt information, shall be available to the public at least seven days before the meeting/hearing/workshop, except in an emergency. Meeting materials shall be defined as, and limited to, the agenda, meeting minutes, resolutions, and agreements of the District that District staff deems necessary for Board approval. Inclusion of additional materials for Board consideration other than those defined herein as "meeting materials" shall not convert such materials into "meeting materials." For good cause, the agenda may be changed after it is first made available for distribution, and additional materials may be added or provided under separate cover at the meeting. The requirement of good cause shall be liberally construed to allow the District to efficiently conduct business and to avoid the expenses associated with special meetings.

The District may, but is not required to, use the following format in preparing its agenda for its regular meetings:

- Call to order Roll call Public comment Organizational matters Review of minutes Specific items of old business Specific items of new business Staff reports
  - (a) District Counsel
  - (b) District Engineer
  - (c) District Manager

Financial Report
 Approval of Expenditures
 Supervisor's requests and comments
 Public comment
 Adjournment

- (4) <u>Minutes.</u> The Secretary shall be responsible for preparing and keeping the minutes of each meeting of the Board. Minutes shall be corrected and approved by the Board at a subsequent meeting. The Secretary may work with other staff members in preparing draft minutes for the Board's consideration.
- (5) <u>Special Requests.</u> Persons wishing to receive, by mail, notices or agendas of meetings, may so advise the District Manager or Secretary at the District Office. Such persons shall furnish a mailing address in writing and shall be required to prepay the cost of the copying and postage.
- (6) Emergency Meetings. The Chairperson, or Vice-Chairperson if the Chairperson is unavailable, upon consultation with the District Manager and District Counsel, if available, may convene an emergency meeting of the Board without first having complied with sections (1) and (3) of this Rule, to act on emergency matters that may affect the public health, safety, or welfare. Whenever possible, the District Manager shall make reasonable efforts to provide public notice and notify all Board members of an emergency meeting twenty-four (24) hours in advance. Reasonable efforts may include telephone notification. Notice of the emergency meeting must be provided both before and after the meeting on the District's website, if it has one. Whenever an emergency meeting is called, the District Manager shall be responsible for notifying at least one newspaper of general circulation in the District. After an emergency meeting, the Board shall publish in a newspaper of general circulation in the District, the time, date and place of the emergency meeting, the reasons why an emergency meeting was necessary, and a description of the action taken. Actions taken at an emergency meeting may be ratified by the Board at a regularly noticed meeting subsequently held.
- (7) <u>Public Comment.</u> The Board shall set aside a reasonable amount of time at each meeting for public comment and members of the public shall be permitted to provide comment on any proposition before the Board. The portion of the meeting generally reserved for public comment shall be identified in the agenda. Policies governing public comment may be adopted by the Board in accordance with Florida law.
- (8) <u>Budget Hearing.</u> Notice of hearing on the annual budget(s) shall be in accord with Section 190.008 of the Florida Statutes. Once adopted in accord with Section 190.008 of the Florida Statutes, the annual budget(s) may be amended from time to time by action of the Board. Approval of invoices by the Board in excess of the

funds allocated to a particular budgeted line item shall serve to amend the budgeted line item.

- (9) <u>Public Hearings.</u> Notice of required public hearings shall contain the information required by applicable Florida law and by these Rules applicable to meeting notices and shall be mailed and published as required by Florida law. The District Manager shall ensure that all such notices, whether mailed or published, contain the information required by Florida law and these Rules and are mailed and published as required by Florida law. Public hearings may be held during Board meetings when the agenda includes such public hearing.
- (10) <u>Participation by Teleconference/Videoconference</u>. District staff may participate in Board meetings by teleconference or videoconference. Board members may also participate in Board meetings by teleconference or videoconference if in the good judgment of the Board extraordinary circumstances exist; provided however, at least three Board members must be physically present at the meeting location to establish a quorum. Such extraordinary circumstances shall be presumed when a Board member participates by teleconference or videoconference, unless a majority of the Board members physically present determines that extraordinary circumstances do not exist.
- (11) <u>Board Authorization.</u> The District has not adopted Robert's Rules of Order. For each agenda item, there shall be discussion permitted among the Board members during the meeting. Unless such procedure is waived by the Board, approval or disapproval of resolutions and other proposed Board actions shall be in the form of a motion by one Board member, a second by another Board member, and an affirmative vote by the majority of the Board members present. Any Board member, including the Chairperson, can make or second a motion.
- (12) <u>Continuances.</u> Any meeting or public hearing of the Board may be continued without re-notice or re-advertising provided that:
  - (a) The Board identifies on the record at the original meeting a reasonable need for a continuance;
  - (b) The continuance is to a specified date, time, and location publicly announced at the original meeting; and
  - (c) The public notice for the original meeting states that the meeting may be continued to a date and time and states that the date, time, and location of any continuance shall be publicly announced at the original meeting and posted at the District Office immediately following the original meeting.
- (13) Attorney-Client Sessions. An Attorney-Client Session is permitted when the

District's attorneys deem it necessary to meet in private with the Board to discuss pending litigation to which the District is a party before a court or administrative agency or as may be authorized by law. The District's attorney must request such session at a public meeting. Prior to holding the Attorney-Client Session, the District must give reasonable public notice of the time and date of the session and the names of the persons anticipated to attend the session. The session must commence at an open meeting in which the Chairperson or Vice-Chairperson announces the commencement of the session, the estimated length of the session, and the names of the persons who will be attending the session. The discussion during the session is confined to settlement negotiations or strategy related to litigation expenses or as may be authorized by law. Only the Board, the District's attorneys (including outside counsel), the District Manager, and the court reporter may attend an Attorney-Client Session. During the session, no votes may be taken and no final decisions concerning settlement can be made. Upon the conclusion of the session, the public meeting is reopened, and the Chairperson or Vice-Chairperson must announce that the session has concluded. The session must be transcribed by a court-reporter and the transcript of the session filed with the District Secretary within a reasonable time after the session. The transcript shall not be available for public inspection until after the conclusion of the litigation.

(14) Security and Firesafety Board Discussions. Portions of a meeting which relate to or would reveal a security or firesafety system plan or portion thereof made confidential and exempt by section 119.071(3)(a), Florida Statutes, are exempt from the public meeting requirements and other requirements of section 286.011, Florida Statutes, and section 24(b), Article 1 of the State Constitution. Should the Board wish to discuss such matters, members of the public shall be required to leave the meeting room during such discussion. Any records of the Board's discussion of such matters, including recordings or minutes, shall be maintained as confidential and exempt records in accordance with Florida law.

Specific Authority: §§ 190.011(5), 190.011(15), Fla. Stat.

Law Implemented: §§ 50.011, 50.031, 189.015, 189.069(2)(a)15, 190.006, 190.007, 190.008, 286.0105, 286.011, 286.0113, 286.0114, Fla. Stat.

#### Rule 1.4 Internal Controls to Prevent Fraud, Waste and Abuse

- (1) <u>Internal Controls.</u> The District shall establish and maintain internal controls designed to:
  - (a) Prevent and detect "fraud," "waste" and "abuse" as those terms are defined in section 11.45(1), Florida Statutes; and
  - (b) Promote and encourage compliance with applicable laws, rules contracts, grant agreements, and best practices; and
  - (c) Support economical and efficient operations; and
  - (d) Ensure reliability of financial records and reports; and
  - (e) Safeguard assets.
- (2) <u>Adoption.</u> The internal controls to prevent fraud, waste and abuse shall be adopted and amended by the District in the same manner as District policies.

Specific Authority: §§ 190.011(5), 190.011(15), Fla. Stat. Law Implemented: § 218.33(3), Fla. Stat.

### Rule 2.0 Rulemaking Proceedings.

- (1) <u>Commencement of Proceedings.</u> Proceedings held for adoption, amendment, or repeal of a District rule shall be conducted according to these Rules. Rulemaking proceedings shall be deemed to have been initiated upon publication of notice by the District. A "rule" is a District statement of general applicability that implements, interprets, or prescribes law or policy, or describes the procedure or practice requirements of the District ("Rule"). Nothing herein shall be construed as requiring the District to consider or adopt rules unless required by Chapter 190 of the Florida Statutes. Policies adopted by the District which do not consist of rates, fees, rentals or other monetary charges may be, but are not required to be, implemented through rulemaking proceedings.
- (2) <u>Notice of Rule Development.</u>
  - (a) Except when the intended action is the repeal of a Rule, the District shall provide notice of the development of a proposed rule by publication of a Notice of Rule Development in a newspaper of general circulation in the District before providing notice of a proposed rule as required by section (3) of this Rule. Consequently, the Notice of Rule Development shall be published at least twenty-nine (29) days prior to the public hearing on the proposed Rule. The Notice of Rule Development shall indicate the subject area to be addressed by rule development, provide a short, plain explanation of the purpose and effect of the proposed rule, cite the specific legal authority for the proposed rule, and include a statement of how a person may promptly obtain, without cost, a copy of any preliminary draft, if available.
  - (b) All rules as drafted shall be consistent with Sections 120.54(1)(g) and 120.54(2)(b) of the Florida Statutes.

# (3) Notice of Proceedings and Proposed Rules.

(a) Prior to the adoption, amendment, or repeal of any rule other than an emergency rule, the District shall give notice of its intended action, setting forth a short, plain explanation of the purpose and effect of the proposed action, a reference to the specific rulemaking authority pursuant to which the rule is adopted, and a reference to the section or subsection of the Florida Statutes being implemented, interpreted, or made specific. The notice shall include a summary of the District's statement of the estimated regulatory costs, if one has been prepared, based on the factors set forth in Section 120.541(2) of the Florida Statutes, and a statement that any person who wishes to provide the District with a lower cost regulatory alternative as provided by Section 120.541(1), must do so in writing within

twenty-one (21) days after publication of the notice. The notice shall additionally include a statement that any affected person may request a public hearing by submitting a written request within twenty-one (21) days after the date of publication of the notice. Except when intended action is the repeal of a rule, the notice shall include a reference to both the date on which and the place where the Notice of Rule Development required by section (2) of this Rule appeared.

- (b) The notice shall be published in a newspaper of general circulation in the District and each county in which the District is located not less than twenty-eight (28) days prior to the intended action. The proposed rule shall be available for inspection and copying by the public at the time of the publication of notice.
- (c) The notice shall be mailed to all persons named in the proposed rule and to all persons who, at least fourteen (14) days prior to such mailing, have made requests of the District for advance notice of its rulemaking proceedings. Any person may file a written request with the District Manager to receive notice by mail of District proceedings to adopt, amend, or repeal a rule. Such persons must furnish a mailing address and may be required to pay the cost of copying and mailing.
- (4) <u>Rule Development Workshops.</u> Whenever requested in writing by any affected person, the District must either conduct a rule development workshop prior to proposing rules for adoption or the Chairperson must explain in writing why a workshop is unnecessary. The District may initiate a rule development workshop but is not required to do so.
- (5) Petitions to Initiate Rulemaking. All Petitions to Initiate Rulemaking proceedings must contain the name, address, and telephone number of the petitioner, the specific action requested, the specific reason for adoption, amendment, or repeal, the date submitted, the text of the proposed rule, and the facts showing that the petitioner is regulated by the District or has a substantial interest in the rulemaking. Not later than sixty (60) calendar days following the date of filing a petition, the Board shall initiate rulemaking proceedings or deny the petition with a written statement of its reasons for the denial. If the petition is directed to an existing policy that the District has not formally adopted as a rule, the District may, in its discretion, notice and hold a public hearing on the petition to consider the comments of the public directed to the policy, its scope and application, and to consider whether the public interest is served adequately by the application of the policy on a case-by-case basis, as contrasted with its formal adoption as a rule. However, this section shall not be construed as requiring the District to adopt a rule to replace a policy.

- (6) <u>Rulemaking Materials.</u> After the publication of the notice referenced in section
   (3) of this Rule, the Board shall make available for public inspection and shall provide, upon request and payment of the cost of copies, the following materials:
  - (a) The text of the proposed rule, or any amendment or repeal of any existing rules;
  - (b) A detailed written statement of the facts and circumstances justifying the proposed rule;
  - (c) A copy of the statement of estimated regulatory costs if required by Section 120.541 of the Florida Statutes; and
  - (d) The published notice.
- (7) Hearing. The District may, or, upon the written request of any affected person received within twenty-one (21) days after the date of publication of the notice described in section (3) of this Rule, shall, provide a public hearing for the presentation of evidence, argument, and oral statements, within the reasonable conditions and limitations imposed by the District to avoid duplication, irrelevant comments, unnecessary delay, or disruption of the proceedings. The District shall publish notice of the public hearing in a newspaper of general circulation within the District either in the text of the notice described in section (3) of this Rule or in a separate publication at least seven (7) days before the scheduled public hearing. The notice shall specify the date, time, and location of the public hearing, and the name, address, and telephone number of the District contact person who can provide information about the public hearing. Written statements may be submitted by any person prior to or at the public hearing. All timely submitted written statements shall be considered by the District and made part of the rulemaking record.
- (8) Emergency Rule Adoption. The Board may adopt an emergency rule if it finds that immediate danger to the public health, safety, or welfare exists which requires immediate action. Prior to the adoption of an emergency rule, the District Manager shall make reasonable efforts to notify a newspaper of general circulation in the District. Notice of emergency rules shall be published as soon as possible in a newspaper of general circulation in the District. The District may use any procedure which is fair under the circumstances in the adoption of an emergency rule as long as it protects the public interest as determined by the District and otherwise complies with these provisions.
- (9) <u>Negotiated Rulemaking.</u> The District may use negotiated rulemaking in developing and adopting rules pursuant to Section 120.54(2)(d) of the Florida Statutes, except that any notices required under Section 120.54(2)(d) of the

Florida Statutes, may be published in a newspaper of general circulation in the county in which the District is located.

- (10) <u>Rulemaking Record.</u> In all rulemaking proceedings, the District shall compile and maintain a rulemaking record. The record shall include, if applicable:
  - (a) The texts of the proposed rule and the adopted rule;
  - (b) All notices given for a proposed rule;
  - (c) Any statement of estimated regulatory costs for the rule;
  - (d) A written summary of hearings, if any, on the proposed rule;
  - (e) All written comments received by the District and responses to those written comments; and
  - (f) All notices and findings pertaining to an emergency rule.

# (11) <u>Petitions to Challenge Existing Rules.</u>

- (a) Any person substantially affected by a rule may seek an administrative determination of the invalidity of the rule on the ground that the rule is an invalid exercise of the District's authority.
- (b) The petition seeking an administrative determination must state with particularity the provisions alleged to be invalid with sufficient explanation of the facts or grounds for the alleged invalidity and facts sufficient to show that the person challenging a rule is substantially affected by it.
- (c) The petition shall be filed with the District. Within 10 days after receiving the petition, the Chairperson shall, if the petition complies with the requirements of subsection (b) of this section, designate any member of the Board (including the Chairperson), District Manager, District Counsel, or other person as a hearing officer who shall conduct a hearing within 30 days thereafter, unless the petition is withdrawn or a continuance is granted by agreement of the parties. The failure of the District to follow the applicable rulemaking procedures or requirements in this Rule shall be presumed to be material; however, the District may rebut this presumption by showing that the substantial interests of the petitioner and the fairness of the proceedings have not been impaired.
- (d) Within 30 days after the hearing, the hearing officer shall render a decision and state the reasons therefor in writing.

- (e) Hearings held under this section shall be de novo in nature. The petitioner has a burden of proving by a preponderance of the evidence that the existing rule is an invalid exercise of District authority as to the objections raised. The hearing officer may:
  - (i) Administer oaths and affirmations;
  - (ii) Rule upon offers of proof and receive relevant evidence;
  - (iii) Regulate the course of the hearing, including any pre-hearing matters;
  - (iv) Enter orders; and
  - (v) Make or receive offers of settlement, stipulation, and adjustment.
- (f) The petitioner and the District shall be adverse parties. Other substantially affected persons may join the proceedings as intervenors on appropriate terms which shall not unduly delay the proceedings.
- (12) <u>Variances and Waivers.</u> A "variance" means a decision by the District to grant a modification to all or part of the literal requirements of a rule to a person who is subject to the rule. A "waiver" means a decision by the District not to apply all or part of a rule to a person who is subject to the rule. Variances and waivers from District rules may be granted subject to the following:
  - (a) Variances and waivers shall be granted when the person subject to the rule demonstrates that the purpose of the underlying statute will be or has been achieved by other means by the person, and when application of the rule would create a substantial hardship or would violate principles of fairness. For purposes of this section, "substantial hardship" means a demonstrated economic, technological, legal, or other type of hardship to the person requesting the variance or waiver. For purposes of this section, "principles of fairness" are violated when the literal application of a rule affects a particular person in a manner significantly different from the way it affects other similarly situated persons who are subject to the rule.
  - (b) A person who is subject to regulation by a District Rule may file a petition with the District, requesting a variance or waiver from the District's Rule.
     Each petition shall specify:
    - (i) The rule from which a variance or waiver is requested;
    - (ii) The type of action requested;

- (iii) The specific facts that would justify a waiver or variance for the petitioner; and
- (iv) The reason why the variance or the waiver requested would serve the purposes of the underlying statute.
- (c) The District shall review the petition and may request only that information needed to clarify the petition or to answer new questions raised by or directly related to the petition. If the petitioner asserts that any request for additional information is not authorized by law or by Rule of the District, the District shall proceed, at the petitioner's written request, to process the petition.
- (d) The Board shall grant or deny a petition for variance or waiver and shall announce such disposition at a publicly held meeting of the Board, within ninety (90) days after receipt of the original petition, the last item of timely requested additional material, or the petitioner's written request to finish processing the petition. The District's statement granting or denying the petition shall contain a statement of the relevant facts and reasons supporting the District's action.
- (13) <u>Rates, Fees, Rentals and Other Charges.</u> All rates, fees, rentals, or other charges shall be subject to rulemaking proceedings. Policies adopted by the District which do not consist of rates, fees, rentals or other charges may be, but are not required to be, implemented through rulemaking proceedings.

Specific Authority: §§ 190.011(5), 190.011(15), 190.035, Fla. Stat. Law Implemented: §§ 190.011(5), 190.035(2), Fla. Stat.

#### Rule 3.0 Competitive Purchase.

- (1) <u>Purpose and Scope.</u> In order to comply with Sections 190.033(1) through (3), 287.055 and 287.017 of the Florida Statutes, the following provisions shall apply to the purchase of Professional Services, insurance, construction contracts, design-build services, goods, supplies, and materials, Contractual Services, and maintenance services.
- (2) <u>Board Authorization</u>. Except in cases of an Emergency Purchase, a competitive purchase governed by these Rules shall only be undertaken after authorization by the Board.
- (3) <u>Definitions.</u>
  - (a) "Competitive Solicitation" means a formal, advertised procurement process, other than an Invitation to Bid, Request for Proposals, or Invitation to Negotiate, approved by the Board to purchase commodities and/or services which affords vendors fair treatment in the competition for award of a District purchase contract.
  - (b) "Continuing Contract" means a contract for Professional Services entered into in accordance with Section 287.055 of the Florida Statutes, between the District and a firm, whereby the firm provides Professional Services to the District for projects in which the costs do not exceed two million dollars (\$2,000,000), for a study activity when the fee for such Professional Services to the District does not exceed two hundred thousand dollars (\$200,000), or for work of a specified nature as outlined in the contract with the District, with no time limitation except that the contract must provide a termination clause (for example, a contract for general District engineering services). Firms providing Professional Services under Continuing Contracts shall not be required to bid against one another.
  - (c) "Contractual Service" means the rendering by a contractor of its time and effort rather than the furnishing of specific commodities. The term applies only to those services rendered by individuals and firms who are independent contractors. Contractual Services do not include auditing services, Maintenance Services, or Professional Services as defined in Section 287.055(2)(a) of the Florida Statutes, and these Rules. Contractual Services also do not include any contract for the furnishing of labor or materials for the construction, renovation, repair, modification, or demolition of any facility, building, portion of building, utility, park, parking lot, or structure or other improvement to real property entered into pursuant to Chapter 255 of the Florida Statutes, and Rules 3.5 or 3.6.

- (d) "Design-Build Contract" means a single contract with a Design-Build Firm for the design and construction of a public construction project.
- (e) "Design-Build Firm" means a partnership, corporation or other legal entity that:
  - Is certified under Section 489.119 of the Florida Statutes, to engage in contracting through a certified or registered general contractor or a certified or registered building contractor as the qualifying agent; or
  - (ii) Is certified under Section 471.023 of the Florida Statutes, to practice or to offer to practice engineering; certified under Section 481.219 of the Florida Statutes, to practice or to offer to practice architecture; or certified under Section 481.319 of the Florida Statutes, to practice or to offer to practice landscape architecture.
- "Design Criteria Package" means concise, performance-oriented drawings (f) or specifications for a public construction project. The purpose of the Design Criteria Package is to furnish sufficient information to permit Design-Build Firms to prepare a bid or a response to the District's Request for Proposals, or to permit the District to enter into a negotiated Design-Build Contract. The Design Criteria Package must specify performancebased criteria for the public construction project, including the legal description of the site, survey information concerning the site, interior space requirements, material quality standards, schematic layouts and conceptual design criteria of the project, cost or budget estimates, design and construction schedules, site development requirements, provisions for utilities, stormwater retention and disposal, and parking requirements applicable to the project. Design Criteria Packages shall require firms to submit information regarding the qualifications, availability, and past work of the firms, including the partners and members thereof.
- (g) "Design Criteria Professional" means a firm who holds a current certificate of registration under Chapter 481 of the Florida Statutes, to practice architecture or landscape architecture, or a firm who holds a current certificate as a registered engineer under Chapter 471 of the Florida Statutes, to practice engineering, and who is employed by or under contract to the District to provide professional architect services, landscape architect services, or engineering services in connection with the preparation of the Design Criteria Package.
- (h) "Emergency Purchase" means a purchase necessitated by a sudden unexpected turn of events (for example, acts of God, riot, fires, floods,

hurricanes, accidents, or any circumstances or cause beyond the control of the Board in the normal conduct of its business), where the Board finds that the delay incident to competitive purchase would be detrimental to the interests of the District. This includes, but is not limited to, instances where the time to competitively award the project will jeopardize the funding for the project, will materially increase the cost of the project, or will create an undue hardship on the public health, safety, or welfare.

- (i) "Invitation to Bid" is a written solicitation for sealed bids with the title, date, and hour of the public bid opening designated specifically and defining the commodity or service involved. It includes printed instructions prescribing conditions for bidding, qualification, evaluation criteria, and provides for a manual signature of an authorized representative. It may include one or more bid alternates.
- (j) "Invitation to Negotiate" means a written solicitation for competitive sealed replies to select one or more vendors with which to commence negotiations for the procurement of commodities or services.
- (k) "Negotiate" means to conduct legitimate, arm's length discussions and conferences to reach an agreement on a term or price.
- (I) "Professional Services" means those services within the scope of the practice of architecture, professional engineering, landscape architecture, or registered surveying and mapping, as defined by the laws of Florida, or those services performed by any architect, professional engineer, landscape architect, or registered surveyor and mapper, in connection with the firm's or individual's professional employment or practice.
- (m) "Proposal (or Reply or Response) Most Advantageous to the District" means, as determined in the sole discretion of the Board, the proposal, reply, or response that is:
  - Submitted by a person or firm capable and qualified in all respects to perform fully the contract requirements, who has the integrity and reliability to assure good faith performance;
  - The most responsive to the Request for Proposals, Invitation to Negotiate, or Competitive Solicitation as determined by the Board; and
  - (iii) For a cost to the District deemed by the Board to be reasonable.

- (n) "Purchase" means acquisition by sale, rent, lease, lease/purchase, or installment sale. It does not include transfer, sale, or exchange of goods, supplies, or materials between the District and any federal, state, regional or local governmental entity or political subdivision of the State of Florida.
- (o) "Request for Proposals" or "RFP" is a written solicitation for sealed proposals with the title, date, and hour of the public opening designated and requiring the manual signature of an authorized representative. It may provide general information, applicable laws and rules, statement of work, functional or general specifications, qualifications, proposal instructions, work detail analysis, and evaluation criteria as necessary.
- (p) "Responsive and Responsible Bidder" means an entity or individual that has submitted a bid that conforms in all material respects to the Invitation to Bid and has the capability in all respects to fully perform the contract requirements and the integrity and reliability that will assure good faith performance. "Responsive and Responsible Vendor" means an entity or individual that has submitted a proposal, reply, or response that conforms in all material respects to the Request for Proposals, Invitation to Negotiate, or Competitive Solicitation and has the capability in all respects to fully perform the contract requirements and the integrity and reliability that will assure good faith performance. In determining whether an entity or individual is a Responsive and Responsible Bidder (or Vendor), the District may consider, in addition to factors described in the Invitation to Bid, Request for Proposals, Invitation to Negotiate, or Competitive Solicitation, the following:
  - (i) The ability and adequacy of the professional personnel employed by the entity/individual;
  - (ii) The past performance of the entity/individual for the District and in other professional employment;
  - (iii) The willingness of the entity/individual to meet time and budget requirements;
  - (iv) The geographic location of the entity's/individual's headquarters or office in relation to the project;
  - (v) The recent, current, and projected workloads of the entity/individual;
  - (vi) The volume of work previously awarded to the entity/individual;

- (vii) Whether the cost components of the bid or proposal are appropriately balanced; and
- (viii) Whether the entity/individual is a certified minority business enterprise.
- (q) "Responsive Bid," "Responsive Proposal," "Responsive Reply," and "Responsive Response" all mean a bid, proposal, reply, or response which conforms in all material respects to the specifications and conditions in the Invitation to Bid, Request for Proposals, Invitations to Negotiate, or Competitive Solicitation document and these Rules, and the cost components of which, if any, are appropriately balanced. A bid, proposal, reply or response is not responsive if the person or firm submitting it fails to meet any material requirement relating to the qualifications, financial stability, or licensing of the bidder.

Specific Authority: §§ 190.011(5), 190.011(15), Fla. Stat. Law Implemented: §§ 190.033, 255.20, 287.055, Fla. Stat.

### Rule 3.1 Procedure Under the Consultants' Competitive Negotiations Act.

- (1) Scope. The following procedures are adopted for the selection of firms or individuals to provide Professional Services exceeding the thresholds herein described, for the negotiation of such contracts, and to provide for protest of actions of the Board under this Rule. As used in this Rule, "Project" means that fixed capital outlay study or planning activity when basic construction cost is estimated by the District to exceed the threshold amount provided in Section 287.017 of the Florida Statutes, for CATEGORY FIVE, or for a planning study activity when the fee for Professional Services is estimated by the District to exceed the threshold amount provided the threshold amount provided in Section 287.017 for CATEGORY TWO, as such categories may be amended or adjusted from time to time.
- (2) <u>Qualifying Procedures.</u> In order to be eligible to provide Professional Services to the District, a consultant must, at the time of receipt of the firm's qualification submittal:
  - (a) Hold all required applicable state professional licenses in good standing;
  - (b) Hold all required applicable federal licenses in good standing, if any;
  - (c) Hold a current and active Florida corporate charter or be authorized to do business in the State of Florida in accordance with Chapter 607 of the Florida Statutes, if the consultant is a corporation; and
  - (d) Meet any qualification requirements set forth in the District's Request for Qualifications.

Evidence of compliance with this Rule may be submitted with the qualifications, if requested by the District. In addition, evidence of compliance must be submitted any time requested by the District.

(3) <u>Public Announcement.</u> Except in cases of valid public emergencies as certified by the Board, the District shall announce each occasion when Professional Services are required for a Project or a Continuing Contract by publishing a notice providing a general description of the Project, or the nature of the Continuing Contract, and the method for interested consultants to apply for consideration. The notice shall appear in at least one (1) newspaper of general circulation in the District and in such other places as the District deems appropriate. The notice must allow at least fourteen (14) days for submittal of qualifications from the date of publication. The District may maintain lists of consultants interested in receiving such notices. These consultants are encouraged to submit annually statements of qualifications and performance data. The District shall make reasonable efforts to provide copies of any notices to such consultants, but the failure to do so shall not give

such consultants any bid protest or other rights or otherwise disqualify any otherwise valid procurement process. The Board has the right to reject any and all qualifications, and such reservation shall be included in the published notice. Consultants not receiving a contract award shall not be entitled to recover from the District any costs of qualification package preparation or submittal.

## (4) <u>Competitive Selection.</u>

- (a) The Board shall review and evaluate the data submitted in response to the notice described in section (3) of this Rule regarding qualifications and performance ability, as well as any statements of qualifications on file. The Board shall conduct discussions with, and may require public presentation by consultants regarding their qualifications, approach to the Project, and ability to furnish the required services. The Board shall then select and list the consultants, in order of preference, deemed to be the most highly capable and qualified to perform the required Professional Services, after considering these and other appropriate criteria:
  - (i) The ability and adequacy of the professional personnel employed by each consultant;
  - (ii) Whether a consultant is a certified minority business enterprise;
  - (iii) Each consultant's past performance;
  - (iv) The willingness of each consultant to meet time and budget requirements;
  - (v) The geographic location of each consultant's headquarters, office and personnel in relation to the project;
  - (vi) The recent, current, and projected workloads of each consultant; and
  - (vii) The volume of work previously awarded to each consultant by the District.
- (b) Nothing in these Rules shall prevent the District from evaluating and eventually selecting a consultant if less than three (3) Responsive qualification packages, including packages indicating a desire not to provide Professional Services on a given Project, are received.
- (c) If the selection process is administered by any person or committee other than the full Board, the selection made will be presented to the full Board

with a recommendation that competitive negotiations be instituted with the selected firms in order of preference listed.

(d) Notice of the rankings adopted by the Board, including the rejection of some or all qualification packages, shall be provided in writing to all consultants by United States Mail, hand delivery, facsimile, or overnight delivery service. The notice shall include the following statement: "Failure to file a protest within the time prescribed in Rule 3.11 of the Rules of the District shall constitute a waiver of proceedings under those Rules," or wording to that effect. Protests of the District's ranking decisions under this Rule shall be in accordance with the procedures set forth in Rule 3.11.

# (5) <u>Competitive Negotiation.</u>

- (a) After the Board has authorized the beginning of competitive negotiations, the District may begin such negotiations with the firm listed as most qualified to perform the required Professional Services at a rate or amount of compensation which the Board determines is fair, competitive, and reasonable.
- (b) In negotiating a lump-sum or cost-plus-a-fixed-fee professional contract for more than the threshold amount provided in Section 287.017 of the Florida Statutes, for CATEGORY FOUR, the firm receiving the award shall be required to execute a truth-in-negotiation certificate stating that "wage rates and other factual unit costs supporting the compensation are accurate, complete and current at the time of contracting." In addition, any professional service contract under which such a certificate is required, shall contain a provision that "the original contract price and any additions thereto, shall be adjusted to exclude any significant sums by which the Board determines the contract price was increased due to inaccurate, incomplete, or noncurrent wage rates and other factual unit costs."
- (c) Should the District be unable to negotiate a satisfactory agreement with the firm determined to be the most qualified at a price deemed by the District to be fair, competitive, and reasonable, then negotiations with that firm shall be terminated and the District shall immediately begin negotiations with the second most qualified firm. If a satisfactory agreement with the second firm cannot be reached, those negotiations shall be terminated and negotiations with the third most qualified firm shall be undertaken.
- (d) Should the District be unable to negotiate a satisfactory agreement with one of the top three (3) ranked consultants, additional firms shall be

selected by the District, in order of their competence and qualifications. Negotiations shall continue, beginning with the first-named firm on the list, until an agreement is reached or the list of firms is exhausted.

- (6) <u>Contracts; Public Records.</u> In accordance with Florida law, each contract entered into pursuant to this Rule shall include provisions required by law that require the contractor to comply with public records laws.
- (7) <u>Continuing Contract.</u> Nothing in this Rule shall prohibit a Continuing Contract between a consultant and the District.
- (8) <u>Emergency Purchase</u>. The District may make an Emergency Purchase without complying with these Rules. The fact that an Emergency Purchase has occurred or is necessary shall be noted in the minutes of the next Board meeting.

Specific Authority: §§ 190.011(5), 190.011(15), Fla. Stat. Law Implemented: §§ 119.0701, 190.011(3), 190.033, 287.055, Fla. Stat.

## Rule 3.2 Procedure Regarding Auditor Selection.

In order to comply with the requirements of Section 218.391 of the Florida Statutes, the following procedures are outlined for selection of firms or individuals to provide Auditing Services and for the negotiation of such contracts. For audits required under Chapter 190 of the Florida Statutes but not meeting the thresholds of Chapter 218 of the Florida Statutes, the District need not follow these procedures but may proceed with the selection of a firm or individual to provide Auditing Services and for the negotiation of such contracts in the manner the Board determines is in the best interests of the District.

- (1) <u>Definitions.</u>
  - (a) "Auditing Services" means those services within the scope of the practice of a certified public accounting firm licensed under Chapter 473 of the Florida Statutes, and qualified to conduct audits in accordance with government auditing standards as adopted by the Florida Board of Accountancy.
  - (b) "Committee" means the auditor selection committee appointed by the Board as described in section (2) of this Rule.
- (2) <u>Establishment of Auditor Selection Committee.</u> Prior to a public announcement under section (4) of this Rule that Auditing Services are required, the Board shall establish an auditor selection committee ("Committee"), the primary purpose of which is to assist the Board in selecting an auditor to conduct the annual financial audit required by Section 218.39 of the Florida Statutes. The Committee shall include at least three individuals, at least one of which must also be a member of the Board. The establishment and selection of the Committee must be conducted at a publicly noticed and held meeting of the Board. The Chairperson of the Committee must be a member of the Board. An employee, a chief executive officer, or a chief financial officer of the District may not serve as a member of the Committee; provided however such individual may serve the Committee in an advisory capacity.
- (3) <u>Establishment of Minimum Qualifications and Evaluation Criteria.</u> Prior to a public announcement under section (4) of this Rule that Auditing Services are required, the Committee shall meet at a publicly noticed meeting to establish minimum qualifications and factors to use for the evaluation of Auditing Services to be provided by a certified public accounting firm licensed under Chapter 473 of the Florida Statutes, and qualified to conduct audits in accordance with government auditing standards as adopted by the Florida Board of Accountancy.

- (a) <u>Minimum Qualifications.</u> In order to be eligible to submit a proposal, a firm must, at all relevant times including the time of receipt of the proposal by the District:
  - (i) Hold all required applicable state professional licenses in good standing;
  - (ii) Hold all required applicable federal licenses in good standing, if any;
  - (iii) Hold a current and active Florida corporate charter or be authorized to do business in the State of Florida in accordance with Chapter 607 of the Florida Statutes, if the proposer is a corporation; and
  - (iv) Meet any pre-qualification requirements established by the Committee and set forth in the RFP or other specifications.

If requested in the RFP or other specifications, evidence of compliance with the minimum qualifications as established by the Committee must be submitted with the proposal.

- (b) Evaluation Criteria. The factors established for the evaluation of Auditing Services by the Committee shall include, but are not limited to:
  - (i) Ability of personnel;
  - (ii) Experience;
  - (iii) Ability to furnish the required services; and
  - (iv) Such other factors as may be determined by the Committee to be applicable to its particular requirements.

The Committee may also choose to consider compensation as a factor. If the Committee establishes compensation as one of the factors, compensation shall not be the sole or predominant factor used to evaluate proposals.

(4) <u>Public Announcement.</u> After identifying the factors to be used in evaluating the proposals for Auditing Services as set forth in section (3) of this Rule, the Committee shall publicly announce the opportunity to provide Auditing Services. Such public announcement shall include a brief description of the audit and how interested firms can apply for consideration and obtain the RFP. The notice shall appear in at least one (1) newspaper of general circulation in the District and the

county in which the District is located. The public announcement shall allow for at least seven (7) days for the submission of proposals.

- (5) <u>Request for Proposals.</u> The Committee shall provide interested firms with a Request for Proposals ("RFP"). The RFP shall provide information on how proposals are to be evaluated and such other information the Committee determines is necessary for the firm to prepare a proposal. The RFP shall state the time and place for submitting proposals.
- (6) <u>Committee's Evaluation of Proposals and Recommendation.</u> The Committee shall meet at a publicly held meeting that is publicly noticed for a reasonable time in advance of the meeting to evaluate all qualified proposals and may, as part of the evaluation, require that each interested firm provide a public presentation where the Committee may conduct discussions with the firm, and where the firm may present information, regarding the firm's qualifications. At the public meeting, the Committee shall rank and recommend in order of preference no fewer than three firms deemed to be the most highly qualified to perform the required services after considering the factors established pursuant to subsection (3)(b) of this Rule. If fewer than three firms respond to the RFP or if no firms respond to the RFP, the Committee shall recommend such firm as it deems to be the most highly qualified. Notwithstanding the foregoing, the Committee may recommend that any and all proposals be rejected.
- (7) <u>Board Selection of Auditor.</u>
  - (a) Where compensation was not selected as a factor used in evaluating the proposals, the Board shall negotiate with the firm ranked first and inquire of that firm as to the basis of compensation. If the Board is unable to negotiate a satisfactory agreement with the first ranked firm at a price deemed by the Board to be fair, competitive, and reasonable, then negotiations with that firm shall be terminated and the Board shall immediately begin negotiations with the second ranked firm. lf a satisfactory agreement with the second ranked firm cannot be reached, those negotiations shall be terminated and negotiations with the third ranked firm shall be undertaken. The Board may reopen formal negotiations with any one of the three top-ranked firms, but it may not negotiate with more than one firm at a time. If the Board is unable to negotiate a satisfactory agreement with any of the selected firms, the Committee shall recommend additional firms in order of the firms' respective competence and qualifications. Negotiations shall continue, beginning with the first-named firm on the list, until an agreement is reached or the list of firms is exhausted.

- (b) Where compensation was selected as a factor used in evaluating the proposals, the Board shall select the highest-ranked qualified firm or document in its public records the reason for not selecting the highest-ranked qualified firm.
- (c) In negotiations with firms under this Rule, the Board may allow the District Manager, District Counsel, or other designee to conduct negotiations on its behalf.
- (d) Notwithstanding the foregoing, the Board may reject any or all proposals. The Board shall not consider any proposal, or enter into any contract for Auditing Services, unless the proposed agreed-upon compensation is reasonable to satisfy the requirements of Section 218.39 of the Florida Statutes, and the needs of the District.
- (8) <u>Contract.</u> Any agreement reached under this Rule shall be evidenced by a written contract, which may take the form of an engagement letter signed and executed by both parties. The written contract shall include all provisions and conditions of the procurement of such services and shall include, at a minimum, the following:
  - (a) A provision specifying the services to be provided and fees or other compensation for such services;
  - (b) A provision requiring that invoices for fees or other compensation be submitted in sufficient detail to demonstrate compliance with the terms of the contract;
  - (c) A provision setting forth deadlines for the auditor to submit a preliminary draft audit report to the District for review and to submit a final audit report no later than June 30 of the fiscal year that follows the fiscal year for which the audit is being conducted;
  - (d) A provision specifying the contract period, including renewals, and conditions under which the contract may be terminated or renewed. The maximum contract period including renewals shall be five (5) years. A renewal may be done without the use of the auditor selection procedures provided in this Rule but must be in writing.
  - (e) Provisions required by law that require the auditor to comply with public records laws.
- (9) <u>Notice of Award.</u> Once a negotiated agreement with a firm or individual is reached, or the Board authorizes the execution of an agreement with a firm where compensation was a factor in the evaluation of proposals, notice of the intent to

award, including the rejection of some or all proposals, shall be provided in writing to all proposers by United States Mail, hand delivery, facsimile, or overnight delivery service. The notice shall include the following statement: "Failure to file a protest within the time prescribed in Rule 3.11 of the Rules of the District shall constitute a waiver of proceedings under those Rules," or wording to that effect. Protests regarding the award of contracts under this Rule shall be as provided for in Rule 3.11. No proposer shall be entitled to recover any costs of proposal preparation or submittal from the District.

Specific Authority: §§ 190.011(5), 190.011(15), Fla. Stat. Law Implemented: §§ 119.0701, 218.33, 218.391, Fla. Stat.

### Rule 3.3 Purchase of Insurance.

- (1) <u>Scope.</u> The purchases of life, health, accident, hospitalization, legal expense, or annuity insurance, or all of any kinds of such insurance for the officers and employees of the District, and for health, accident, hospitalization, and legal expenses upon a group insurance plan by the District, shall be governed by this Rule. This Rule does not apply to the purchase of any other type of insurance by the District, including but not limited to liability insurance, property insurance, and directors and officers insurance. Nothing in this Rule shall require the District to purchase insurance.
- (2) <u>Procedure.</u> For a purchase of insurance within the scope of these Rules, the following procedure shall be followed:
  - (a) The Board shall cause to be prepared a Notice of Invitation to Bid.
  - (b) Notice of the Invitation to Bid shall be advertised at least once in a newspaper of general circulation within the District. The notice shall allow at least fourteen (14) days for submittal of bids.
  - (c) The District may maintain a list of persons interested in receiving notices of Invitations to Bid. The District shall make reasonable efforts to provide copies of any notices to such persons, but the failure to do so shall not give such consultants any bid protest or other rights or otherwise disqualify any otherwise valid procurement process.
  - (d) Bids shall be opened at the time and place noted in the Invitation to Bid.
  - (e) If only one (1) response to an Invitation is received, the District may proceed with the purchase. If no response to an Invitation to Bid is received, the District may take whatever steps are reasonably necessary in order to proceed with the purchase.
  - (f) The Board has the right to reject any and all bids and such reservations shall be included in all solicitations and advertisements.
  - (g) Simultaneously with the review of the submitted bids, the District may undertake negotiations with those companies that have submitted reasonable and timely bids and, in the opinion of the District, are fully qualified and capable of meeting all services and requirements. Bid responses shall be evaluated in accordance with the specifications and criteria contained in the Invitation to Bid; in addition, the total cost to the District, the cost, if any, to the District officers, employees, or their dependents, the geographic location of the company's headquarters and

offices in relation to the District, and the ability of the company to guarantee premium stability may be considered. A contract to purchase insurance shall be awarded to that company whose response to the Invitation to Bid best meets the overall needs of the District, its officers, employees, and/or dependents.

(h) Notice of the intent to award, including rejection of some or all bids, shall be provided in writing to all bidders by United States Mail, by hand delivery, or by overnight delivery service. The notice shall include the following statement: "Failure to file a protest within the time prescribed in Rule 3.11 of the Rules of the District shall constitute a waiver of proceedings under those Rules," or wording to that effect. Protests of the District's procurement of insurance under this Rule shall be in accordance with the procedures set forth in Rule 3.11.

Specific Authority: §§ 190.011(5), 190.011(15), Fla. Stat. Law Implemented: § 112.08, Fla. Stat.

### Rule 3.4 Pre-qualification

- (1) <u>Scope.</u> In its discretion, the District may undertake a pre-qualification process in accordance with this Rule for vendors to provide construction services, goods, supplies, and materials, Contractual Services, and maintenance services.
- (2) <u>Procedure.</u> When the District seeks to pre-qualify vendors, the following procedures shall apply:
  - (a) The Board shall cause to be prepared a Request for Qualifications.
  - (b) For construction services exceeding the thresholds described in Section 255.20 of the Florida Statutes, the Board must advertise the proposed prequalification criteria and procedures and allow at least seven (7) days notice of the public hearing for comments on such pre-qualification criteria and procedures. At such public hearing, potential vendors may object to such pre-qualification criteria and procedures. Following such public hearing, the Board shall formally adopt pre-qualification criteria and procedures prior to the advertisement of the Request for Qualifications for construction services.
  - (c) The Request for Qualifications shall be advertised at least once in a newspaper of general circulation within the District and within the county in which the District is located. The notice shall allow at least seven (7) days for submittal of qualifications for goods, supplies and materials, Contractual Services, maintenance services, and construction services under two hundred fifty thousand dollars (\$250,000). The notice shall allow at least twenty-one (21) days for submittal of qualifications for construction services estimated to cost over two hundred fifty thousand dollars (\$250,000) and thirty (30) days for construction services estimated to cost over five hundred thousand dollars (\$500,000).
  - (d) The District may maintain lists of persons interested in receiving notices of Requests for Qualifications. The District shall make a good faith effort to provide written notice, by electronic mail, United States Mail, hand delivery, or facsimile, to persons who provide their name and address to the District Manager for inclusion on the list. However, failure of a person to receive the notice shall not invalidate any pre-qualification determination or contract awarded in accordance with these Rules and shall not be a basis for a protest of any pre-qualification determination or contract award.
  - (e) If the District has pre-qualified vendors for a particular category of purchase, at the option of the District, only those persons who have been

pre-qualified will be eligible to submit bids, proposals, replies or responses in response to the applicable Invitation to Bid, Request for Proposals, Invitation to Negotiate, or Competitive Solicitation.

- (f) In order to be eligible to submit qualifications, a firm or individual must, at the time of receipt of the qualifications:
  - (i) Hold all required applicable state professional licenses in good standing;
  - (ii) Hold all required applicable federal licenses in good standing, if any;
  - (iii) Hold a current and active Florida corporate charter or be authorized to do business in the State of Florida in accordance with Chapter 607 of the Florida Statutes, if the vendor is a corporation; and
  - (iv) Meet any special pre-qualification requirements set forth in the Request for Qualifications.

Evidence of compliance with these Rules must be submitted with the qualifications if required by the District. Failure to submit evidence of compliance when required may be grounds for rejection of the qualifications.

- (g) Qualifications shall be presented to the Board, or a committee appointed by the Board, for evaluation in accordance with the Request for Qualifications and this Rule. Minor variations in the qualifications may be waived by the Board. A variation is minor if waiver of the variation does not create a competitive advantage or disadvantage of a material nature.
- (h) All vendors determined by the District to meet the pre-qualification requirements shall be pre-qualified. To assure full understanding of the responsiveness to the requirements contained in a Request for Qualifications, discussions may be conducted with qualified vendors. Vendors shall be accorded fair treatment prior to the submittal date with respect to any opportunity for discussion and revision of qualifications. For construction services, any contractor pre-qualified and considered eligible by the Department of Transportation to bid to perform the type of work the project entails shall be presumed to be qualified to perform the project.

(i) The Board shall have the right to reject all qualifications if there are not enough to be competitive or if rejection is determined to be in the best interest of the District. No vendor shall be entitled to recover any costs of qualification preparation or submittal from the District.

(j) Notice of intent to pre-qualify, including rejection of some or all qualifications, shall be provided in writing to all vendors by United States Mail, electronic mail, hand delivery, facsimile, or overnight delivery service. The notice shall include the following statement: "Failure to file a protest within the time prescribed in Rule 3.11 of the Rules of the District shall constitute a waiver of proceedings under those Rules," or wording to that effect. Protests of the District's pre-qualification decisions under this Rule shall be in accordance with the procedures set forth in Rule 3.11; provided however, protests related to the pre-qualification criteria and procedures for construction services shall be resolved in accordance with section (2)(b) of this Rule and Section 255.20(1)(b) of the Florida Statutes.

# (3) <u>Suspension, Revocation, or Denial of Qualification</u>

- (a) The District, for good cause, may deny, suspend, or revoke a prequalified vendor's pre-qualified status. A suspension, revocation, or denial for good cause shall prohibit the vendor from bidding on any District construction contract for which qualification is required, shall constitute a determination of non-responsibility to bid on any other District construction or maintenance contract, and shall prohibit the vendor from acting as a material supplier or subcontractor on any District contract or project during the period of suspension, revocation, or denial. Good cause shall include the following:
  - i. One of the circumstances specified under Section 337.16(2), Fla. Stat., has occurred.
  - ii. Affiliated contractors submitted more than one proposal for the same work. In this event the pre-qualified status of all of the affiliated bidders will be revoked, suspended, or denied. All bids of affiliated bidders will be rejected.
  - iii. The vendor made or submitted false, deceptive, or fraudulent statements, certifications, or materials in any claim for payment or any information required by any District contract.
  - iv. The vendor or its affiliate defaulted on any contract or a contract surety assumed control of financial responsibility for any contract of the vendor.

- v. The vendor's qualification to bid is suspended, revoked, or denied by any other public or semi-public entity, or the vendor has been the subject of a civil enforcement proceeding or settlement involving a public or semi-public entity.
- vi. The vendor failed to comply with contract or warranty requirements or failed to follow District direction in the performance of a contract.
- vii. The vendor failed to timely furnish all contract documents required by the contract specifications, special provisions, or by any state or federal statutes or regulations. If the vendor fails to furnish any of the subject contract documents by the expiration of the period of suspension, revocation, or denial set forth above, the vendor's pre-qualified status shall remain suspended, revoked, or denied until the documents are furnished.
- viii. The vendor failed to notify the District within 10 days of the vendor, or any of its affiliates, being declared in default or otherwise not completing work on a contract or being suspended from qualification to bid or denied qualification to bid by any other public or semi-public agency.
- ix. The vendor did not pay its subcontractors or suppliers in a timely manner or in compliance with contract documents.
- x. The vendor has demonstrated instances of poor or unsatisfactory performance, deficient management resulting in project delay, poor quality workmanship, a history of payment of liquidated damages, untimely completion of projects, uncooperative attitude, contract litigation, inflated claims or defaults.
- xi. An affiliate of the vendor has previously been determined by the District to be non-responsible, and the specified period of suspension, revocation, denial, or non-responsibility remains in effect.
- xii. The vendor or affiliate(s) has been convicted of a contract crime.
  - 1. The term "contract crime" means any violation of state or federal antitrust laws with respect to a public contract or any violation of any state or federal law involving fraud, bribery, collusion, conspiracy, or material misrepresentation with respect to a public contract.
  - 2. The term "convicted" or "conviction" means a finding of guilt or a conviction of a contract crime, with or without an

adjudication of guilt, in any federal or state trial court of record as a result of a jury verdict, nonjury trial, or entry of a plea of guilty or nolo contendere.

- (b) A denial, suspension, or revocation shall prohibit the vendor from being a subcontractor on District work during the period of denial, suspension, or revocation, except when a prime contractor's bid has used prices of a subcontractor who becomes disqualified after the bid, but before the request for authorization to sublet is presented.
- (c) The District shall inform the vendor in writing of its intent to deny, suspend, or revoke its pre-qualified status and inform the vendor of its right to a hearing, the procedure which must be followed, and the applicable time limits. If a hearing is requested within 10 days after the receipt of the notice of intent, the hearing shall be held within 30 days after receipt by the District of the request for the hearing. The decision shall be issued within 15 days after the hearing.
- (d) Such suspension or revocation shall not affect the vendor's obligations under any preexisting contract.
- (e) In the case of contract crimes, the vendor's pre-qualified status under this Rule shall be revoked indefinitely. For all violations of Rule 3.4(3)(a) other than for the vendor's conviction for contract crimes, the revocation, denial, or suspension of a vendor's pre-qualified status under this Rule shall be for a specific period of time based on the seriousness of the deficiency.

Examples of factors affecting the seriousness of a deficiency are:

- i. Impacts on project schedule, cost, or quality of work;
- ii. Unsafe conditions allowed to exist;
- iii. Complaints from the public;
- iv. Delay or interference with the bidding process;
- v. The potential for repetition;
- vi. Integrity of the public contracting process;
- vii. Effect on the health, safety, and welfare of the public.

Specific Authority: §§ 190.011(5), 190.011(15), Fla. Stat. Law Implemented: §§ 190.033, 255.0525, 255.20, Fla. Stat.

#### Rule 3.5 Construction Contracts, Not Design-Build.

- (1) <u>Scope.</u> All contracts for the construction or improvement of any building, structure, or other public construction works authorized by Chapter 190 of the Florida Statutes, the costs of which are estimated by the District in accordance with generally accepted cost accounting principles to be in excess of the threshold amount for applicability of Section 255.20 of the Florida Statutes, as that amount may be indexed or amended from time to time, shall be let under the terms of these Rules and the procedures of Section 255.20 of the Florida Statutes, as the same may be amended from time to time. A project shall not be divided solely to avoid the threshold bidding requirements.
- (2) <u>Procedure.</u> When a purchase of construction services is within the scope of this Rule, the following procedures shall apply:
  - (a) The Board shall cause to be prepared an Invitation to Bid, Request for Proposals, Invitation to Negotiate, or Competitive Solicitation.
  - (b) Notice of the Invitation to Bid, Request for Proposals, Invitation to Negotiate, or Competitive Solicitation shall be advertised at least once in a newspaper of general circulation in the District and in the county in which the District is located. The notice shall also include the amount of the bid bond, if one is required. The notice shall allow at least twenty-one (21) days for submittal of sealed bids, proposals, replies, or responses, unless the Board, for good cause, determines a shorter period of time is appropriate. Any project projected to cost more than five hundred thousand dollars (\$500,000) must be noticed at least thirty (30) days prior to the date for submittal of bids, proposals, replies, or responses. If the Board has previously pre-qualified contractors pursuant to Rule 3.4 and determined that only the contractors that have been pre-qualified will be permitted to submit bids, proposals, replies, and responses, the Notice of Invitation to Bid, Request for Proposals, Invitation to Negotiate, or Competitive Solicitation need not be published. Instead, the Notice of Invitation to Bid, Request for Proposals, Invitation to Negotiate, or Competitive Solicitation shall be sent to the pre-qualified contractors by United States Mail, hand delivery, facsimile, or overnight delivery service.
  - (c) The District may maintain lists of persons interested in receiving notices of Invitations to Bid, Requests for Proposals, Invitations to Negotiate, and Competitive Solicitations. The District shall make a good faith effort to provide written notice, by electronic mail, United States Mail, hand delivery, or facsimile, to persons who provide their name and address to the District Manager for inclusion on the list. However, failure of a person to receive the notice shall not invalidate any contract awarded in

accordance with this Rule and shall not be a basis for a protest of any contract award.

- (d) If the District has pre-qualified providers of construction services, then, at the option of the District, only those persons who have been pre-qualified will be eligible to submit bids, proposals, replies, or responses to Invitations to Bid, Requests for Proposals, Invitations to Negotiate, and Competitive Solicitations.
- (e) In order to be eligible to submit a bid, proposal, reply, or response, a firm or individual must, at the time of receipt of the bids, proposals, replies, or responses:
  - (i) Hold all required applicable state professional licenses in good standing;
  - (ii) Hold all required applicable federal licenses in good standing, if any;
  - (iii) Hold a current and active Florida corporate charter or be authorized to do business in the State of Florida in accordance with Chapter 607 of the Florida Statutes, if the bidder is a corporation; and
  - (iv) Meet any special pre-qualification requirements set forth in the Invitation to Bid, Request for Proposals, Invitation to Negotiate, or Competitive Solicitation.

Any contractor that has been found guilty by a court of any violation of federal labor or employment tax laws regarding subjects including but not limited to, reemployment assistance, safety, tax withholding, worker's compensation, unemployment tax, social security and Medicare tax, wage or hour, or prevailing rate laws within the past 5 years may be considered ineligible by the District to submit a bid, response, or proposal for a District project.

Evidence of compliance with these Rules must be submitted with the bid, proposal, reply, or response, if required by the District. Failure to submit evidence of compliance when required may be grounds for rejection of the bid, proposal, reply, or response.

(f) Bids, proposals, replies, and responses, or the portions of which that include the price, shall be publicly opened at a meeting noticed in accordance with Rule 1.3, and at which at least one district representative

is present. The name of each bidder and the price submitted in the bid shall be announced at such meeting and shall be made available upon request. Minutes should be taken at the meeting and maintained by the District. Bids, proposals, replies, and responses shall be evaluated in accordance with the respective Invitation to Bid, Request for Proposals, Invitation to Negotiate, or Competitive Solicitation and these Rules. Minor variations in the bids, proposals, replies, or responses may be waived by the Board. A variation is minor if waiver of the variation does not create a competitive advantage or disadvantage of a material nature. Mistakes in arithmetic extension of pricing may be corrected by the Board. Bids and proposals may not be modified or supplemented after opening; provided however, additional information may be requested and/or provided to evidence compliance, make non-material modifications, clarifications, or supplementations, and as otherwise permitted by Florida law.

- (g) The lowest Responsive Bid submitted by a Responsive and Responsible Bidder in response to an Invitation to Bid shall be accepted. In relation to a Request for Proposals, Invitation to Negotiate, or Competitive Solicitation, the Board shall select the Responsive Proposal, Reply, or Response submitted by a Responsive and Responsible Vendor which is most advantageous to the District. To assure full understanding of the responsiveness to the solicitation requirements contained in a Request for Proposals, Invitation to Negotiate, or Competitive Solicitation, discussions may be conducted with qualified vendors. Vendors shall be accorded fair treatment prior to the submittal date with respect to any opportunity for discussion, preparation, and revision of bids, proposals, replies, and responses.
- (h) The Board shall have the right to reject all bids, proposals, replies, or responses because they exceed the amount of funds budgeted for the purchase, if there are not enough to be competitive, or if rejection is determined to be in the best interest of the District. No contractor shall be entitled to recover any costs of bid, proposal, response, or reply preparation or submittal from the District.
- (i) The Board may require potential contractors to furnish bid bonds, performance bonds, and/or other bonds with a responsible surety to be approved by the Board.
- (j) Notice of intent to award, including rejection of some or all bids, proposals, replies, or responses, shall be provided in writing to all contractors by United States Mail, hand delivery, facsimile, or overnight delivery service. The notice shall include the following statement: "Failure to file a protest within the time prescribed in Rule 3.11 of the Rules of the District shall

constitute a waiver of proceedings under those Rules," or wording to that effect. Protests of the District's purchase of construction services under this Rule shall be in accordance with the procedures set forth in Rule 3.11.

- (k) If less than three (3) Responsive Bids, Proposals, Replies, or Responses are received, the District may purchase construction services or may reject the bids, proposals, replies, or responses for a lack of competitiveness. If no Responsive Bid, Proposal, Reply, or Response is received, the District may proceed with the procurement of construction services, in the manner the Board determines is in the best interests of the District, which may include but is not limited to a direct purchase of the construction services without further competitive selection processes.
- (3) <u>Sole Source; Government.</u> Construction services that are only available from a single source are exempt from this Rule. Construction services provided by governmental agencies are exempt from this Rule. This Rule shall not apply to the purchase of construction services, which may include goods, supplies, or materials, that are purchased under a federal, state, or local government contract that has been competitively procured by such federal, state, or local government in a manner consistent with the material procurement requirements of these Rules. A contract for construction services is exempt from this Rule if state or federal law prescribes with whom the District must contract or if the rate of payment is established during the appropriation process.
- (4) <u>Contracts; Public Records.</u> In accordance with Florida law, each contract entered into pursuant to this Rule shall include provisions required by law that require the contractor to comply with public records laws.
- (5) <u>Emergency Purchases.</u> The District may make an Emergency Purchase without complying with these rules. The fact that an Emergency Purchase has occurred or is necessary shall be noted in the minutes of the next Board Meeting.
- (6) <u>Exceptions.</u> This Rule is inapplicable when:
  - (a) The project is undertaken as repair or maintenance of an existing public facility;
  - (b) The funding source of the project will be diminished or lost because the time required to competitively award the project after the funds become available exceeds the time within which the funding source must be spent;
  - (c) The District has competitively awarded a project and the contractor has abandoned the project or the District has terminated the contract; or

(d) The District, after public notice, conducts a public meeting under Section 286.011 of the Florida Statutes, and finds by a majority vote of the Board that it is in the public's best interest to perform the project using its own services, employees, and equipment.

Specific Authority: §§ 190.011(5), 190.011(15), Fla. Stat.

Law Implemented: §§ 119.0701, 189.053, 190.033, 255.0518, 255.0525, 255.20, 287.055, Fla. Stat. Rule 3.6 Construction Contracts, Design-Build.

- (1) <u>Scope.</u> The District may utilize Design-Build Contracts for any public construction project for which the Board determines that use of such contract is in the best interest of the District. When letting a Design-Build Contract, the District shall use the following procedure:
- (2) <u>Procedure.</u>
  - (a) The District shall utilize a Design Criteria Professional meeting the requirements of Section 287.055(2)(k) of the Florida Statutes, when developing a Design Criteria Package, evaluating the proposals and qualifications submitted by Design-Build Firms, and determining compliance of the project construction with the Design Criteria Package. The Design Criteria Professional may be an employee of the District, may be the District Engineer selected by the District pursuant to Section 287.055 of the Florida Statutes, or may be retained pursuant to Rule 3.1. The Design Criteria Professional is not eligible to render services under a Design-Build Contract executed pursuant to the Design Criteria Package.
  - (b) A Design Criteria Package for the construction project shall be prepared and sealed by the Design Criteria Professional. If the project utilizes existing plans, the Design Criteria Professional shall create a Design Criteria Package by supplementing the plans with project specific requirements, if any.
  - (c) The Board may either choose to award the Design-Build Contract pursuant to the competitive proposal selection process set forth in Section 287.055(9) of the Florida Statutes, or pursuant to the qualifications-based selection process pursuant to Rule 3.1.
    - <u>Qualifications-Based Selection.</u> If the process set forth in Rule 3.1 is utilized, subsequent to competitive negotiations, a guaranteed maximum price and guaranteed completion date shall be established.

- (ii) <u>Competitive Proposal-Based Selection.</u> If the competitive proposal selection process is utilized, the Board, in consultation with the Design Criteria Professional, shall establish the criteria, standards and procedures for the evaluation of Design-Build Proposals based on price, technical, and design aspects of the project, weighted for the project. After a Design Criteria Package and the standards and procedures for evaluation of proposals have been developed, competitive proposals from qualified firms shall be solicited pursuant to the design criteria by the following procedure:
  - A Request for Proposals shall be advertised at least once in a newspaper of general circulation in the county in which the District is located. The notice shall allow at least twenty-one (21) days for submittal of sealed proposals, unless the Board, for good cause, determines a shorter period of time is appropriate. Any project projected to cost more than five hundred thousand dollars (\$500,000) must be noticed at least thirty (30) days prior to the date for submittal of proposals.
  - 2. The District may maintain lists of persons interested in receiving notices of Requests for Proposals. The District shall make a good faith effort to provide written notice, by electronic mail, United States Mail, hand delivery, or facsimile, to persons who provide their name and address to the District Manager for inclusion on the list. However, failure of a person to receive the notice shall not invalidate any contract awarded in accordance with this Rule and shall not be a basis for a protest of any contract award.
  - 3. In order to be eligible to submit a proposal, a firm must, at the time of receipt of the proposals:
    - a. Hold the required applicable state professional licenses in good standing, as defined by Section 287.055(2)(h) of the Florida Statutes;
    - b. Hold all required applicable federal licenses in good standing, if any;
    - c. Hold a current and active Florida corporate charter or be authorized to do business in the State of Florida in accordance with Chapter 607 of the Florida Statutes, if the proposer is a corporation;

d. Meet any special pre-qualification requirements set forth in the Request for Proposals and Design Criteria Package.

Any contractor that has been found guilty by a court of any violation of federal labor or employment tax laws regarding subjects including but not limited to reemployment assistance, safety, tax withholding, worker's compensation, unemployment tax, social security and Medicare tax, wage or hour, or prevailing rate laws within the past 5 years may be considered ineligible by the District to submit a bid, response, or proposal for a District project.

Evidence of compliance with these Rules must be submitted with the proposal if required by the District. Failure to submit evidence of compliance when required may be grounds for rejection of the proposal.

- 4. The proposals, or the portions of which that include the price, shall be publicly opened at a meeting noticed in accordance with Rule 1.3, and at which at least one district representative is present. The name of each bidder and the price submitted in the bid shall be announced at such meeting and shall be made available upon request. Minutes should be taken at the meeting and maintained by In consultation with the Design Criteria the District. Professional, the Board shall evaluate the proposals received based on evaluation criteria and procedures established prior to the solicitation of proposals, including but not limited to gualifications, availability, and past work of the firms and the partners and members thereof. The Board shall then select no fewer than three (3) Design-Build Firms as the most qualified.
- 5. The Board shall have the right to reject all proposals if the proposals are too high, or rejection is determined to be in the best interest of the District. No vendor shall be entitled to recover any costs of proposal preparation or submittal from the District.
- 6. If less than three (3) Responsive Proposals are received, the District may purchase design-build services or may reject the proposals for lack of competitiveness. If no Responsive

Proposals are received, the District may proceed with the procurement of design-build services in the manner the Board determines is in the best interests of the District, which may include but is not limited to a direct purchase of the design-build services without further competitive selection processes.

- 7. Notice of the rankings adopted by the Board, including the rejection of some or all proposals, shall be provided in writing to all consultants by United States Mail, hand delivery, facsimile, or overnight delivery service. The notice shall include the following statement: "Failure to file a protest within the time prescribed in Rule 3.11 of the Rules of the District shall constitute a waiver of proceedings under those Rules," or wording to that effect. Protests of the District's rankings under this Rule shall be in accordance with the procedures set forth in Rule 3.11.
- 8. The Board shall negotiate a contract with the firm ranking the highest based on the evaluation standards and shall establish a price which the Board determines is fair, competitive and reasonable. Should the Board be unable to negotiate a satisfactory contract with the firm considered to be the most qualified at a price considered by the Board to be fair, competitive, and reasonable, negotiations with that firm must be terminated. The Board shall then undertake negotiations with the second most qualified firm, based on the ranking by the evaluation standards. Should the Board be unable to negotiate a satisfactory contract with the firm considered to be the second most qualified at a price considered by the Board to be fair, competitive, and reasonable, negotiations with that firm must be terminated. The Board shall then undertake negotiations with the third most gualified firm. Should the Board be unable to negotiate a satisfactory contract with the firm considered to be the third most qualified at a price considered by the Board to be fair, competitive, and reasonable, negotiations with that firm must be terminated. Should the Board be unable to negotiate a satisfactory contract with any of the selected firms, the Board shall select additional firms in order of their rankings based on the evaluation standards and continue negotiations until an agreement is reached or the list of firms is exhausted.

- 9. After the Board contracts with a firm, the firm shall bring to the Board for approval, detailed working drawings of the project.
- 10. The Design Criteria Professional shall evaluate the compliance of the detailed working drawings and project construction with the Design Criteria Package and shall provide the Board with a report of the same.
- (3) <u>Contracts; Public Records.</u> In accordance with Florida law, each contract entered into pursuant to this Rule shall include provisions required by law that require the contractor to comply with public records laws.
- (4) <u>Emergency Purchase.</u> The Board may, in case of public emergency, declare an emergency and immediately proceed with negotiations with the best qualified Design-Build Firm available at the time. The fact that an Emergency Purchase has occurred shall be noted in the minutes of the next Board meeting.
- (5) <u>Exceptions.</u> This Rule is inapplicable when:
  - (a) The project is undertaken as repair or maintenance of an existing public facility;
  - (b) The funding source of the project will be diminished or lost because the time required to competitively award the project after the funds become available exceeds the time within which the funding source must be spent;
  - (c) The District has competitively awarded a project and the contractor has abandoned the project or the District has terminated the contractor; or
  - (d) The District, after public notice, conducts a public meeting under Section 286.011 of the Florida Statutes, and finds by a majority vote of the Board that it is in the public's best interest to perform the project using its own services, employees, and equipment.

Specific Authority: §§ 190.011(5), 190.011(15), Fla. Stat. Law Implemented: §§ 119.0701, 189.053, 190.033, 255.0518, 255.0525, 255.20, 287.055, Fla. Stat.

# Rule 3.7 Payment and Performance Bonds.

- (1) <u>Scope.</u> This Rule shall apply to contracts for the construction of a public building, for the prosecution and completion of a public work, or for repairs upon a public building or public work and shall be construed in addition to terms prescribed by any other Rule that may also apply to such contracts.
- (2) <u>Required Bond.</u> Upon entering into a contract for any of the services described in section (1) of this Rule in excess of \$200,000, the Board should require that the contractor, before commencing the work, execute and record a payment and performance bond in an amount equal to the contract price. Notwithstanding the terms of the contract or any other law, the District may not make payment to the contractor until the contractor has provided to the District a certified copy of the recorded bond.
- (3) <u>Discretionary Bond.</u> At the discretion of the Board, upon entering into a contract for any of the services described in section (1) of this Rule for an amount not exceeding \$200,000, the contractor may be exempted from executing a payment and performance bond.

Specific Authority: §§ 190.011(5), 190.011(15), Fla. Stat. Law Implemented: § 255.05, Fla. Stat.

# Rule 3.8 Goods, Supplies, and Materials.

- (1) <u>Purpose and Scope.</u> All purchases of goods, supplies, or materials exceeding the amount provided in Section 287.017 of the Florida Statutes, for CATEGORY FOUR, shall be purchased under the terms of this Rule. Contracts for purchases of "goods, supplies, and materials" do not include printing, insurance, advertising, or legal notices. A contract involving goods, supplies, or materials plus maintenance services may, in the discretion of the Board, be treated as a contract for maintenance services. However, a purchase shall not be divided solely in order to avoid the threshold bidding requirements.
- (2) <u>Procedure.</u> When a purchase of goods, supplies, or materials is within the scope of this Rule, the following procedures shall apply:
  - (a) The Board shall cause to be prepared an Invitation to Bid, Request for Proposals, Invitation to Negotiate, or Competitive Solicitation.
  - (b) Notice of the Invitation to Bid, Request for Proposals, Invitation to Negotiate, or Competitive Solicitation shall be advertised at least once in a newspaper of general circulation within the District and within the county in which the District is located. The notice shall also include the amount of the bid bond, if one is required. The notice shall allow at least seven (7) days for submittal of bids, proposals, replies, or responses.
  - (c) The District may maintain lists of persons interested in receiving notices of Invitations to Bid, Requests for Proposals, Invitations to Negotiate, or Competitive Solicitations. The District shall make a good faith effort to provide written notice, by electronic mail, United States Mail, hand delivery, or facsimile, to persons who provide their name and address to the District Manager for inclusion on the list. However, failure of a person to receive the notice shall not invalidate any contract awarded in accordance with this Rule and shall not be a basis for a protest of any contract award.
  - (d) If the District has pre-qualified suppliers of goods, supplies, and materials, then, at the option of the District, only those persons who have been prequalified will be eligible to submit bids, proposals, replies, or responses.
  - (e) In order to be eligible to submit a bid, proposal, reply, or response, a firm or individual must, at the time of receipt of the bids, proposals, replies, or responses:
    - (i) Hold all required applicable state professional licenses in good standing;

- (ii) Hold all required applicable federal licenses in good standing, if any;
- (iii) Hold a current and active Florida corporate charter or be authorized to do business in the State of Florida in accordance with Chapter 607 of the Florida Statutes, if the vendor is a corporation; and
- (iv) Meet any special pre-qualification requirements set forth in the Invitation to Bid, Request for Proposals, Invitation to Negotiate, or Competitive Solicitation.

Evidence of compliance with these Rules must be submitted with the bid, proposal, reply or response if required by the District. Failure to submit evidence of compliance when required may be grounds for rejection of the bid, proposal, reply, or response.

Any firm or individual whose principal place of business is outside the State of Florida must also submit a written opinion of an attorney at law licensed to practice law in that foreign state, as to the preferences, if any or none, granted by the law of that foreign state to business entities whose principal places of business are in that foreign state, in the letting of any or all public contracts. Failure to submit such a written opinion or submission of a false or misleading written opinion may be grounds for rejection of the bid, proposal, reply, or response.

- (f) Bids, proposals, replies, and responses shall be publicly opened at the time and place noted on the Invitation to Bid, Request for Proposals, Invitation to Negotiate, or Competitive Solicitation. Bids, proposals, replies, and responses shall be evaluated in accordance with the respective Invitation to Bid, Request for Proposals, Invitation to Negotiate, or Competitive Solicitation, and this Rule. Minor variations in the bids, proposals, replies, or responses may be waived by the Board. A variation is minor if waiver of the variation does not create a competitive advantage or disadvantage of a material nature. Mistakes in arithmetic extension of pricing may be corrected by the Board. Bids and proposals may not be modified or supplemented after opening; provided however, additional information may be requested and/or provided to evidence compliance, make nonmaterial modifications, clarifications, or supplementations, and as otherwise permitted by Florida law.
- (g) The lowest Responsive Bid, after taking into account the preferences provided for in this subsection, submitted by a Responsive and Responsible Bidder in response to an Invitation to Bid, Request for Proposals, Invitation to Negotiate, or Competitive Solicitation shall be accepted. If the lowest

Responsive Bid is submitted by a Responsive and Responsible Bidder whose principal place of business is located in a foreign state which does not grant a preference in competitive purchase to businesses whose principal place of business are in that foreign state, the lowest Responsible and Responsive Bidder whose principal place of business is in the State of Florida shall be awarded a preference of five (5) percent. If the lowest Responsive Bid is submitted by a Responsive and Responsible Bidder whose principal place of business is located in a foreign state which grants a preference in competitive purchase to businesses whose principal place of business are in that foreign state, the lowest Responsible and Responsive Bidder whose principal place of business is in the State of Florida shall be awarded a preference equal to the preference granted by such foreign state.

To assure full understanding of the responsiveness to the solicitation requirements contained in an Invitation to Bid, Request for Proposals, Invitation to Negotiate, or Competitive Solicitation, discussions may be conducted with qualified vendors. Vendors shall be accorded fair treatment prior to the submittal date with respect to any opportunity for discussion, preparation, and revision of bids, proposals, replies, and responses.

- (h) The Board shall have the right to reject all bids, proposals, replies, or responses because they exceed the amount of funds budgeted for the purchase, if there are not enough to be competitive, or if rejection is determined to be in the best interest of the District. No vendor shall be entitled to recover any costs of bid, proposal, reply, or response preparation or submittal from the District.
- (i) The Board may require bidders and proposers to furnish bid bonds, performance bonds, and/or other bonds with a responsible surety to be approved by the Board.
- (j) Notice of intent to award, including rejection of some or all bids, proposals, replies, or responses shall be provided in writing to all vendors by United States Mail, hand delivery, facsimile, or overnight delivery service. The notice shall include the following statement: "Failure to file a protest within the time prescribed in Rule 3.11 of the Rules of the District shall constitute a waiver of proceedings under those Rules," or wording to that effect. Protests of the District's purchase of goods, supplies, and materials under this Rule shall be in accordance with the procedures set forth in Rule 3.11.

- (k) If less than three (3) Responsive Bids, Proposals, Replies, or Responses are received, the District may purchase goods, supplies, or materials, or may reject the bids, proposals, replies, or responses for a lack of competitiveness. If no Responsive Bid, Proposal, Reply, or Response is received, the District may proceed with the procurement of goods, supplies, and materials, in the manner the Board determines is in the best interests of the District, which may include but is not limited to a direct purchase of the goods, supplies, and materials without further competitive selection processes.
- (3) <u>Goods, Supplies, and Materials included in a Construction Contract Awarded</u> <u>Pursuant to Rule 3.5 or 3.6.</u> There may be occasions where the District has undergone the competitive purchase of construction services which contract may include the provision of goods, supplies, or materials. In that instance, the District may approve a change order to the contract and directly purchase the goods, supplies, and materials. Such purchase of goods, supplies, and materials deducted from a competitively purchased construction contract shall be exempt from this Rule.
- (4) <u>Exemption.</u> Goods, supplies, and materials that are only available from a single source are exempt from this Rule. Goods, supplies, and materials provided by governmental agencies are exempt from this Rule. A contract for goods, supplies, or materials is exempt from this Rule if state or federal law prescribes with whom the District must contract or if the rate of payment is established during the appropriation process. This Rule shall not apply to the purchase of goods, supplies or materials that are purchased under a federal, state, or local government contract that has been competitively procured by such federal, state, or local government in a manner consistent with the material procurement requirements of these Rules.
- (5) <u>Renewal.</u> Contracts for the purchase of goods, supplies, and/or materials subject to this Rule may be renewed for a maximum period of five (5) years.
- (6) <u>Emergency Purchases.</u> The District may make an Emergency Purchase without complying with these rules. The fact that an Emergency Purchase has occurred or is necessary shall be noted in the minutes of the next Board meeting.

Specific Authority: §§ 190.011(5), 190.011(15), Fla. Stat. Law Implemented: §§ 189.053, 190.033, 287.017, 287.084, Fla. Stat.

## Rule 3.9 Maintenance Services.

- (1) <u>Scope.</u> All contracts for maintenance of any District facility or project shall be set under the terms of this Rule if the cost exceeds the amount provided in Section 287.017 of the Florida Statutes, for CATEGORY FOUR. A contract involving goods, supplies, and materials plus maintenance services may, in the discretion of the Board, be treated as a contract for maintenance services. However, a purchase shall not be divided solely in order to avoid the threshold bidding requirements.
- (2) <u>Procedure.</u> When a purchase of maintenance services is within the scope of this Rule, the following procedures shall apply:
  - (a) The Board shall cause to be prepared an Invitation to Bid, Request for Proposals, Invitation to Negotiate, or Competitive Solicitation.
  - (b) Notice of the Invitation to Bid, Request for Proposals, Invitation to Negotiate, or Competitive Solicitation shall be advertised at least once in a newspaper of general circulation within the District and within the county in which the District is located. The notice shall also include the amount of the bid bond, if one is required. The notice shall allow at least seven (7) days for submittal of bids, proposals, replies, or responses.
  - (c) The District may maintain lists of persons interested in receiving notices of Invitations to Bid, Requests for Proposals, Invitations to Negotiate, and Competitive Solicitations. The District shall make a good faith effort to provide written notice, by electronic mail, United States Mail, hand delivery, or facsimile, to persons who provide their name and address to the District Manager for inclusion on the list. However, failure of a person to receive the notice shall not invalidate any contract awarded in accordance with this Rule and shall not be a basis for a protest of any contract award.
  - (d) If the District has pre-qualified suppliers of maintenance services, then, at the option of the District, only those persons who have been pre-qualified will be eligible to submit bids, proposals, replies, and responses.
  - (e) In order to be eligible to submit a bid, proposal, reply, or response, a firm or individual must, at the time of receipt of the bids, proposals, replies, or responses:
    - (i) Hold all required applicable state professional licenses in good standing;
    - (ii) Hold all required applicable federal licenses in good standing, if any;

- (iii) Hold a current and active Florida corporate charter or be authorized to do business in the State of Florida in accordance with Chapter 607 of the Florida Statutes, if the vendor is a corporation; and
- (iv) Meet any special pre-qualification requirements set forth in the Invitation to Bid, Request for Proposals, Invitation to Negotiate, or Competitive Solicitation.

Evidence of compliance with these Rules must be submitted with the bid, proposal, reply, or response if required by the District. Failure to submit evidence of compliance when required may be grounds for rejection of the bid, proposal, reply, or response.

- (f) Bids, proposals, replies, and responses shall be publicly opened at the time and place noted on the Invitation to Bid, Request for Proposals, Invitation to Negotiate, or Competitive Solicitation. Bids, proposals, replies, and responses shall be evaluated in accordance with the respective Invitation to Bid, Request for Proposals, Invitation to Negotiate, or Competitive Solicitation, and these Rules. Minor variations in the bids, proposals, replies, and responses may be waived by the Board. A variation is minor if waiver of the variation does not create a competitive advantage or disadvantage of a material nature. Mistakes in arithmetic extension of pricing may be corrected by the Board. Bids and proposals may not be modified or supplemented after opening; provided however, additional information may be requested and/or provided to evidence compliance, make non-material modifications, clarifications, or supplementations, and as otherwise permitted by Florida law.
- (g) The lowest Responsive Bid submitted in response to an Invitation to Bid by a Responsive and Responsible Bidder shall be accepted. In relation to a Request for Proposals, Invitation to Negotiate or Competitive Solicitation the Board shall select the Responsive Proposal, Reply, or Response submitted by a Responsive and Responsible Vendor which is most advantageous to the District. To assure full understanding of the responsiveness to the solicitation requirements contained in a Request for Proposals, Invitation to Negotiate, or Competitive Solicitation, discussions may be conducted with qualified vendors. Vendors shall be accorded fair treatment prior to the submittal date with respect to any opportunity for discussion, preparation, and revision of bids, proposals, replies, or responses.
- (h) The Board shall have the right to reject all bids, proposals, replies, or responses because they exceed the amount of funds budgeted for the

purchase, if there are not enough to be competitive, or if rejection is determined to be in the best interest of the District. No Vendor shall be entitled to recover any costs of bid, proposal, reply, or response preparation or submittal from the District.

- (i) The Board may require bidders and proposers to furnish bid bonds, performance bonds, and/or other bonds with a responsible surety to be approved by the Board.
- (j) Notice of intent to award, including rejection of some or all bids, proposals, replies, or responses shall be provided in writing to all vendors by United States Mail, hand delivery, facsimile, or overnight delivery service. The notice shall include the following statement: "Failure to file a protest within the time prescribed in Rule 3.11 of the Rules of the District shall constitute a waiver of proceedings under those Rules," or wording to that effect. Protests of the District's procurement of maintenance services under this Rule shall be in accordance with the procedures set forth in Rule 3.11.
- (k) If less than three (3) Responsive Bids, Proposals, Replies, or Responses are received, the District may purchase the maintenance services or may reject the bids, proposals, replies, or responses for a lack of competitiveness. If no Responsive Bid, Proposal, Reply, or Response is received, the District may proceed with the procurement of maintenance services, in the manner the Board determines is in the best interests of the District, which may include but is not limited to a direct purchase of the maintenance services without further competitive selection processes.
- (3) <u>Exemptions.</u> Maintenance services that are only available from a single source are exempt from this Rule. Maintenance services provided by governmental agencies are exempt from this Rule. A contract for maintenance services is exempt from this Rule if state or federal law prescribes with whom the District must contract or if the rate of payment is established during the appropriation process.
- (4) <u>Renewal.</u> Contracts for the purchase of maintenance services subject to this Rule may be renewed for a maximum period of five (5) years.
- (5) <u>Contracts; Public Records.</u> In accordance with Florida law, each contract entered into pursuant to this Rule shall include provisions required by law that require the contractor to comply with public records laws.
- (6) <u>Emergency Purchases.</u> The District may make an Emergency Purchase without complying with these rules. The fact that an Emergency Purchase has occurred or is necessary shall be noted in the minutes of the next Board meeting.

Specific Authority: §§ 190.011(5), 190.011(15), 190.033, Fla. Stat. Law Implemented: §§ 119.0701, 190.033, 287.017, Fla. Stat.

## Rule 3.10 Contractual Services.

- (1) Exemption from Competitive Purchase. Pursuant to Section 190.033(3) of the Florida Statutes, Contractual Services shall not be subject to competitive purchasing requirements. If an agreement is predominantly for Contractual Services, but also includes maintenance services or the purchase of goods and services, the contract shall not be subject to competitive purchasing requirements. Regardless of whether an advertisement or solicitation for Contractual Services is identified as an Invitation to Bid, Request for Proposals, Invitation to Negotiate, or Competitive Solicitation, no rights or remedies under these Rules, including but not limited to protest rights, are conferred on persons, firms, or vendors proposing to provide Contractual Services to the District.
- (2) <u>Contracts; Public Records.</u> In accordance with Florida law, each contract for Contractual Services shall include provisions required by law that require the contractor to comply with public records laws.

Specific Authority: §§ 190.011(5), 190.011(15), Fla. Stat. Law Implemented: §§ 119.0701, 190.011(3), 190.033, Fla. Stat.

# Rule 3.11 Protests with Respect to Proceedings under Rules 3.1, 3.2, 3.3, 3.4, 3.5, 3.6, 3.8, and 3.9.

The resolution of any protests with respect to proceedings under Rules 3.1, 3.2, 3.3, 3.4, 3.5, 3.6, 3.8, and 3.9 shall be in accordance with this Rule.

- (1) <u>Filing.</u>
  - (a) With respect to a protest regarding qualifications, specifications, documentation, or other requirements contained in a Request for Qualifications, Request for Proposals, Invitation to Bid, or Competitive Solicitation issued by the District, the notice of protest shall be filed in writing within seventy-two (72) calendar hours (excluding Saturdays, Sundays, and state holidays) after the first advertisement of the Request for Qualifications, Request for Proposals, Invitation to Bid, or Competitive Solicitation. A formal protest setting forth with particularity the facts and law upon which the protest is based shall be filed within seven (7) calendar days (including Saturdays, Sundays, and state holidays) after the initial notice of protest was filed. For purposes of this Rule, wherever applicable, filing will be perfected and deemed to have occurred upon receipt by the District. Failure to file a notice of protest shall constitute a waiver of all rights to protest the District's intended decision. Failure to file a formal written protest shall constitute an abandonment of the protest proceedings and shall automatically terminate the protest proceedings.
  - (b) Except for those situations covered by subsection (1)(a) of this Rule, any firm or person who is affected adversely by a District's ranking or intended award under Rules 3.1, 3.2, 3.3, 3.4, 3.5, 3.6, 3.8, or 3.9 and desires to contest the District's ranking or intended award, shall file with the District a written notice of protest within seventy-two (72) calendar hours (excluding Saturdays, Sundays, and state holidays) after receipt of the notice of the District's ranking or intended award. A formal protest setting forth with particularity the facts and law upon which the protest is based shall be filed within seven (7) calendar days (including Saturdays, Sundays, and state holidays) after the initial notice of protest was filed. For purposes of this Rule, wherever applicable, filing will be perfected and deemed to have occurred upon receipt by the District. Failure to file a notice of protest shall constitute a waiver of all rights to protest the District's ranking or intended award. Failure to file a formal written protest shall constitute an abandonment of the protest proceedings and shall automatically terminate the protest proceedings.
  - (c) If the requirement for the posting of a protest bond and the amount of the protest bond, which may be expressed by a percentage of the contract to

be awarded or a set amount, is disclosed in the District's competitive solicitation documents for a particular purchase under Rules 3.1, 3.2, 3.3, 3.4, 3.5, 3.6, 3.8, or 3.9, any person who files a notice of protest must post the protest bond. The amount of the protest bond shall be determined by District staff after consultation with the Board and within the limits, if any, imposed by Florida law. In the event the protest is successful, the protest bond shall be refunded to the protestor. In the event the District's costs, expenses, and attorney's fees associated with hearing and defending the protest. In the event the protest is successful, the protest is and protest.

- (d) The District does not accept documents filed by electronic mail or facsimile transmission. Filings are only accepted during normal business hours.
- (2) <u>Contract Execution.</u> Upon receipt of a notice of protest which has been timely filed, the District shall not execute the contract under protest until the subject of the protest is resolved. However, if the District sets forth in writing particular facts and circumstances showing that delay incident to protest proceedings will jeopardize the funding for the project, will materially increase the cost of the project, or will create an immediate and serious danger to the public health, safety, or welfare, the contract may be executed.
- (3) <u>Informal Proceeding.</u> If the Board determines a protest does not involve a disputed issue of material fact, the Board may, but is not obligated to, schedule an informal proceeding to consider the protest. Such informal proceeding shall be at a time and place determined by the Board. Notice of such proceeding shall be sent via facsimile, United States Mail, or hand delivery to the protestor and any substantially affected persons or parties not less than three (3) calendar days prior to such informal proceeding. Within thirty (30) calendar days following the informal proceeding, the Board shall issue a written decision setting forth the factual, legal, and policy grounds for its decision.
- (4) <u>Formal Proceeding.</u> If the Board determines a protest involves disputed issues of material fact or if the Board elects not to use the informal proceeding process provided for in section (3) of this Rule, the District shall schedule a formal hearing to resolve the protest. The Chairperson shall designate any member of the Board (including the Chairperson), District Manager, District Counsel, or other person as a hearing officer to conduct the hearing. The hearing officer may:
  - (a) Administer oaths and affirmations;
  - (b) Rule upon offers of proof and receive relevant evidence;

- (c) Regulate the course of the hearing, including any pre-hearing matters;
- (d) Enter orders; and
- (e) Make or receive offers of settlement, stipulation, and adjustment.

The hearing officer shall, within thirty (30) days after the hearing or receipt of the hearing transcript, whichever is later, file a recommended order which shall include a caption, time and place of hearing, appearances entered at the hearing, statement of the issues, findings of fact and conclusions of law, separately stated, and a recommendation for final District action. The District shall allow each party fifteen (15) days in which to submit written exceptions to the recommended order. The District shall issue a final order within sixty (60) days after the filing of the recommended order.

- (5) <u>Intervenors.</u> Other substantially affected persons may join the proceedings as intervenors on appropriate terms which shall not unduly delay the proceedings.
- (6) <u>Rejection of all Qualifications, Bids, Proposals, Replies and Responses after Receipt of Notice of Protest.</u> If the Board determines there was a violation of law, defect, or an irregularity in the competitive solicitation process, the Bids, Proposals, Replies, and Responses are too high, or if the Board determines it is otherwise in the District's best interest, the Board may reject all qualifications, bids, proposals, replies, and responses and start the competitive solicitation process anew. If the Board decides to reject all qualifications, bids, proposals, replies, and responses and start the competitive solicitation process anew, any pending protests shall automatically terminate.
- (7) <u>Settlement.</u> Nothing herein shall preclude the settlement of any protest under this Rule at any time.

Specific Authority: §§ 190.011(5), 190.011(15), Fla. Stat. Law Implemented: § 190.033, Fla. Stat.

# Rule 4.0 Effective Date.

These Rules shall be effective June 15, 2022 except that no election of officers required by these Rules shall be required until after the next regular election for the Board.

Specific Authority: §§ 190.011(5), 190.011(15), Fla. Stat. Law Implemented: §§ 190.011(5), 190.011(15), Fla. Stat.

# **CYPRESS BAY WEST** COMMUNITY DEVELOPMENT DISTRICT



A Daily FUDILATION DY.



#### CYPRESS BAY WEST CDD 2300 GLADES RD STE 410W

BOCA RATON, FL, 33431

#### STATE OF WISCONSIN COUNTY OF BROWN:

Before the undersigned authority personally appeared said legal clerk, who on oath says that he or she is a Legal Advertising Representative of the <u>FLORIDA TODAY</u>, a daily newspaper published in Brevard County, Florida that the attached copy of advertisement, being a Legal Ad in the matter of

#### Notice Publc Hearing

as published in <u>FLORIDA TODAY</u> in the issue(s) dated: or by publication on the newspaper's website, if authorized, on

#### 05/26/2022, 06/02/2022

Affiant further says that the said <u>FLORIDA TODAY</u> is a newspaper in said Brevard County, Florida and that the said newspaper has heretofore been continuously published in said Brevard County, Florida each day and has been entered as periodicals matter at the post office in **MELBOURNE** in said Brevard County, Florida, for a period of one year next preceding the first publication of the attached copy of advertisement; and affiant further says that he or she has never paid nor promised any person, firm or coporation any discount, rebate, commission or refund for the purpose of securing this advertisement for publication in the said newspaper.

Sworn to and Subscribed before me this 2th of June 2022, by legal clerk who is personally known to me

AD#5271640 05/26, 06/02/2022 CYPRESS BAY WEST COMMUNITY DE-VELOPMENT DISTRICT NOTICE OF PUBLIC HEARING TO CONSID-ER THE ADOPTION OF THE FISCAL YEAR 2021/2022 BUDGET; AND NOTICE OF REGULAR BOARD OF SUPERVISORS' MEETING.

The Board of Supervisors ("Board") of the Cypress Bay West Community Development District ("District") will hold a public hearing on June 15, 2022 at 11:00 a.m., at Kays Bar-B-Que & Steaks, 1552 West King Street, Coco, florida 32926 for the purpose of hearing comments and objections on the adoption of the budget of the District for the fiscal year beginning October 1, 2021 through September 30, 2022 ("Fiscal Year 2021/2022"). A regular board meeting of the District will also be held at that time where the Board may consider any other business that may properly come before it.

A copy of the agenda and proposed budget may be obtained at the offices of the District Manager, Wrathell, Hunt & Associates, LLC, Z300 Glades Road, Suite 410W, Boca Raton, Florida 33431, 561-571-001 ("District Manager's Office"), during normal business hours.

The public hearing and meeting are open to the public and will be conducted in accordance with the provisions of Horida law. The public hearing and meeting may be continued to a date, time, and place to be specified on the record at the meeting. There may be occasions when Board Supervisors or District Staff may participate by speaker telephone.

Any person requiring special accommodations at this meeting because of a disability or physical impairment should contact the District Manager's Office at least forty-eight (48) hours prior to the meeting, if you are hearing or speech impaired, please contact the Florida Relay Service by dialing 7-1-1, or 1-800-955-8771 (TYY) / 1-800-955-8770 (Voice), for aid in contacting the District Manager's Office.

Each person who decides to appeal any decision made by the Board with respect to any inatter considered at the public hearing or meeting is advised that person will need a record of proceedings and that accordingly, the person may need to ensure that a verbatim record of the proceedings is made, including the testimony and evidence upon which such appeal is to be based.

Notary State of Wisconsin County of Brown

1-7-X

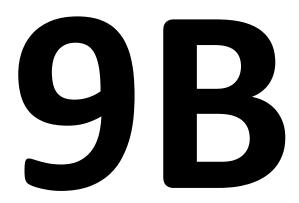
My commission expires Publication Cost: \$447.16 Ad No: 0005271640 Customer No: BRE-0000001387 This is not an invoice

# of Affidavits1

Affiant

KATHLEEN ALLEN Notary Public State of Wisconsin

# **CYPRESS BAY WEST** COMMUNITY DEVELOPMENT DISTRICT



## **RESOLUTION 2022-32**

# THE ANNUAL APPROPRIATION RESOLUTION OF THE CYPRESS BAY WEST COMMUNITY DEVELOPMENT DISTRICT ("DISTRICT") RELATING TO THE ANNUAL APPROPRIATIONS AND ADOPTING THE BUDGETS FOR THE FISCAL YEAR BEGINNING OCTOBER 1, 2021, AND ENDING SEPTEMBER 30, 2022; AUTHORIZING BUDGET AMENDMENTS; AND PROVIDING AN EFFECTIVE DATE.

WHEREAS, the District Manager has submitted to the Board of Supervisors ("Board") of the Cypress Bay West Community Development District ("District") proposed budgets ("Proposed Budget") for the fiscal year beginning October 1, 2021 and ending September 30, 2022 ("Fiscal Year 2021/2022") along with an explanatory and complete financial plan for each fund of the District, pursuant to the provisions of Section 190.008(2)(a), *Florida Statutes*; and

WHEREAS, the District filed a copy of the Proposed Budget with the local governing authorities having jurisdiction over the area included in the District pursuant to the provisions of Section 190.008(2)(b), *Florida Statutes*; and

**WHEREAS**, the Board set a public hearing thereon and caused notice of such public hearing to be given by publication pursuant to Section 190.008(2)(a), *Florida Statutes*; and

**WHEREAS**, the District Manager posted the Proposed Budget on the District's website at least two days before the public hearing; and

WHEREAS, Section 190.008(2)(a), *Florida Statutes*, requires that, prior to October 1<sup>st</sup> of each year, the Board, by passage of the Annual Appropriation Resolution, shall adopt a budget for the ensuing fiscal year and appropriate such sums of money as the Board deems necessary to defray all expenditures of the District during the ensuing fiscal year; and

WHEREAS, the District Manager has prepared a Proposed Budget, whereby the budget shall project the cash receipts and disbursements anticipated during a given time period, including reserves for contingencies for emergency or other unanticipated expenditures during the fiscal year.

# NOW, THEREFORE, BE IT RESOLVED BY THE BOARD OF SUPERVISORS OF THE CYPRESS BAY WEST COMMUNITY DEVELOPMENT DISTRICT:

### SECTION 1. BUDGET

a. The Board has reviewed the Proposed Budget, a copy of which is on file with the office of the District Manager and at the District's Local Records Office, and hereby approves certain amendments thereto, as shown in Section 2 below.

- b. The Proposed Budget, attached hereto as **Exhibit "A,"** as amended by the Board, is hereby adopted in accordance with the provisions of Section 190.008(2)(a), *Florida Statutes* (**"Adopted Budget"**), and incorporated herein by reference; provided, however, that the comparative figures contained in the Adopted Budget may be subsequently revised as deemed necessary by the District Manager to reflect actual revenues and expenditures.
- c. The Adopted Budget, as amended, shall be maintained in the office of the District Manager and at the District's Local Records Office and identified as "The Budget for the Cypress Bay West Community Development District for the Fiscal Year Ending September 30, 2022."
- d. The Adopted Budget shall be posted by the District Manager on the District's official website within thirty (30) days after adoption, and shall remain on the website for at least 2 years.

# SECTION 2. APPROPRIATIONS

There is hereby appropriated out of the revenues of the District, for Fiscal Year 2021/2022, the amounts identified below to be raised by the levy of assessments and/or otherwise, which sum is deemed by the Board to be necessary to defray all expenditures of the District during said budget year, to be divided and appropriated in the following fashion:

TOTAL GENERAL FUND See Exhibit A

# SECTION 3. BUDGET AMENDMENTS

Pursuant to Section 189.016, *Florida Statutes*, the District at any time within Fiscal Year 2021/2022 or within 60 days following the end of the Fiscal Year 2021/2022 may amend its Adopted Budget for that fiscal year as follows:

- a. The Board may authorize an increase or decrease in line item appropriations within a fund by motion recorded in the minutes if the total appropriations of the fund do not increase.
- b. The District Manager or Treasurer may authorize an increase or decrease in line item appropriations within a fund if the total appropriations of the fund do not increase and if the aggregate change in the original appropriation item does not exceed \$10,000 or 10% of the original appropriation.
- c. By resolution, the Board may increase any appropriation item and/or fund to reflect receipt of any additional unbudgeted monies and make the corresponding change to appropriations or the unappropriated balance.

d. Any other budget amendments shall be adopted by resolution and consistent with Florida law.

The District Manager or Treasurer must establish administrative procedures to ensure that any budget amendments are in compliance with this Section 3 and Section 189.016, *Florida Statutes*, among other applicable laws. Among other procedures, the District Manager or Treasurer must ensure that any amendments to budget under subparagraphs c. and d. above are posted on the District's website within 5 days after adoption and remain on the website for at least 2 years.

**SECTION 4. EFFECTIVE DATE.** This Resolution shall take effect immediately upon adoption.

# [REMAINDER OF PAGE INTENTIONALL LEFT BLANK]

# PASSED AND ADOPTED THIS 15TH DAY OF JUNE, 2022.

ATTEST:

# CYPRESS BAY WEST COMMUNITY DEVELOPMENT DISTRICT

Secretary/Assistant Secretary

Chair/Vice Chair, Board of Supervisors

**EXHIBIT A:** Adopted Budget

CYPRESS BAY WEST COMMUNITY DEVELOPMENT DISTRICT PROPOSED BUDGET FISCAL YEAR 2022

# CYPRESS BAY WEST COMMUNITY DEVELOPMENT DISTRICT TABLE OF CONTENTS

Description	Page Number(s)
General Fund Budget	1
Definitions of General Fund Expenditures	2

# CYPRESS BAY WEST COMMUNITY DEVELOPMENT DISTRICT GENERAL FUND BUDGET FISCAL YEAR 2022

	Proposed Budget FY 2022
REVENUES	•
Landowner contribution	\$ 58,932
Total revenues	58,932
EXPENDITURES	
Professional & administrative	
Management/accounting/recording	16,000
Legal	25,000
Engineering	2,000
Audit*	-
Arbitrage rebate calculation*	-
Dissemination agent*	167
Trustee*	-
Telephone	200
Postage	500
Printing & binding	500
Legal advertising	6,500
Annual special district fee	175
Insurance	5,500
Contingencies/bank charges	500
Website hosting & maintenance	1,680
Website ADA compliance	210
Total expenditures	58,932
Excess/(deficiency) of revenues	
over/(under) expenditures	-
Fund balance - beginning (unaudited)	-
Fund balance - ending	\$ -
* These items will be realized when bonds are issued	T
these items will be realized when bonds are issued	

\*\* WHA will charge a reduced management fee of \$2,000 per month until bonds are issued.

# CYPRESS BAY WEST COMMUNITY DEVELOPMENT DISTRICT DEFINITIONS OF GENERAL FUND EXPENDITURES

**EXPENDITURES** 

#### **Professional & administrative** \$ 16,000 Management/accounting/recording Wrathell, Hunt and Associates, LLC (WHA), specializes in managing community development districts by combining the knowledge, skills and experience of a team of professionals to ensure compliance with all of the District's governmental requirements. WHA develops financing programs, administers the issuance of tax exempt bond financings, operates and maintains the assets of the community. Legal 25,000 General counsel and legal representation, which includes issues relating to public finance, public bidding, rulemaking, open meetings, public records, real property dedications, conveyances and contracts. Engineering 2,000 The District's Engineer will provide construction and consulting services, to assist the District in crafting sustainable solutions to address the long term interests of the community while recognizing the needs of government, the environment and maintenance of the District's facilities. Audit Statutorily required for the District to undertake an independent examination of its books, records and accounting procedures. Arbitrage rebate calculation\* To ensure the District's compliance with all tax regulations, annual computations are necessary to calculate the arbitrage rebate liability. **Dissemination agent\*** 167 The District must annually disseminate financial information in order to comply with the requirements of Rule 15c2-12 under the Securities Exchange Act of 1934. Wrathell, Hunt & Associates serves as dissemination agent. Telephone 200 Telephone and fax machine. Postage 500 Mailing of agenda packages, overnight deliveries, correspondence, etc. Printing & binding 500 Letterhead, envelopes, copies, agenda packages Legal advertising 6,500 The District advertises for monthly meetings, special meetings, public hearings, public bids, etc. Annual special district fee 175 Annual fee paid to the Florida Department of Economic Opportunity. Insurance 5,500 The District will obtain public officials and general liability insurance. Contingencies/bank charges 500 Bank charges and other miscellaneous expenses incurred during the year and automated AP routing etc. Website hosting & maintenance 1,680 Website ADA compliance 210 **Total expenditures** 58,932

# **CYPRESS BAY WEST** COMMUNITY DEVELOPMENT DISTRICT



## **RESOLUTION 2022-33**

A RESOLUTION OF THE BOARD OF SUPERVISORS OF THE CYPRESS BAY WEST COMMUNITY DEVELOPMENT DISTRICT APPROVING THE PROPOSED BUDGET FOR FISCAL YEAR 2022/2023 AND SETTING A PUBLIC HEARING THEREON PURSUANT TO FLORIDA LAW; ADDRESSING TRANSMITTAL, POSTING AND PUBLICATION REQUIREMENTS; ADDRESSING SEVERABILITY; AND PROVIDING FOR AN EFFECTIVE DATE.

**WHEREAS**, the Cypress Bay West Community Development District ("District") was established by Ordinance No. 2022-14, adopted by the City Council of the City of Palm Bay, Brevard County, Florida, effective as of March 3, 2022; and

WHEREAS, the District Manager has prepared and submitted to the Board of Supervisors of the Cypress Bay West Community Development District ("Board"), prior to June 15, 2022, the proposed budget ("Proposed Budget") for the Fiscal Year beginning October 1, 2022, and ending September 30, 2023 ("Fiscal Year 2022/2023"); and

**WHEREAS**, the Board has considered the Proposed Budget and desires to set the required public hearing thereon.

# NOW, THEREFORE, BE IT RESOLVED BY THE BOARD OF SUPERVISORS OF THE CYPRESS BAY WEST COMMUNITY DEVELOPMENT DISTRICT:

**SECTION 1. PROPOSED BUDGET APPROVED.** The Proposed Budget prepared by the District Manager for Fiscal Year 2022/2023, attached hereto as **Exhibit A**, is hereby approved as the basis for conducting a public hearing to adopt said Proposed Budget.

**SECTION 2. SETTING A PUBLIC HEARING.** A public hearing on said approved Proposed Budget is hereby declared and set for the following date, hour, and location:

DATE:	
HOUR:	
LOCATION:	

**SECTION 3. TRANSMITTAL OF PROPOSED BUDGET TO LOCAL GENERAL PURPOSE GOVERNMENTS.** The District Manager is hereby directed to submit a copy of the Proposed Budget to Brevard County at least sixty (60) days prior to the hearing set above.

**SECTION 4. POSTING OF PROPOSED BUDGET.** In accordance with Section 189.016, *Florida Statutes*, the District's Secretary is further directed to post the approved Proposed Budget on the

District's website at least two (2) days before the budget hearing date as set forth in Section 2 and shall remain on the website for at least forty-five (45) days.

**SECTION 5. PUBLICATION OF NOTICE.** Notice of this public hearing shall be published in the manner prescribed in Florida law.

**SECTION 6. SEVERABILITY.** The invalidity or unenforceability of any one or more provisions of this Resolution shall not affect the validity or enforceability of the remaining portions of this Resolution, or any part thereof.

**SECTION 7. EFFECTIVE DATE.** This Resolution shall take effect immediately upon adoption.

**PASSED AND ADOPTED** this 15th day of June, 2022.

ATTEST:

# CYPRESS BAY WEST COMMUNITY DEVELOPMENT DISTRICT

Secretary/Assistant Secretary

Chair/Vice Chair, Board of Supervisors

Exhibit A: Fiscal Year 2022/2023 Proposed Budget

CYPRESS BAY WEST COMMUNITY DEVELOPMENT DISTRICT PROPOSED BUDGET FISCAL YEAR 2023

### CYPRESS BAY WEST COMMUNITY DEVELOPMENT DISTRICT TABLE OF CONTENTS

Description	Page Number(s)
General Fund Budget	1 - 2
Definitions of General Fund Expenditures	3 - 4

### CYPRESS BAY WEST COMMUNITY DEVELOPMENT DISTRICT GENERAL FUND BUDGET FISCAL YEAR 2023

		Proposed Budget FY 2023
REVENUES	•	
Landowner contribution	\$	280,340
Total revenues		280,340
EXPENDITURES		
Professional & administrative		
Management/accounting/recording		48,000
Legal		25,000
Engineering		2,000
Audit*		6,000
Arbitrage rebate calculation*		750
Dissemination agent*		1,000
Trustee*		5,500
Telephone		200
Postage		500
Printing & binding		500
Legal advertising		2,000
Annual special district fee		175
Insurance		5,500
Contingencies/bank charges		500
Website hosting & maintenance		705
Website ADA compliance		210
Total professional & administrative		98,540

#### CYPRESS BAY WEST COMMUNITY DEVELOPMENT DISTRICT GENERAL FUND BUDGET FISCAL YEAR 2023

	Proposed Budget FY 2023
Field operations and maintenance	
Field operations manager	6,000
Field operations accounting	1,750
Landscaping contract labor	72,000
Insurance: property	7,200
Porter services	3,000
Backflow prevention test	150
Irrigation maintenance/repair	5,000
Plants, shrubs & mulch	10,000
Annuals	18,000
Tree trimming	3,000
Signage	2,500
General maintenance	4,000
Fence/wall repair	1,000
Irrigation pump maintenance	6,000
Aquatic control - ponds	7,200
Pond fountain electric	7,200
Pond fountain maintenance	2,000
Electric:	
Irrigation	6,000
Street lights	18,000
Entrance signs	1,800
Total field operations	181,800
Total expenditures	280,340
Excess/(deficiency) of revenues	
over/(under) expenditures	-
Fund balance - beginning (unaudited)	
Fund balance - ending (projected)	
Working capital	-
	- •
Fund balance - ending	\$ -

\* These items will be realized when bonds are issued

\*\* WHA will charge a reduced management fee of \$2,000 per month until bonds are issued.

#### CYPRESS BAY WEST COMMUNITY DEVELOPMENT DISTRICT DEFINITIONS OF GENERAL FUND EXPENDITURES

#### EXPENDITURES

Professional & administrative	
Management/accounting/recording	\$ 48,000
Wrathell, Hunt and Associates, LLC (WHA), specializes in managing community development districts by combining the knowledge, skills and experience of a team of professionals to ensure compliance with all of the District's governmental requirements. WHA develops financing programs, administers the issuance of tax exempt bond financings, operates and maintains the assets of the community.	¥ +0,000
Legal	25,000
General counsel and legal representation, which includes issues relating to public finance, public bidding, rulemaking, open meetings, public records, real property dedications, conveyances and contracts.	2 000
Engineering The District's Engineer will provide construction and consulting services, to assist the District in crafting sustainable solutions to address the long term interests of the community while recognizing the needs of government, the environment and maintenance of the District's facilities.	2,000
Audit	6,000
Statutorily required for the District to undertake an independent examination of its books, records and accounting procedures.	-,
Arbitrage rebate calculation*	750
To ensure the District's compliance with all tax regulations, annual computations are necessary to calculate the arbitrage rebate liability.	
Dissemination agent* The District must annually disseminate financial information in order to comply with the requirements of Rule 15c2-12 under the Securities Exchange Act of 1934. Wrathell, Hunt & Associates serves as dissemination agent.	1,000
Trustee	5,500
Annual fee for the service provided by trustee, paying agent and registrar.	,
Telephone	200
Telephone and fax machine.	
Postage	500
Mailing of agenda packages, overnight deliveries, correspondence, etc.	
Printing & binding	500
Letterhead, envelopes, copies, agenda packages	2 000
Legal advertising The District advertises for monthly meetings, special meetings, public hearings, public bids, etc.	2,000
Annual special district fee	175
Annual fee paid to the Florida Department of Economic Opportunity.	
Insurance	5,500
The District will obtain public officials and general liability insurance.	-
Contingencies/bank charges Bank charges and other miscellaneous expenses incurred during the year and automated AP routing etc.	500
Website hosting & maintenance	705
Website ADA compliance	210

#### CYPRESS BAY WEST COMMUNITY DEVELOPMENT DISTRICT DEFINITIONS OF GENERAL FUND EXPENDITURES

EXPENDITURES (continued)	
Field operations and maintenance	
Field operations manager	6,000
Field operations accounting	1,750
Landscaping contract labor	72,000
Insurance: property	7,200
Porter services	3,000
Backflow prevention test	150
Irrigation maintenance/repair	5,000
Plants, shrubs & mulch	10,000
Annuals	18,000
Tree trimming	3,000
Signage	2,500
General maintenance	4,000
Fence/wall repair	1,000
Irrigation pump maintenance	6,000
Aquatic control - ponds	7,200
Pond fountain electric	7,200
Pond fountain maintenance	2,000
Electric:	
Irrigation	6,000
Street lights	18,000
Entrance signs	1,800
Total expenditures	\$280,340

# **CYPRESS BAY WEST** COMMUNITY DEVELOPMENT DISTRICT



A Daily Publication By:



CYPRESS BAY WEST CDD 2300 GLADES RD STE 410W

BOCA RATON, FL, 33431

STATE OF WISCONSIN COUNTY OF BROWN: Before the undersigned authority personally appeared said legal clerk, who on oath says that he or she is a Legal Advertising Representative of the <u>FLORIDA TODAY</u>, a daily newspaper published in Brevard County, Florida that the attached copy of advertisement, being a Legal Ad in the matter of

#### **Bids and Proposals**

as published in <u>FLORIDA TODAY</u> in the issue(s) dated: or by publication on the newspaper's website, if authorized, on

#### 05/26/2022

Affiant further says that the said <u>FLORIDA TODAY</u> is a newspaper in said Brevard County, Florida and that the said newspaper has heretofore been continuously published in said Brevard County, Florida each day and has been entered as periodicals matter at the post office in **MELBOURNE** in said Brevard County, Florida, for a period of one year next preceding the first publication of the attached copy of advertisement; and affiant further says that he or she has never paid nor promised any person, firm or coporation any discount, rebate, commission or refund for the purpose of securing this advertisement for publication in the said newspaper.

Sworn to and Subscribed before me this 26th of May 2022, by legal clerk who is personally known to me

Affiant State of Wisconsin County of Brown Notary

My commission expires Publication Cost: \$364.59 Ad No: 0005271729 Customer No: BRE-0000001387 This is not an invoice

# of Affidavits1

NANCY HEYRMAN Notary Public State of Wisconsin AU#52/1640 U5/26/2022 REQUEST FOR QUALIFICATIONS FOR EN-GINEERING SERVICES FOR THE CYPRESS BAY WEST COMMUNI-TY DEVELOPMENT DISTRICT

The Cypress Bay West Community Development District ("District"), located in Brevard County, Florida, announces that professional engineering services will be required on a continuing basis for the District's stormwater systems, and other public improvements authorized by Chapter 190, Florida Statutes. The engineering firm selected will act in the general capacity of District Engineer and will provide District engineering services, as required.

provide District engineering services, as required. Any firm or individual ("Applicant") desiring to provide professional services to the District must: 1) hold applicable federal, state and local licenses; 2) be authorized to do business in Florida in accordance with Florida law; and 3) furnish a statement ("Qualification Statement") of its qualifications and past experience on U.S. General Service Administration's Architect-Ingineer Qualifications, Standard Form No. 330," with pertinent supporting data. Among other things, Applicant's must submit information relating to: a) the ability and adequacy of the Applicant's professional personnel; b) whether the Applicant is a certified minority business enterprise; c) the Applicant's past experience and performance, infuluding but not limited to past experience as a District Engineer for any community development districts and past experience in Brevard County, Florida, e) the geographic location of the Applicant rent and projected workloads of the Applicant rousy awarded to the Applicant by the District. Further, each Applicant must dentify the specific individual affiliated with the Applicant who would be handing District meetings, construction services, and other engineering tasks. The District will review all Applicants

The District will review all Applicants and will comply with Florida Jaw, including the Consultant's Competitive Negotiations Act, Chapter 287, Florida Slatutes (\*CCNA"). All Applicants interested must submit electronic copies of Standard Form No. 330 and the Qualification Statement by 12:00 p.m., on June 10, 2022 by email to giljaraddewhhasoc iates.com (\* District Manager's Office \*).

The Board shall select and rank the Applicants using the requirements set forth in the CCNA and the evaluation criteria on file with the District Manager, and the highest ranked Applicant will be requested to enter into contract negotiations. If an agreement cannot be reached between the District and the highest ranked Applicant, negotiations will cease and begin with the next highest ranked Applicant, and if these negotiations are unsuccessful, will continue to the third highest ranked Applicant.

The District reserves the right to reject any and all Qualification Statements. Additionally, there is no express or implied obligation for the District to reimburse Applicants for any expenses associated with the preparation and submittal of the Qualification Statements in response to this request.

sponse to this request. Any protest regarding the terms of this Notice, or the evaluation criteria on file with the District Manager, must be filed in writing, within seventy-two (72) hours (excluding weekends) after the publication of this Notice. The formal protest setting forth with particularity the facts and law upon which the protest is based shall be filed within seven (7) calendar days after the initial notice of protest was filed. Failure to timely file a notice of protest or failure to timely file a notice of protest to aforesaid Notice or evaluation criteria provisions. Any person who files a notice of protest shall provide to the District, simultaneous with the filing of the notice, a protest bandl with a responsible surgety to be approved by the District and in the amount of Twenty Thousand Dollars (S20,000.00).

# **CYPRESS BAY WEST** COMMUNITY DEVELOPMENT DISTRICT



#### REQUEST FOR QUALIFICATIONS FOR ENGINEERING SERVICES FOR THE CYPRESS BAY WEST COMMUNITY DEVELOPMENT DISTRICT

#### RFQ for Engineering Services

The Cypress Bay West Community Development District ("**District**"), located in Brevard County, Florida, announces that professional engineering services will be required on a continuing basis for the District's stormwater systems, and other public improvements authorized by Chapter 190, *Florida Statutes*. The engineering firm selected will act in the general capacity of District Engineer and will provide District engineering services, as required.

Any firm or individual ("Applicant") desiring to provide professional services to the District must: 1) hold applicable federal, state and local licenses; 2) be authorized to do business in Florida in accordance with Florida law; and 3) furnish a statement ("Qualification Statement") of its gualifications and past experience on U.S. General Service Administration's "Architect-Engineer Qualifications, Standard Form No. 330," with pertinent supporting data. Among other things, Applicants must submit information relating to: a) the ability and adequacy of the Applicant's professional personnel; b) whether the Applicant is a certified minority business enterprise; c) the Applicant's willingness to meet time and budget requirements; d) the Applicant's past experience and performance, including but not limited to past experience as a District Engineer for any community development districts and past experience in Brevard County, Florida; e) the geographic location of the Applicant's headquarters and offices; f) the current and projected workloads of the Applicant; and g) the volume of work previously awarded to the Applicant by the District. Further, each Applicant must identify the specific individual affiliated with the Applicant who would be handling District meetings, construction services, and other engineering tasks.

The District will review all Applicants and will comply with Florida law, including the Consultant's Competitive Negotiations Act, Chapter 287, *Florida Statutes* ("**CCNA**"). All Applicants interested must submit electronic copies of Standard Form No. 330 and the Qualification Statement by 12:00 p.m., on June 10, 2022 by email to gillyardd@whhassociates.com ("**District Manager's Office**").

The Board shall select and rank the Applicants using the requirements set forth in the CCNA and the evaluation criteria on file with the District Manager, and the highest ranked Applicant will be requested to enter into contract negotiations. If an agreement cannot be reached between the District and the highest ranked Applicant, negotiations will cease and begin with the next highest ranked Applicant, and if these negotiations are unsuccessful, will continue to the third highest ranked Applicant.

The District reserves the right to reject any and all Qualification Statements. Additionally, there is no express or implied obligation for the District to reimburse Applicants for any expenses associated with the preparation and submittal of the Qualification Statements in response to this request.

Any protest regarding the terms of this Notice, or the evaluation criteria on file with the District Manager, must be filed in writing, within seventy-two (72) hours (excluding weekends) after the publication of this Notice. The formal protest setting forth with particularity the facts and law upon which the protest is based shall be filed within seven (7) calendar days after the initial notice of protest was filed. Failure to timely file a notice of protest or failure to timely file a formal written protest shall constitute a waiver of any right to object or protest with respect to aforesaid Notice or evaluation criteria provisions. Any person who files a notice of protest shall provide to the District, simultaneous with the filing of the notice, a protest bond with a responsible surety to be approved by the District and in the amount of Twenty Thousand Dollars (\$20,000.00).

#### CYPRESS BAY WEST COMMUNITY DEVELOPMENT DISTRICT

#### DISTRICT ENGINEER PROPOSALS

#### COMPETITIVE SELECTION CRITERIA

#### 1) Ability and Adequacy of Professional Personnel (Weight: 25 Points)

Consider the capabilities and experience of key personnel within the firm including certification, training, and education; affiliations and memberships with professional organizations; etc.

#### 2) Consultant's Past Performance (Weight: 25 Points)

Past performance for other Community Development Districts in other contracts; amount of experience on similar projects; character, integrity, reputation, of respondent; etc.

(Weight: 20 Points)

#### 3) Geographic Location

Consider the geographic location of the firm's headquarters, offices and personnel in relation to the project.

#### 4) Willingness to Meet Time and Budget Requirements (Weight: 15 Points)

Consider the consultant's ability and desire to meet time and budget requirements including rates, staffing levels and past performance on previous projects; etc.

#### 5) Certified Minority Business Enterprise (Weight: 5 Points)

Consider whether the firm is a Certified Minority Business Enterprise. Award either all eligible points or none.

6) Recent, Current and Projected Workloads (Weight: 5 Points)

Consider the recent, current and projected workloads of the firm.

#### 7) Volume of Work Previously Awarded to Consultant by District (Weight: 5 Points)

Consider the desire to diversify the firms that receive work from the District; etc.

# **CYPRESS BAY WEST** COMMUNITY DEVELOPMENT DISTRICT



**REQUEST FOR QUALIFICATIONS** 

## **ENGINEERING SERVICES**

Cypress Bay West Community Development District

JUNE 10, 2022



### Dewberry

#### SUBMITTED BY

Dewberry Engineers Inc. 800 North Magnolia Avenue, Suite 1000 Orlando, Florida 32803

#### SUBMITTED TO

Wrathell, Hunt and Associates, LL 2300 Glades Road #410W Boca Raton, Florida 33431



Dewberry Engineers Inc. 800 N. Magnolia Ave, Suite 1000 Orlando, FL 32803 407.843.5120 407.649.8664 fax www.dewberry.com

June 10, 2022

Cypress Bay West Community Development District C/O Wrathell, Hunt and Associates, LLC 2300 Glades Road #410W Boca Raton, Florida 33431

### RE: Request for Qualifications (RFQ) for Engineering Services for Cypress Bay West Community Development District

Dear Ms. Cerbone,

Our firm has put together a strong, focused, and experienced team to deliver each task under this contract efficiently and effectively. Dewberry has served as the District Engineer for over 25 Community Development Districts (CDDs) in Florida, which allows us to provide Cypress Bay West with the unique experience, familiarity, and understanding of the type of services that will be requested.

Dewberry's Florida operation is backed by the resources and stability of a national firm and specializes in site/civil, environmental, utility infrastructure, transportation engineering, surveying, and land development services. Dewberry has 15 office locations and over 300 employees in Florida, allowing us to bring expertise, qualifications, and resources to clients throughout the state. Dewberry's depth of professional resources and expertise touches every aspect of the District's ongoing needs. From 200 acres to close to 10,000 acres, we offer the District a solid team built on past experience to efficiently address the associated scope of work, as well as the added depth of services involving engineering, environmental, surveying, and construction management for a full service approach.

We have extensive knowledge and understanding of Cypress Bay West and are able to provide the specific assignments noted in your RFQ. We understand the needs of the District because we are currently the Interim District Engineers.

Dewberry currently has no conflicts with any homebuilder within Cypress Bay West. Although our past history with numerous CDDs speaks for itself, we are committed to proving ourselves as a valuable partner to provide engineering services to Cypress Bay West.

It would be our privilege to serve as the District Engineer. We appreciate this opportunity to provide information about our capabilities and welcome the possibility to personally expand upon them.

Sincerely,

**Rey Malave, PE** Associate Vice President 321.354.9656 | rmalave@dewberry.com

### **SECTION 1:** Standard Form 330



#### **ARCHITECT – ENGINEER QUALIFICATIONS** PART I – CONTRACT-SPECIFIC QUALIFICATIONS

#### **A. CONTRACT INFORMATION**

1. TITLE AND LOCATION (City and State)

#### Request for Qualifications for Engineering Services for Cypress Bay West CDD (Brevard, FL)

2. PUBLIC NOTICE DATE
June 1, 2022

3. SOLICITATION OR PROJECT NUMBER N/A

#### **B. ARCHITECT-ENGINEER POINT OF CONTACT**

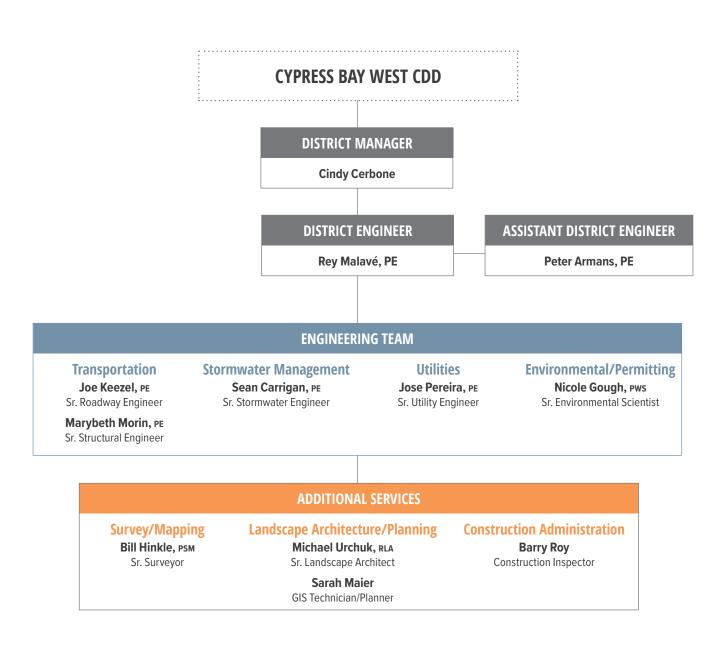
4. NAME AND TITLE			
Rey Malavé, PE, Associate Vice P	resident		
5. NAME OF FIRM			
Dewberry Engineers Inc.			
6. TELEPHONE NUMBER	7. FAX NUMBER	8. EMAIL ADDRESS	
321.354.9656	407.649.8664	rmalave@dewberry.com	
C. PROPOSED TEAM			

#### (Complete this section for the prime contractor and all key subcontractors.)

	PRIME	Check	ACTOR	9. FIRM NAME	10. ADDRESS	11. ROLE IN THIS CONTRACT
a.	X	PAF	SUI TR/	Dewberry Engineers Inc.	800 North Magnolia Avenue, Suite 1000 Orlando, FL 32803	District Engineer; Assistant District Engineer; Transportation; Stormwater Management; Water/ Wastewater; Environmental Permitting; Surveying and Mapping; Landscape Architecture/ Planning; Construction Administration

#### D. ORGANIZATIONAL CHART OF PROPOSED TEAM

X (Attached)



"OUR TEAM'S EXPERIENCE AND COMMITMENT WILL PROVIDE CYPRESS BAY WEST CDD WITH THE CONSISTENT, QUALITY SERVICES REQUIRED TO SUCCESSFULLY SERVE THIS CONTRACT."

> - REY MALAVE, PE DISTRICT ENGINEER

E. RESUMES OF KEY PERSONNEL PROPOSED FOR THIS CONTRACT (Complete one Section E for each key person.)			
12. NAME	13. ROLE IN THIS CONTRACT	14. YE	EARS EXPERIENCE
Rey Malavé, PE	District Engineer	a. TOTAL b. WITH CURRENT FIRM 43 43	
15. FIRM NAME AND LOCATION (City and State) Dewberry Engineers Inc. (Orlando, FL)			1
16. EDUCATION (Degree and Specialization)       17. CURRENT PROFESSIONAL REGISTRATION (State and Discipline)         MBA/Business Administration; BS/Civil Engineering       FL Professional Engineer #31588			

Rey Malavé has 43 years of experience in civil engineering design and a diversified background in the design and permitting of municipal infrastructure systems. His areas of expertise include stormwater management systems, sanitary sewage collection systems, water distribution systems, and site development. He has managed and participated in the planning and design of numerous large, complex projects for both public and private clients. He has extensive knowledge of permitting requirements and has developed a rapport with permitting agencies, including the Florida Department of Environmental Protection (FDEP), Florida Department of Transportation (FDOT), Southwest Florida Water Management District (SWFWMD), and other local agencies.

	19. RELEVANT PROJECTS				
	(1) TITLE AND LOCATION (City and State)	(2) YEAR CO	OMPLETED		
	Dowden West CDD (Orlando, FL)	PROFESSIONAL SERVICES	CONSTRUCTION (If applicable)		
		Ongoing	N/A		
	(3) BRIEF DESCRIPTION (Brief scope, size, cost, etc.) AND SPECIFIC ROLE	X Check if project performed with c	urrent firm		
a.	<b>District Engineer.</b> Dowden West is a 736-acre master planned, residentia units and divided into 10 villages. As District Engineer, our services incluc reuse water distribution systems, stormwater management, environmenta improvements, and survey.	le water distribution, sanita	ary sewer collection,		
	(1) TITLE AND LOCATION (City and State)	(2) YEAR CO	OMPLETED		
	Westside Haines City CDD (Winter Haven, FL)	PROFESSIONAL SERVICES	CONSTRUCTION (If applicable)		
		Ongoing	Ongoing		
	(3) BRIEF DESCRIPTION (Brief scope, size, cost, etc.) AND SPECIFIC ROLE	X Check if project performed with c	urrent firm		
	of 2,752 residential lots of various sizes for single-family lots and townhome lots with recreation/amenity areas, parks, an associated infrastructure for the various villages. Dewberry is the CDD Engineer for this project. Our services include civi engineering, permitting, roadway design, stormwater monitoring, permiting, recreational facilities, and infrastructure revier reports.				
	(1) TITLE AND LOCATION (City and State)	(2) YEAR CO			
	Deer Run CDD (Bunnell, FL)	PROFESSIONAL SERVICES	CONSTRUCTION (If applicable)		
	(3) BRIEF DESCRIPTION (Brief scope, size, cost, etc.) AND SPECIFIC ROLE	Ongoing X Check if project performed with c	Ongoing		
C.	<b>District Engineer.</b> Dewberry serves as the current District Engineer for th with 749 units. Our services have included attending monthly District Boa construction pay applications, and providing general consulting services assignments include planning, preparing reports and plans, surveying de systems and facilities, water and sewer systems and facilities, roads, land	ard meetings, processing p and input to the Board of I signs, and specifications fo	ay requisitions and Directors. Specific or water management		
	(1) TITLE AND LOCATION (City and State)	(2) YEAR CO			
	Lakewood Ranch CDDs 1, 2, 4, 5, and 6 (Sarasota and Manatee County,		CONSTRUCTION (If applicable)		
	FL)	Ongoing	Ongoing		
	(3) BRIEF DESCRIPTION (Brief scope, size, cost, etc.) AND SPECIFIC ROLE				
d.	<b>District Engineer.</b> Lakewood Ranch is an unincorporated 17,500-acre cor Established in 1995, there is an 8,500-acre master planned community w variety of housing types and five CDDs. It contains A-rated schools, shop three different golf courses, as well as an athletic center with fitness, aqu has over 150 miles of sidewalks and trail, community parks, lakes, and na	ithin the ranch, consisting ping, business parks, hosp atics, and lighted tennis co	of seven villages with a ital and medical center, purts. Lakewood Ranch		

As District Engineer, our services include engineering, planning, surveying, permitting, landscape architecture, owner

coordination with City/County, and approval of all development and construction activities.

	RSONNEL PROPOSED FOR THIS CON ne Section E for each key person.)	ITRACT	
12. NAME	13. ROLE IN THIS CONTRACT	14. \	'EARS EXPERIENCE
Peter Armans, PE	Assistant District Engineer	a. TOTAL	b. WITH CURRENT FIRM
Peter Annidits, PE	Assistant District Engineer	12	2
15. FIRM NAME AND LOCATION (City and State) Dewberry Engineers Inc. (Orlando, FL)	, 	I	
16. EDUCATION (Degree and Specialization)	17. CURRENT PROFESSIONAL REGISTRATION (Sta	ate and Discipline)	
BS/Civil Engineering	FL Professional Engineer #87064; OSHA Construction Safety 10 Hour; Erosion & Sediment Control Certified		

Peter Armans has 12 years of experience in the planning, design, rehabilitation, condition assessment, and construction management of water distribution systems, sewer conveyance systems, and stormwater management systems. He provides oversight and review for various inspection technologies and methodologies and has in-depth experience with scoping, budgeting, advertising, and negotiating construction activities and contracts.

	19. RELEVANT PROJECTS		
	(1) TITLE AND LOCATION (City and State)	(2) YEAR C	OMPLETED
	VillaSol CDD (Osceola County, FL)	PROFESSIONAL SERVICES Ongoing	CONSTRUCTION (If applicable)
a.	(3) BRIEF DESCRIPTION (Brief scope, size, cost, etc.) AND SPECIFIC ROLE	X Check if project performed with c	urrent firm
	<b>Construction Inspector.</b> As District Engineer, Dewberry's services includ and sewer system design, roadway design, landscaping, recreational fac	0	,
	(1) TITLE AND LOCATION (City and State) <b>Country Greens CDD (Sorrento Springs Planned Development)</b> (Sorrento, FL)	(2) YEAR CO PROFESSIONAL SERVICES Ongoing	OMPLETED CONSTRUCTION (If applicable) N/A
	(3) BRIEF DESCRIPTION (Brief scope, size, cost, etc.) AND SPECIFIC ROLE	X Check if project performed with c	urrent firm
b.	County, Florida. Developed by Hewitt Properties, Inc., the project contain and clubhouse facilities. The Country Greens CDD encompasses the en- maintain infrastructure to support the Sorrento Hills community. Our firm included the development of all "green areas" tied to the golf course and that provided the entire Village a pool area and rustic style centered cor included engineering, planning, surveying, permitting, landscape archite and Lake County, and approval of all development and construction activ	tire 680 acres, and will con provided master planning d clubhouse. We developed nmunity building. As the CE cture, owner coordination v	struct, operate, and for the community, which d a Community Park area DD Engineer, our services
	(1) TITLE AND LOCATION (City and State)	(2) YEAR C	
	Viera East CDD (Brevard County, FL)	PROFESSIONAL SERVICES Ongoing	CONSTRUCTION (If applicable)
	(3) BRIEF DESCRIPTION (Brief scope, size, cost, etc.) AND SPECIFIC ROLE	X Check if project performed with c	
C.	<b>Construction Inspector.</b> Viera has 2,000 single-family units, 900 multi-fa commercial and retail space. With over 600 acres of existing on-site wet stormwater drainage and wetland modifications of the master stormwate provide storage through the St. Johns River Water Management District our services include civil engineering, environmental/permitting, plannin	lands and lakes, Dewberry er system that consisted of (SJRWMD) and Brevard Co	permitted the lakes and wetlands to unty. As District Engineer,
	(1) TITLE AND LOCATION (City and State)	(2) YEAR C	OMPLETED
	Deer Run CDD (Bunnell, FL)	PROFESSIONAL SERVICES	CONSTRUCTION (If applicable)
		Ongoing	Ongoing
	(3) BRIEF DESCRIPTION (Brief scope, size, cost, etc.) AND SPECIFIC ROLE	X Check if project performed with c	urrent firm
d.	<b>Construction Inspector.</b> Dewberry serves as the current District Engineer Community with 749 units. Our services include attending monthly Distri and construction pay applications, and providing general consulting serv assignments include planning, preparing reports and plans, surveying de systems and facilities, water and sewer system and facilities, roads, land	ct Board meetings, process vices and input to the Board esigns and specifications fo	sing pay requisitions d of Directors. Specific r water management
	(1) TITLE AND LOCATION (City and State)	(2) YEAR C	OMPLETED
	Highland Meadows CDD (Polk County, FL)	PROFESSIONAL SERVICES	CONSTRUCTION (If applicable)
		Ongoing	Ongoing
e.	(3) BRIEF DESCRIPTION (Brief scope, size, cost, etc.) AND SPECIFIC ROLE	X Check if project performed with c	urrent firm
	<b>Construction Inspector.</b> Highland Meadows is a 263.5 acre master plan Davenport in Polk County. The Development is approved as a planned of	-	-

E. RESUMES OF KEY PERSONNEL PROPOSED FOR THIS CONTRACT (Complete one Section E for each key person.)				
12. NAME	13. ROLE IN THIS CONTRACT	14. Y	EARS EXPERIENCE	
Joe Keezel, PE	Senior Roadway Engineer	a. TOTAL	b. WITH CURRENT FIRM	
15. FIRM NAME AND LOCATION (City and State) Dewberry Engineers Inc. (Orlando, FL)	, ,	1	1	
B. EDUCATION (Degree and Specialization)       17. CURRENT PROFESSIONAL REGISTRATION (State and Discipline)         BS/Environmental Engineering       FL Professional Engineer #57501				

Joe Keezel has more than 25 years of experience designing major transportation systems and thoroughfares, working primarily on FDOT projects. He has managed several major highway projects, including a capacity project that widened a rural four-lane state highway to an urban six-lane section; replaced twin bridges; and updated drainage, signing, pavement markings, and signals. He was Project Manager for two districtwide contracts and prepared construction documents for more than 10 resurfacing, restoration, and rehabilitation projects ranging from two-lane rural to multi-lane urban. Joe also prepared several designs with limited survey using as-built plans, right-of-way (ROW) maps and SLD's, and prepared several projects with SMART plans and letter sets, all of which have been constructed with no claims.

	19. RELEVANT PROJECTS			
	(1) TITLE AND LOCATION (City and State)	(2) YEAR C	OMPLETED	
	Lakewood Ranch CDDs 1, 2, 4, 5, and 6 (Manatee, County, FL)	PROFESSIONAL SERVICES	CONSTRUCTION (If applicable)	
		Ongoing	Ongoing	
a.	(3) BRIEF DESCRIPTION (Brief scope, size, cost, etc.) AND SPECIFIC ROLE	X Check if project performed with c	current firm	
	Senior Roadway Engineer. As District Engineer, our services include wat reuse water distribution systems, stormwater management, environment improvements, and survey.			
	(1) TITLE AND LOCATION (City and State)	(2) YEAR C		
	West Villages Improvement District (Sarasota County, FL)	PROFESSIONAL SERVICES	CONSTRUCTION (If applicable)	
		Ongoing	N/A	
	(3) BRIEF DESCRIPTION (Brief scope, size, cost, etc.) AND SPECIFIC ROLE	X Check if project performed with c		
b. Senior Roadway Engineer. The West Villages Improvement District ("District") is located in the City of North Port and unincorporated Sarasota County, Florida. The District encompasses approximately 8,200 +/- acres of land within the of North Port and 3,300 +/- acres in unincorporated Sarasota County. The services included earthwork, water and se facilities and infrastructure (including water treatment plants and wastewater treatment plants), stormwater manager drainage facilities, infrastructure, roadways, signalization improvements, and parking facilities.				
	(1) TITLE AND LOCATION (City and State)	(2) YEAR C		
	FDOT District Five, Continuing Engineering Services, Roadway	PROFESSIONAL SERVICES	CONSTRUCTION (If applicable)	
	Design (Multiple Counties, FL)           (3) BRIEF DESCRIPTION (Brief scope, size, cost, etc.) AND SPECIFIC ROLE	2020 X Check if project performed with c	Ongoing	
C.	<b>Project Manager.</b> Through our continuing services contract with District Five, Dewberry's task work orders included intersection improvements, resurfacing, lighting, signalization, and all tasks associated with highway design projects. Our traffic design services included signing design, pavement marking design, signal warrant analysis, signalization design, lighting justification, lighting design, and traffic studies.			
	(1) TITLE AND LOCATION (City and State)	(2) YEAR C	OMPLETED	
	Central Florida Expressway Authority (CFX), General Engineering Consultant (Multiple Counties, FL)	PROFESSIONAL SERVICES Ongoing	CONSTRUCTION (If applicable) N/A	
	(3) BRIEF DESCRIPTION (Brief scope, size, cost, etc.) AND SPECIFIC ROLE	X Check if project performed with c	current firm	
d. Senior Roadway Engineer. Dewberry currently serves as a general engineering consultant to the CFX. In or the delivery of CFX's \$3.2 billion, five-year work plan, the scope of services that Dewberry is performing as engineering consultant are categorized into seven tasks: bond financing support, engineering/design support, support, maintenance program support, general planning, work plan support, and multimodal/transit support				
	(1) TITLE AND LOCATION (City and State)	(2) YEAR C	OMPLETED	
	<b>FDOT District One, I-4 Beyond the Ultimate, Segment 5</b> (Polk County, FL)	PROFESSIONAL SERVICES Ongoing	CONSTRUCTION (If applicable) Ongoing	
	(3) BRIEF DESCRIPTION (Brief scope, size, cost, etc.) AND SPECIFIC ROLE	X Check if project performed with c	current firm	
e.	<b>Lead Roadway Engineer.</b> This segment is a 4.5-mile section from west o (CR) 532 (Polk/Osceola County Line) in Polk County, including the US 27 is a full service partial cloverleaf interchange with loop ramps in the north bridges, substantial modifications to the ramp terminal intersections, and	Interchange. The proposed nwest and southeast quadr	d I-4/US 27 interchange rants. Eleven new	

E. RESUMES OF KEY PERSONNEL PROPOSED FOR THIS CONTRACT (Complete one Section E for each key person.)				
12. NAME	13. ROLE IN THIS CONTRACT	14. Y	EARS EXPERIENCE	
Marybeth Morin, PE	Senior Structural Engineer	a. TOTAL	b. WITH CURRENT FIRM	
15. FIRM NAME AND LOCATION (City and State) Dewberry Engineers Inc. (Orlando, FL)	, 		-	
16. EDUCATION (Degree and Specialization)       17. CURRENT PROFESSIONAL REGISTRATION (State and Discipline)         BS/Civil Engineering       FL Professional Engineer #57547				

Marybeth Morin has 25 years of experience in structural design of transportation structures. She is responsible for the design and plans production of projects from the preliminary stages to final design. These projects include minor grade separations, water crossings, and interchanges. She has experience in AASHTO and Florida I-Beam girders, precast-prestressed slab units and steel I-girders. She also has experience in alternatives development, design-build work, and miscellaneous structures. Miscellaneous structures include sign structure, mast arm, noise, buffer and retaining wall, box culvert, and strain pole foundation design. Marybeth is responsible for project design, coordination, and plans production.

	19. RELEVANT PROJECTS			
	(1) TITLE AND LOCATION (City and State)	(2) YEAR C	OMPLETED	
	Live Oak Lake CDD (Twin Lakes Development) (Osceola County, FL)	PROFESSIONAL SERVICES 2019	CONSTRUCTION (If applicable)	
	(3) BRIEF DESCRIPTION (Brief scope, size, cost, etc.) AND SPECIFIC ROLE	X Check if project performed with	current firm	
a. <b>Senior Structural Engineer.</b> Live Oak Lake CDD is a multi-phased, active adult community consisting of respression of the open space tracts with community facilities, and a community amenity center. Marybeth was response design and overseeing the construction of the vehicular bridge that crosses existing Bullis Road, connecting pool and amenity area with the remainder of the development. The bridge is a single span FIB-36 with spression reduces vibration and cost, MSE walls with concrete drainage ditch, and splash pads for run off. The bridge railing with stone veneer, architectural finishes, and custom planters for a high level aesthetic result.				
	(1) TITLE AND LOCATION (City and State)	(2) YEAR C	OMPLETED	
	Lakewood Ranch CDDs 1, 2, 4, 5, and 6 (Manatee County, FL)	PROFESSIONAL SERVICES	CONSTRUCTION (If applicable)	
		Ongoing	Ongoing	
b.	(3) BRIEF DESCRIPTION (Brief scope, size, cost, etc.) AND SPECIFIC ROLE	X Check if project performed with	current firm	
	(1) TITLE AND LOCATION ( <i>City and State</i> ) <b>CFX, Wekiva Parkway (</b> Orange County, FL)	PROFESSIONAL SERVICES	COMPLETED CONSTRUCTION (If applicable) 2017	
		2015	2017	
	(3) BRIEF DESCRIPTION (Brief scope, size, cost, etc.) AND SPECIFIC ROLE	X Check if project performed with	current firm	
C.	C. Senior Structural Engineer. The Wekiva Parkway (SR 429) an alignment, high-speed, limited access facility in northwest Orange County. Segment 203 extends from just north of Ponkan Road to north of Kelly Park Road, a dista approximately 2.2 miles. The project included bridge structures over the Lake Victor floodplain, a future access road Kelly Park Road. A partial cloverleaf interchange was provided at Kelly Park Road. The project included modifications several local arterials and off-site stormwater management facilities.			
	(1) TITLE AND LOCATION (City and State)	(2) YEAR C	OMPLETED	
	FDOT, Florida's Turnpike Enterprise (FTE), Suncoast Parkway 2, Section 2 (Citrus County, FL)	PROFESSIONAL SERVICES 2016	CONSTRUCTION (If applicable) 2017	
	(3) BRIEF DESCRIPTION (Brief scope, size, cost, etc.) AND SPECIFIC ROLE	X Check if project performed with	current firm	
d.	<b>Senior Structural Engineer.</b> This section of the Suncoast Parkway 2 Proj located from south of Grover Cleveland Boulevard to north of CR 486, a project included a major intersection and several county road crossings pits, and subdivisions. Marybeth was responsible for bridge design and	distance of approximately traversing through heavy v	8.5 miles. This alignment	

E. RESUMES OF KEY PERSONNEL PROPOSED FOR THIS CONTRACT (Complete one Section E for each key person.)				
12. NAME	13. ROLE IN THIS CONTRACT	14. Y	EARS EXPERIENCE	
Sean Carrigan, PE	Senior Stormwater Engineer	a. TOTAL	b. WITH CURRENT FIRM	
	5	16	4	
15. FIRM NAME AND LOCATION (City and State)				
Dewberry Engineers Inc. (Orlando, FL)				
16. EDUCATION (Degree and Specialization)	6. EDUCATION (Degree and Specialization) 17. CURRENT PROFESSIONAL REGISTRATION (State and Discipline)			
BS/Civil Engineering FL Professional Engineer #73041				

Sean Carrigan has 15 years of experience in roadway drainage design, including erosion control, environmental permitting, and Project Development and Environment (PD&E) studies on various roadway projects for FDOT, as well as municipal government clients throughout Florida. Sean's key expertise is in the design of open and closed drainage collection systems, culverts, and stormwater management facilities, performing hydrological/hydraulic analysis for the design and construction of transportation projects, assisting in the coordination and compiling of environmental permitting applications for the approval by permitting agencies. He is skilled in the utilization of MicroStation, ASAD, ICPR, PONDS Modeling, Hy-8, HEC-RAS, GeoHEC-RAS, Culvert Service Life Estimator, Win-TR55, GeoPak Drainage, Corridor Modeling, BMPTRAINS, Bluebeam and Microsoft Office.

	19. RELEVANT PROJECTS				
	(1) TITLE AND LOCATION (City and State) (2) YEAR COMPLETED				
	West Villages Improvement District (Sarasota County, FL)	PROFESSIONAL SERVICES Ongoing	CONSTRUCTION (If applicable)		
	(3) BRIEF DESCRIPTION (Brief scope, size, cost, etc.) AND SPECIFIC ROLE	X Check if project performed with c	urrent firm		
a.	Senior Drainage Engineer. The West Villages Improvement District ("Dist unincorporated Sarasota County, Florida. The District encompasses appr of North Port and 3,300 +/- acres in unincorporated Sarasota County. The facilities and infrastructure (including water treatment plants and wastew drainage facilities, infrastructure, roadways, signalization improvements,	oximately 8,200 +/- acres of e services included earthw ater treatment plants), stor	of land within the City ork, water and sewer		
	(1) TITLE AND LOCATION (City and State)	(2) YEAR CO	OMPLETED		
	<b>FDOT District Five, SR 5 at Matanzas Woods Parkway</b> (Flagler County, FL)	PROFESSIONAL SERVICES 2019	CONSTRUCTION (If applicable) Ongoing		
b.	(3) BRIEF DESCRIPTION (Brief scope, size, cost, etc.) AND SPECIFIC ROLE	X Check if project performed with c	urrent firm		
	<b>Senior Drainage Engineer.</b> Through our continuing services contract with multi-lane roundabout at the intersection of SR 5 (US 1) and Matanzas Worpedestrian features at the intersection.		-		
	(1) TITLE AND LOCATION (City and State)	(2) YEAR CO	OMPLETED		
	FDOT District Five, SR A1A at SR 520 Intersection Improvements (Brevard County, FL)	PROFESSIONAL SERVICES 2019	CONSTRUCTION (If applicable) Ongoing		
	(3) BRIEF DESCRIPTION (Brief scope, size, cost, etc.) AND SPECIFIC ROLE	X Check if project performed with c	urrent firm		
C.	<b>Senior Drainage Engineer.</b> Through our continuing services contract with District Five, this project improved the intersection for pedestrians and northbound left turning motorists by removing the free flow right turn lanes, realigning the east approach, and extending the northbound dual left turn lanes at the intersection of SR A1A and SR 520 in accordance with PPM Vol I Chapter 25. Also included in the project was the extension of the existing northbound left turn lane at the intersection of SR A1A and Canaveral Plaza Boulevard (Marion Lane).				
	(1) TITLE AND LOCATION (City and State)	(2) YEAR CO	OMPLETED		
	FDOT District One, 10th Avenue Complete Streets Feasibility and	PROFESSIONAL SERVICES	CONSTRUCTION (If applicable)		
	PD&E Study (Manatee County, FL)	Ongoing	N/A		
	(3) BRIEF DESCRIPTION (Brief scope, size, cost, etc.) AND SPECIFIC ROLE	X Check if project performed with c	urrent firm		
d.	d. <b>Senior Drainage Engineer.</b> This study develops and evaluates complete street improvements along 10th Avenue from Riverside Drive to 17th Street West in the City of Palmetto to enhance multimodal mobility along the corridor. The approximately 1.1-mile study proposes complete street applications such as wider sidewalks, bicycle lanes, multimodal paths, enhanced transit amenities, reconfigured on-street parking, traffic calming measures, streetscaping aesthetics, stormwater control features.				
	(1) TITLE AND LOCATION (City and State)	(2) YEAR CO	OMPLETED		
	<b>FDOT District Five, SR 436 Milling and Resurfacing</b> (Seminole County, FL)	PROFESSIONAL SERVICES 2019	CONSTRUCTION (If applicable) Ongoing		
e.	(3) BRIEF DESCRIPTION (Brief scope, size, cost, etc.) AND SPECIFIC ROLE	X Check if project performed with c	urrent firm		
	<b>Senior Drainage Engineer.</b> This project involves adding proposed dual le Ronald Reagan Boulevard. The purpose of the project is to improve traffi				

E. RESUMES OF KEY PERSONNEL PROPOSED FOR THIS CONTRACT (Complete one Section E for each key person.)				
12. NAME	13. ROLE IN THIS CONTRACT	14. YE	EARS EXPERIENCE	
Laca Davaira DE	Senior Utility Engineer	a. TOTAL	b. WITH CURRENT FIRM	
Jose Pereira, PE	Senior Otility Engineer	33	29	
15. FIRM NAME AND LOCATION (City and State)			1	
Dewberry Engineers Inc. (Panama City, FL)				
16. EDUCATION (Degree and Specialization) 17. CURRENT PROFESSIONAL REGISTRATION (State and Discipline)				
MS/Environmental Engineering; BS/Civil Engineering FL Professional Engineer #82808				

Jose Pereira has 33 years of professional experience in the field of environmental engineering, including the design of water treatment and wastewater collection, pumping, and treatment facilities; pilot-scale and laboratory-scale treatabilities studies; and water and wastewater wet chemistry analysis. He has been actively engaged in the planning, design, construction engineering, and start-up services for numerous municipal wastewater treatment collection, pumping, and treatment systems. Many of these facilities have included innovative treatment processes such as nitrification, de-nitrification, bio-selectors, and other biological nutrient removal. To accommodate new development, Jose has planned and designed entire wastewater collection systems that have included interceptor sewers up to 72 inches in diameter, wastewater pumping facilities, and in-system flow equalization storage basins as large as 16 million gallons.

	19. RELEVANT PROJECTS			
	(1) TITLE AND LOCATION (City and State)	(2) YEAR C	OMPLETED	
	Lakewood Ranch CDDs 1, 2, 4, 5, and 6 (Manatee County, FL)	PROFESSIONAL SERVICES Ongoing	CONSTRUCTION (If applicable) Ongoing	
a.	(3) BRIEF DESCRIPTION (Brief scope, size, cost, etc.) AND SPECIFIC ROLE	X Check if project performed with	current firm	
u.	<b>Project Engineer.</b> As District Engineer, our services include water distribution systems, stormwater management, environmental/permitting and survey.	-		
	(1) TITLE AND LOCATION (City and State)	(2) YEAR C	OMPLETED	
	West Villages Improvement District (Sarasota County, FL)	PROFESSIONAL SERVICES Ongoing	CONSTRUCTION (If applicable)	
	(3) BRIEF DESCRIPTION (Brief scope, size, cost, etc.) AND SPECIFIC ROLE	X Check if project performed with	current firm	
b.	<b>Project Engineer.</b> The West Villages Improvement District ("District") is located in the City of North Port and unincorporated Sarasota County, Florida. The District encompasses approximately 8,200 +/- acres of land within the City of North Port and 3,300 +/- acres in unincorporated Sarasota County. The services included earthwork, water and sewer facilities and infrastructure (including water treatment plants and wastewater treatment plants), stormwater management, drainage facilities, infrastructure, roadways, signalization improvements, and parking facilities.			
	(1) TITLE AND LOCATION (City and State)	(2) YEAR COMPLETED		
	Highway 390 Water/Wastewater Relocation (Panama City Beach, FL)	PROFESSIONAL SERVICES 2018	CONSTRUCTION (If applicable)	
	(3) BRIEF DESCRIPTION (Brief scope, size, cost, etc.) AND SPECIFIC ROLE	X Check if project performed with		
C.	<b>Project Manager.</b> The Panama City Water and Wastewater System Reloc utilities that were in conflict with the proposed improvements and to tie i 390 Widening Project. The City was required to relocate their water and Highway 390 widening project. The project included the installation of a 6 inch and 2 inch water mains, fire hydrants, valves, fittings, and new potential of the second s	nto the proposed utilities f wastewater infrastructure pproximately 4,400 linear f	or the FDOT Highway due to the FDOT	
	(1) TITLE AND LOCATION (City and State)	(2) YEAR C	OMPLETED	
	Wastewater Improvements (Parker, FL)	PROFESSIONAL SERVICES 2017	CONSTRUCTION (If applicable) Ongoing	
	(3) BRIEF DESCRIPTION (Brief scope, size, cost, etc.) AND SPECIFIC ROLE	X Check if project performed with	current firm	
d. <b>Project Engineer.</b> Dewberry worked with the City of Parker to inspect the condition of the city's existing and to identify areas that required upgrades and replacement. Dewberry prepared a Facilities Plan with projected costs, and priorities for improvements and assisted the City in securing funds through the SR consisted of design for approximately 7,000 LF of sewer force main replacement, 2,450 LF of direction upgrades, and manhole rehabilitation.			with recommendations, e SRF. The work	

E. RESUMES OF KEY PERSONNEL PROPOSED FOR THIS CONTRACT (Complete one Section E for each key person.)				
12. NAME 13. ROLE IN THIS CONTRACT 14. YEARS EXPERIENCE				
Nicole Gough BWS	Nicole Gough, PWS Senior Environmental Scientist		b. WITH CURRENT FIRM	
Nicole Gough, PWS			6	
15. FIRM NAME AND LOCATION ( <i>City and State</i> ) Dewberry Engineers Inc. (Orlando, FL)	1			
16. EDUCATION (Degree and Specialization)	17. CURRENT PROFESSIONAL REGISTRATION (State	, ,		
BS/Parks and Recreation/Resource Management,	Professional Wetland Scientist #2585	5; FL Certified	d Prescribed Burn	
Specialization in NPS Level II Law EnforcementManager #20144567; FL Certified Pesticide Applicator #PB11275; FL Certified Stormwater Management Inspector #3799; Railroad Worker's Safety Certified; Federal Red Card				
18. OTHER PROFESSIONAL QUALIFICATIONS (Publications, Organizations, Training, Awards, etc.)				

Nicole Gough has 23 years of experience in project management related to ecological evaluation, planning, permitting, and oversight of regional transportation and infrastructure projects, large agricultural projects, and land development. Nicole previously served as a wetlands biologist and regulatory reviewer for both the South Florida Water Management District (SFWMD) and SJRWMD. While working with both private and public entities, Nicole has garnered extensive permitting experience in all aspects of federal, state, and local permitting, including National Pollutant Discharge Elimination System (NPDES). Additional expertise includes threatened and endangered species surveys, wetland determinations, biology, botany, conservation biology, ecology, emergency management, Endangered Species Act compliance for Letter of Map Revision (LOMR)/Conditional Letter of Map Revision (CLOMR), GIS data collection and mapping, preparation of technical specifications and contract documents, and stakeholder coordination/ facilitation.

	19. RELEVANT PROJECTS			
	(1) TITLE AND LOCATION (City and State)	(2) YEAR C	OMPLETED	
	Narcoossee CDD (Orlando, FL)	PROFESSIONAL SERVICES	CONSTRUCTION (If applicable)	
		Ongoing	N/A	
	<ul> <li>(3) BRIEF DESCRIPTION (<i>Brief scope, size, cost, etc.</i>) AND SPECIFIC ROLE</li> <li><b>Environmental Scientist.</b> The Narcoossee CDD is located in Orlando, Florida, and consists of approximately 416 acres. The project is projected to have 540 single-family units, 860 multi-family units, and 278,000 square feet of retail and offi space. The Narcoossee CDD encompasses the entire 416 acres and will construct, operate, and maintain infrastructure t support all of its communities. As the CDD Engineer, our services include engineering evaluations, owner coordination w City of Orlando and Orange County, and approval of all development and construction activities.</li> </ul>			
a.				
	(1) TITLE AND LOCATION (City and State)	(2) YEAR C	OMPLETED	
	Live Oak Lake CDD (Twin Lakes Development) (Osceola County, FL)	PROFESSIONAL SERVICES	CONSTRUCTION (If applicable)	
		Ongoing	N/A	
(3) BRIEF DESCRIPTION ( <i>Brief scope, size, cost, etc.</i> ) AND SPECIFIC ROLE X Check if project performed with current firm		current firm		

b. **Environmental Scientist.** Live Oak Lake CDD is a multi-phased active adult community consisting of residential units, green open space tracts with community facilities, and a community amenity center located just off of Live Oak Lake. Phases 1 – 8 consists of a mix of 50-foot, 70-foot and duplex units totaling 2,023 units. Dewberry's services include entitlements, planning, surveying, site/civil engineering, roadway design, bridge design, signal design, environmental/permitting, landscape/hardscape design, assistance with the City master upsizing agreements, and construction administration.

(1) TITLE AND LOCATION (City and State)	(2) YEAR COMPLETED	
Lakewood Ranch CDDs 1, 2, 4, 5, and 6 (Sarasota and Manatee County,	PROFESSIONAL SERVICES	CONSTRUCTION (If applicable)
FL)	Ongoing	Ongoing
(3) BRIEF DESCRIPTION (Brief scope, size, cost, etc.) AND SPECIFIC ROLE	X Check if project performed with current firm	

Environmental Scientist. Lakewood Ranch is an unincorporated 17,500-acre community in Sarasota and Manatee County.
 Established in 1995, there is an 8,500-acre master planned community within the ranch, consisting of seven villages with a variety of housing types and five CDDs. It contains A-rated schools, shopping, business parks, hospital and medical center, three different golf courses, an athletic center with fitness, aquatics, and lighted tennis courts. Lakewood Ranch has over 150 miles of sidewalks and trail, community parks, lakes, and nature preserves abundant with native wildlife. As District Engineer, our services include engineering, planning, surveying, permitting, landscape architecture, owner coordination with City/County, and approval of all development and construction activities.

E. RESUMES OF KEY PERSONNEL PROPOSED FOR THIS CONTRACT (Complete one Section E for each key person.)				
12. NAME	13. ROLE IN THIS CONTRACT	14.	YEARS EXPERIENCE	
Bill Hinkle, PSM	Survey Manager	a. TOTAL <b>42</b>	b. WITH CURRENT FIRM 15	
15. FIRM NAME AND LOCATION (City and State) Dewberry Engineers Inc. (Orlando, FL)				
6. EDUCATION (Degree and Specialization)       17. CURRENT PROFESSIONAL REGISTRATION (State and Discipline)         N/A       FL Professional Surveyor and Mapper #LS4633				

Bill Hinkle, a Transportation Survey Project Manager with Dewberry, has over 41 years in various types of surveying and mapping, including over 19 years with the Florida Department of Transportation (FDOT) in District One. His experience includes right-of-way maps, right-of-way control maps, mitigation site surveys, geodetic surveys, design surveys, right-of-way surveys, subsurface utility engineering surveys, horizontal and vertical control, including utilization of electronic field book, topographic, and construction surveying. Bill served as District One's Location Surveyor for six years, where his responsibilities included managing three to four District-Wide Surveying and Mapping Contracts, planning, scheduling, supervising, and quality control of 45 plus or minus projects yearly of various right-of-way and design surveys. He supervised and coordinated assignments of the Survey Department's Electronic Survey section and the engineering/land surveying assignments of two to four Department field survey crews.

	19. RELEVANT PROJECTS				
	(1) TITLE AND LOCATION (City and State)	(2) YEAR COMPLETED			
	Dowden West CDD (Orlando, FL)	PROFESSIONAL SERVICES	CONSTRUCTION (If applicable)		
		Ongoing	N/A		
	(3) BRIEF DESCRIPTION (Brief scope, size, cost, etc.) AND SPECIFIC ROLE	X Check if project performed with c	current firm		
a.	<b>Survey Manager.</b> Dowden West is a 736-acre master planned, residentia units and divided into 10 villages. As District Engineer, our services includ reuse water distribution systems, stormwater management, environment improvements, and survey.	de water distribution, sanita	ary sewer collection,		
	(1) TITLE AND LOCATION (City and State)	(2) YEAR CO	OMPLETED		
	Live Oak Lake CDD (Twin Lakes Development) (Osceola County, FL)	PROFESSIONAL SERVICES Ongoing	CONSTRUCTION (If applicable)		
	(3) BRIEF DESCRIPTION (Brief scope, size, cost, etc.) AND SPECIFIC ROLE	X Check if project performed with c	current firm		
b.	Survey Manager. Live Oak Lake CDD is a multi-phased active adult common open space tracts with community facilities and a community amenity cer 1 – 8 consists of a mix of 50-feet, 70-feet and duplex units totaling 2,023 planning, surveying, site/civil engineering, roadway design, bridge design landscape/hardscape design, assistance with the City master upsizing ag	nter located just off of Live units. Dewberry's services n, signal design, environme	Oak Lake. Phases include entitlements, ental/permitting,		
	(1) TITLE AND LOCATION (City and State)	(2) YEAR COMPLETED			
	Lakewood Ranch CDDs 1, 2, 4, 5, and 6 (Sarasota and Manatee County,	PROFESSIONAL SERVICES	CONSTRUCTION (If applicable)		
	FL)	Ongoing	Ongoing		
	(3) BRIEF DESCRIPTION (Brief scope, size, cost, etc.) AND SPECIFIC ROLE	X Check if project performed with c	current firm		
C.	<b>Survey Manager.</b> Lakewood Ranch is an unincorporated 17,500-acre con Established in 1995, there is an 8,500-acre master planned community w variety of housing types and five CDDs. It contains A-rated schools, shop three different golf courses, an athletic center with fitness, aquatics, and 150 miles of sidewalks and trail, community parks, lakes, and nature pres Engineer, our services include engineering, planning, surveying, permittin City/County, and approval of all development and construction activities.	vithin the ranch, consisting ping, business parks, hosp lighted tennis courts. Lake erves abundant with native ng, landscape architecture,	of seven villages with a bital and medical center, wood Ranch has over e wildlife. As District		
	(1) TITLE AND LOCATION (City and State)	(2) YEAR CO	OMPLETED		
	West Villages Improvement District (Sarasota County, FL)	PROFESSIONAL SERVICES	CONSTRUCTION (If applicable)		
		Ongoing	N/A		
	(3) BRIEF DESCRIPTION (Brief scope, size, cost, etc.) AND SPECIFIC ROLE	X Check if project performed with c	current firm		
d.	<b>Survey Manager.</b> The West Villages Improvement District ("District") is lo Sarasota County, Florida. The District encompasses approximately 8,200 and 3,300 +/- acres in unincorporated Sarasota County. The services incl infrastructure (including water treatment plants and wastewater treatment facilities, infrastructure, roadways, signalization improvements, and parking	) +/- acres of land within the luded earthwork, water and it plants), stormwater mana	e City of North Port d sewer facilities and		

E. RESUMES OF KEY PERSONNEL PROPOSED FOR THIS CONTRACT (Complete one Section E for each key person.)				
12. NAME	13. ROLE IN THIS CONTRACT	14. '	YEARS EXPERIENCE	
Michael Urchuk, RLA	Senior Landscape Architect	a. TOTAL	b. WITH CURRENT FIRM	
Michael Ofchuk, RLA	Senior Landscape Architect	31	5	
5. FIRM NAME AND LOCATION (City and State)				
Dewberry Engineers Inc. (Orlando, FL)				
16. EDUCATION (Degree and Specialization)	17. CURRENT PROFESSIONAL REGISTRATIO	N (State and Discipline)		
BS/Landscape Architecture FL Registered Landscape Architect #LA6666675				
18. OTHER PROFESSIONAL QUALIFICATIONS (Publications, C	Drganizations, Training, Awards, etc.)			

Michael Urchuk has 31 years of experience and has a varied background in landscape architecture and planning. As a Project Manager, he is responsible for coordination across design disciplines and acts as a liaison between the owner, design team, and contractor. He is also responsible for coordinating design efforts and project submittals. Michael's experience as a landscape architect includes retail office, residential, mixed-use, streetscapes, and recreational uses as well as hardscape and irrigation design. Hardscape designs include corporate plazas, streetscapes, fountains, amenity areas for multi-family projects, and urban plazas. Michael also provides construction administration services on multiple levels to include shop drawing and RFI review, field reports, final punch lists, and on-site project coordination meeting.

	19. RELEVANT PROJECTS				
	(1) TITLE AND LOCATION (City and State)	(2) YEAR C	OMPLETED		
	Live Oak Lake CDD (Twin Lakes Development) (Osceola County, FL)	PROFESSIONAL SERVICES	CONSTRUCTION (If applicable)		
		Ongoing	N/A		
	(3) BRIEF DESCRIPTION (Brief scope, size, cost, etc.) AND SPECIFIC ROLE	X Check if project performed with a	current firm		
a.	Landscape Architect. Live Oak Lake CDD (Twin Lakes Development) is a of residential units, green open space tracts with community facilities, an of Live Oak Lake. Phases 1 – 8 consists of a mix of 50-foot, 70-foot and d services include entitlements, planning, surveying, site/civil engineering, environmental/permitting, landscape/hardscape design, assistance with construction administration.	d a community amenity ce luplex units totaling 2,023 roadway design, bridge de	nter located just off units. Dewberry's esign, signal design,		
	(1) TITLE AND LOCATION (City and State)	(2) YEAR C	OMPLETED		
	VillaSol CDD (Osceola County, FL)	PROFESSIONAL SERVICES	CONSTRUCTION (If applicable)		
		Ongoing	N/A		
b.	(3) BRIEF DESCRIPTION (Brief scope, size, cost, etc.) AND SPECIFIC ROLE	X Check if project performed with a	current firm		
	<b>Landscape Architect.</b> As District Engineer, Dewberry's services include s and sewer system design, roadway design, landscaping, recreational fac management and inspection services during construction.				
	(1) TITLE AND LOCATION (City and State)	(2) YEAR C	OMPLETED		
	Osceola County Fire Training Facility (Osceola County, FL)	PROFESSIONAL SERVICES 2019	CONSTRUCTION (If applicable) 2019		
0	(3) BRIEF DESCRIPTION (Brief scope, size, cost, etc.) AND SPECIFIC ROLE	X Check if project performed with a	current firm		
C.	<b>Landscape Architect.</b> This project included the design of a new Fire Trai Department. Located on approximately 11 acres, site elements include an station with three fire bays, fire station training building, burn tower, and	n Open Air Training Course	-		
	(1) TITLE AND LOCATION (City and State)	(2) YEAR C	OMPLETED		
	Lancaster Park East (St. Cloud, FL)	PROFESSIONAL SERVICES	CONSTRUCTION (If applicable)		
		Ongoing	N/A		
	(3) BRIEF DESCRIPTION (Brief scope, size, cost, etc.) AND SPECIFIC ROLE	X Check if project performed with a	current firm		
d.	<b>Landscape Architect.</b> This project consists of 461 single family units and community facilities. Dewberry was tasked with designing and permitting the site layout, stormwater management facilities, utilities, grading, drainage, easement vacations, Federal Emergency Management Agency (FEMA), CLOMR and LOMR approvals. Dewberry provided planning and entitlements, landscape/hardscape design, site/civil engineering, and construction administration.				
	(1) TITLE AND LOCATION (City and State)	(2) YEAR C	OMPLETED		
	CFX, Roadway Operations Facility (Orlando, FL)	PROFESSIONAL SERVICES	CONSTRUCTION (If applicable)		
		Ongoing	N/A		
0	(3) BRIEF DESCRIPTION (Brief scope, size, cost, etc.) AND SPECIFIC ROLE	X Check if project performed with a			
e.	Landscape Architect. As the General Engineering Consultant to CFX, De engineering services for the CFX Roadway Operations Facility. The new fueling station, small vehicle maintenance bays, warehouse, three enclose and laydown yard.	facility includes a 6,500 sq	uare foot office building,		

E. RESUMES OF KEY PERSONNEL PROPOSED FOR THIS CONTRACT (Complete one Section E for each key person.)				
12. NAME	13. ROLE IN THIS CONTRACT	14. \	EARS EXPERIENCE	
Sarah Maier	GIS Technician/Planner	a. TOTAL 18	b. WITH CURRENT FIRM	
15. FIRM NAME AND LOCATION (City and State) Dewberry Engineers Inc. (Orlando, FL)				
16. EDUCATION (Degree and Specialization) BS/Engineering	17. CURRENT PROFESSIONAL REGISTRATION	N (State and Discipline)		

Sarah Maier has experience in development entitlements for a variety of land uses and project sizes, including Developments of Regional Impact (DRIs), comprehensive policy plan amendments, zonings, planned developments, and conceptual land use planning. Sarah's responsibilities have ranged from policy and code amendments, GIS analyses as it pertains to land use planning and growth forecasting, and includes projects involving commercial, industrial, residential, and mixed uses.

	19. RELEVANT PROJECTS		
	(1) TITLE AND LOCATION (City and State)	(2) YEAR	COMPLETED
	Live Oak Lake CDD (Twin Lakes Development) (Osceola County, FL)	PROFESSIONAL SERVICES Ongoing	CONSTRUCTION (If applicable) Ongoing
	(3) BRIEF DESCRIPTION (Brief scope, size, cost, etc.) AND SPECIFIC ROLE	X Check if project performed wit	h current firm
à.	<b>Project Planner/GIS Technician.</b> Live Oak Lake CDD (Twin Lakes Develor consisting of residential units, green open space tracts with community just off of Live Oak Lake CDD. Phases 1 – 8 consists of a mix of 50-foot, Dewberry's services include entitlements, planning, surveying, site/civil design, environmental/permitting, landscape/hardscape design, assistant construction administration.	facilities, and a communit 70-foot and duplex units engineering, roadway des	y amenity center located totaling 2,023 units. sign, bridge design, signal
	(1) TITLE AND LOCATION (City and State)	(2) YEAR	COMPLETED
	Dowden West CDD (Orlando, FL)	PROFESSIONAL SERVICES	CONSTRUCTION (If applicable)
		Ongoing	N/A
	(3) BRIEF DESCRIPTION (Brief scope, size, cost, etc.) AND SPECIFIC ROLE	X Check if project performed wit	
	<ul> <li>collection, reuse water distribution systems, stormwater management, e roadway improvements, and survey.</li> <li>(1) TITLE AND LOCATION (<i>City and State</i>)</li> </ul>	(2) YEAR	COMPLETED
	Deer Run CDD (Bunnell, FL)	PROFESSIONAL SERVICES Ongoing	CONSTRUCTION (If applicable) Ongoing
	(3) BRIEF DESCRIPTION (Brief scope, size, cost, etc.) AND SPECIFIC ROLE	X Check if project performed wit	h current firm
С.	<b>GIS Technician</b> . Dewberry serves as the current District Engineer for this with 749 units. Our services have included attending monthly District Bo construction pay applications, and providing general consulting services assignments include planning, preparing reports and plans, surveying desystems and facilities, water and sewer system and facilities, roads, land	ard meetings, processing and input to the Board o esigns and specifications	pay requisitions and f Directors. Specific for water management
	(1) TITLE AND LOCATION (City and State)		COMPLETED
	Country Greens CDD (Sorrento Springs Planned Development) (Sorrento, FL)	PROFESSIONAL SERVICES Ongoing	CONSTRUCTION (If applicable)
		X Check if project performed wit	
		single-family lots, an 18-h 680 acres and will constru- d the Master Planning for d clubhouse. We develop mmunity building. As the ecture, owner coordination	ole golf course, and uct, operate and maintain the community which ed a Community Park area CDD Engineer, our service

E. RESUMES OF KEY PERSONNEL PROPOSED FOR THIS CONTRACT (Complete one Section E for each key person.)				
12. NAME	13. ROLE IN THIS CONTRACT	14. \	'EARS EXPERIENCE	
Barry Roy	Construction Inspector	a. TOTAL 37	b. WITH CURRENT FIRM 37	
15. FIRM NAME AND LOCATION ( <i>City and State</i> ) Dewberry Engineers Inc. (Orlando, FL)	1			
16. EDUCATION (Degree and Specialization)	17. CURRENT PROFESSIONAL REGISTRATIO	N (State and Discipline)		
BS/Environmental Engineering	N/A			

Barry Roy is responsible for all construction management and administration activities of the firm's Central Florida operations. He has more than 37 years of diversified experience in public and private waterworks, sewage, roadway, and drainage construction projects. Barry is experienced in the construction of water and wastewater transmission mains, trunk gravity sewers, master pumping stations, stormwater management systems, street drainage systems, roadways, and associated structures. He routinely performs cost estimating, construction inspections, value engineering, quality control, construction administration, and prepares contract documents and bid packages. He is able to translate this experience into the successful completion of projects.

	19. RELEVANT PROJECTS		
	(1) TITLE AND LOCATION (City and State)	(2) YEAR C	OMPLETED
	Live Oak Lake CDD (Twin Lakes Development) (Osceola County, FL)	PROFESSIONAL SERVICES Ongoing	CONSTRUCTION (If applicable)
	(3) BRIEF DESCRIPTION (Brief scope, size, cost, etc.) AND SPECIFIC ROLE	X Check if project performed with a	current firm
a.	<b>Construction Manager.</b> Live Oak Lake CDD (Twin Lakes Development) is of residential units, green open space tracts with community facilities, an Live Oak Lake CDD. Phases 1 – 8 consists of a mix of 50-foot, 70-foot an services include entitlements, planning, surveying, site/civil engineering, environmental/permitting, landscape/hardscape design, assistance with construction administration.	nd a community amenity ce d duplex units totaling 2,02 roadway design, bridge de	nter located just off of 23 units. Dewberry's esign, signal design,
	(1) TITLE AND LOCATION (City and State)	(2) YEAR C	OMPLETED
	Country Greens CDD (Sorrento Springs Planned Development)	PROFESSIONAL SERVICES	CONSTRUCTION (If applicable)
	(Sorrento, FL)	Ongoing	N/A
	(3) BRIEF DESCRIPTION (Brief scope, size, cost, etc.) AND SPECIFIC ROLE	X Check if project performed with a	current firm
b.	County, Florida. Developed by Hewitt Properties, Inc., the project contain and clubhouse facilities. The Country Greens CDD encompasses the ent maintain infrastructure to support the Sorrento Hills community. Our firm which included the development of all "green areas" tied to the golf cou Park area that provided the entire Village a pool area and rustic style cer our services included engineering, planning, surveying, permitting, lands Eustis and Lake County, and approval of all development and construction	tire 680 acres and will cons provided the Master Plann rse and clubhouse. We dev ntered community building scape architecture, owner of	struct, operate and ning for the community veloped a Community . As the CDD Engineer,
	(1) TITLE AND LOCATION (City and State)	(2) YEAR C	OMPLETED
	Highland Meadows CDD (Polk County, FL)	PROFESSIONAL SERVICES	CONSTRUCTION (If applicable)
		Ongoing	Ongoing
_	(3) BRIEF DESCRIPTION (Brief scope, size, cost, etc.) AND SPECIFIC ROLE	X Check if project performed with o	current firm
C.	<b>Construction Manager.</b> Highland Meadows is a 263.5-acre master plann Davenport in Polk County. The Development is approved as a planned of Dewberry services included civil engineerin, construction estimates and jurisdictional lines, and permitting, due diligence, permitting, planning, la	levelopment for 222 single administration, coordinatio	e-family unit community. In of environmental,
	(1) TITLE AND LOCATION (City and State)	( )	OMPLETED
	Deer Run CDD (Bunnell, FL)	PROFESSIONAL SERVICES	CONSTRUCTION (If applicable)
	(3) BRIEF DESCRIPTION (Brief scope, size, cost, etc.) AND SPECIFIC ROLE	Ongoing           X         Check if project performed with a	Ongoing
d.	<b>Construction Manager.</b> Dewberry serves as the current District Enginee Community with 749 units. Our services have included attending month requisitions and construction pay applications, and providing general co Directors. Specific assignments include planning, preparing reports and water management systems and facilities, water and sewer system and f and street lighting.	r for this +/- 602-acre Mast ly District Board meetings, nsulting services and input plans, surveying designs a	er Planned Golf processing of pay to the Board of nd specifications for

F. EXAMPLE PROJECTS WHICH BEST ILLUSTRATE PROPOSED TEAM'S QUALIFICATIONS FOR THIS CONTRACT (Present as many projects as requested by the agency, or 10 projects, if not specified. Complete one Section F for each project.)	
PROFESSIONAL SERVICES	CONSTRUCTION (If applicable)
Ongoing	N/A
	s, if not specified.

a. PROJECT OWNER	b. POINT OF CONTACT NAME	c. POINT OF CONTACT TELEPHONE NUMBER
Government Management Services	George Flint	407.841.5524

24. BRIEF DESCRIPTION OF PROJECT AND RELEVANCE TO THIS CONTRACT (Include scope, size, and cost)



COST \$500,000 (Consultant Fees to

Dowden West is a 736.28-acre master planned, residential community with 1,446 residential units located in the City of Orlando. The development is 10 villages within the approved planned development for Starwood, which encompasses approximately 2,558 acres and is entitled for 4,400 residential units.

As District Engineer, we have been responsible for providing the master utility design for the water, sewer, and reuse systems, in addition to master stormwater modeling for an approximately 6,500-acre watershed that the Dowden West CDD. This modeling was used for both stormwater management design and FEMA floodplain determination.

Other services include landscape architecture design for the common open spaces and community parks, the design of community roads that also include the extension of the four-lane Dowden Road through the community, and boundary surveys, topographic surveys, tree surveys, and other additional surveys as needed.

JEINVICED	•	SE	RVI	CES	
-----------	---	----	-----	-----	--

Date)

SERVICES
Boundary Surveys
Environmental/Permitting
Landscape Architecture
Roadway Design/Improvements
Stormwater Management
Topographic Surveys
Tree Surveys
Utility Design

	(1) FIRM NAME	(2) FIRM LOCATION (City and State)	(3) ROLE
a.	Dewberry Engineers Inc.	Orlando, FL	District Engineer

QUAL (Present as many projects a	TS WHICH BEST ILLUSTRATE PROF IFICATIONS FOR THIS CONTRACT as requested by the agency, or 10 proje- plete one Section F for each project.)			20. EXAMPLE PROJECT KEY NUMBER <b>#2</b>
21. TITLE AND LOCATION (City and State)			22. YEA	R COMPLETED
Lakewood Ranch CDD 1, 2, 4, 5, and 6 (Sarasota and Manatee County, FL)			NAL SERVICES Ongoing	CONSTRUCTION (If applicable) Ongoing
	23. PROJECT OWNER'S INFO	RMATION		
a. PROJECT OWNER	b. POINT OF CONTACT NAME		c. POINT OF CO	NTACT TELEPHONE NUMBER
Lakewood Ranch CDD	Steve Zielinski	Steve Zielinski 941-907-020		202 Ext 229
24. BRIEF DESCRIPTION OF PROJECT AND RELEVA	NCE TO THIS CONTRACT (Include scope, size, and cos	;)		
	Lakewood Ranch is an uninco located on Florida's Gulf Coas 1995. The five CDDs we serve Lakewood Ranch Developme shopping, business parks, hos aquatics, and lighted tennis co	t in Sarasota cover an 8,5 nt. The overa spital and me	and Manatee 500-acre comr II developmen	Counties, established in munity within the larger at contains A-rated schools,

As the CDD Engineer for the five CDD's, Dewberry's services include engineering, surveying, permitting, owner coordination with the County's review, and approval of construction activities. Dewberry's services also include water and wastewater improvements and upgrades, roadway and storm sewer redesign and repair, stormwater inspections, review and upgrades, coordination of traffic issues including signalization with County officials, oversight of other engineers, assistance with bidding, contractor selection, construction oversight, pay application review, and final project certification and closeout.

•	<b>COST</b> \$906,730 (Consultant Fees to
	Date)
•	SERVICES
	Civil Engineering
	Compliance Monitoring
	Construction Estimates and
	Administration
	Coordination and Monitoring of
	Environmental Jurisdictional Areas
	through Permitting Agencies
	Design Evaluations and Analysis
	Drainage/Stormwater Management
	Monthly Board Meeting Attendance
	Permitting
	Planning
	Surveying
	Utilities

	25. FIRMS FROM SECTION C INVOLVED WITH THIS PROJECT				
	(1) FIRM NAME	(2) FIRM LOCATION (City and State)	(3) ROLE		
a.	Dewberry Engineers Inc	Sarasota, FL	District Engineer		
	·	·	·		

F. EXAMPLE PROJECTS WHICH BEST ILLUSTRATE PF QUALIFICATIONS FOR THIS CONTRAC (Present as many projects as requested by the agency, or 10 p	20. EXAMPLE PROJECT KEY NUMBER	
Complete one Section F for each project.		#3
21. TITLE AND LOCATION (City and State)	22. YEA	R COMPLETED
	PROFESSIONAL SERVICES	CONSTRUCTION (If applicable)
Westside Haines City CDD (Winter Haven, FL)	Ongoing	

a. PROJECT OWNER	b. POINT OF CONTACT NAME	c. POINT OF CONTACT TELEPHONE NUMBER
Government Management Services	Jillian Burns	407.841.5524 ex. 115

24. BRIEF DESCRIPTION OF PROJECT AND RELEVANCE TO THIS CONTRACT (Include scope, size, and cost)



The Westside Haines City CDD is 613.43 acres located in Winter Haven, Florida. The District currently contains approximately 613.43 acres and is expected to consist of 2,752 residential lots of various sizes for single-family lots and townhome lots with recreation/amenity areas, parks, and associated infrastructure for the various villages.

Dewberry is the CDD Engineer for this project. Our services include civil engineering, permitting, roadway design, stormwater monitoring, permit, recreational facilities, and infrastructure review reports.

٠	<b>COST</b> \$44,500.00 (CONSULTANT FEES
	TO DATE)

#### • SERVICES

Civil Engineering Permitting Roadway Design Stormwater Monitoring and Permit Recreational Facilities Infrastructure Review Reports

	(1) FIRM NAME	(2) FIRM LOCATION (City and State)	(3) ROLE
a.	Dewberry Engineers Inc.	Orlando, FL	District Engineer

F. EXAMPLE PROJECTS WHICH BEST ILLUSTRATE PROPOS QUALIFICATIONS FOR THIS CONTRACT (Present as many projects as requested by the agency, or 10 projects Complete one Section F for each project.)	20. EXAMPLE PROJECT KEY NUMBER #4			
21. TITLE AND LOCATION (City and State)	22. YEAR	COMPLETED		
	PROFESSIONAL SERVICES	CONSTRUCTION (If applicable)		
Highland Meadows CDD (Polk County, FL)	Ongoing			

a. PROJECT OWNER	b. POINT OF CONTACT NAME	c. POINT OF CONTACT TELEPHONE NUMBER
Rizette & Company, Inc	Richard Hernandez	407.472.2471 Ext. 0864

24. BRIEF DESCRIPTION OF PROJECT AND RELEVANCE TO THIS CONTRACT (Include scope, size, and cost)



**COST** \$350,000 (CONSULTANT FEES)

Highland Meadows is a 263.5-acre master planned, residential community located in the city of Davenport in Polk County. The development is approved as a planned development for 222 single-family unit community. The CDD is located on the south side of County Road 547 - Holly Hill Road and the north side of Olsen Road. The community consists of CDD owned roadways, stormwater ponds and conservation areas. Dewberry has provided services to the District in the review and repair of roadways, stormwater systems, street signage, and landscape architecture improvements. We have assisted in the bidding and construction of the many infrastructure facilities within the community.

Dewberry is the CDD Engineer for this project. Our services include civil engineering, construction estimates and administration, coordination of environmental, jurisdictional lines and permitting, due diligence, permitting, planning, landscaping plans, and surveying.

ς	F	R\	/1	C	F	S	

•	SERVICES
	Civil Engineering
	Construction Estimates and Administration
	Coordination of Environmental
	Jurisdictional Lines and Permitting
	Due Diligence
	Permitting
	Planning
	Landscaping Plans
	Surveying

	(1) FIRM NAME	(2) FIRM LOCATION (City and State)	(3) ROLE
a.	Dewberry Engineers Inc.	Orlando, FL	District Engineer

F. EXAMPLE PROJECTS WHICH BEST ILLUSTRATE PROPOSED TEAM'S QUALIFICATIONS FOR THIS CONTRACT (Present as many projects as requested by the agency, or 10 projects, if not specified. Complete one Section F for each project.)	
PROFESSIONAL SERVICES	CONSTRUCTION (If applicable)
Ongoing	Ongoing
	s, if not specified. 22. YEAR PROFESSIONAL SERVICES

a. PROJECT OWNER	b. POINT OF CONTACT NAME	c. POINT OF CONTACT TELEPHONE NUMBER
Government Management Services	Jason Showe	407.841.5524

24. BRIEF DESCRIPTION OF PROJECT AND RELEVANCE TO THIS CONTRACT (Include scope, size, and cost)



The Narcoossee CDD is located in Orange County, Florida, and consists of approximately 416 acres. The project is projected to have 540 single-family units, 860 multi-family units, and 278,000 square feet of retail and office space. The Narcoossee CDD encompasses the entire 416 acres. We will provide services as needed for the construction and will operate and maintain infrastructure to support all of its communities.

Dewberry is the CDD Engineer for this project. Our services include engineering evaluations, owner coordination with City of Orlando and Orange County, and approval of all development and construction activities.

• SERVICES Civil Engineering Construction Administration Development Planning Infrastructure Review Reports Landscape Architecture Permitting Stormwater Monitoring and Permit Compliance Reports Surveying

	(1) FIRM NAME	(2) FIRM LOCATION (City and State)	(3) ROLE
a.	Dewberry Engineers Inc.	Orlando, FL	District Engineer

F. EXAMPLE PROJECTS WHICH BEST ILLUSTRATE PROPOSED TEAM'S QUALIFICATIONS FOR THIS CONTRACT (Present as many projects as requested by the agency, or 10 projects, if not specified. Complete one Section F for each project.)		20. EXAMPLE PROJECT KEY NUMBER
		#6
21. TITLE AND LOCATION (City and State) 22. YEAR CO		COMPLETED
	PROFESSIONAL SERVICES	CONSTRUCTION (If applicable)
Deer Run CDD (Bunnell, FL)	Ongoing	Ongoing

a. PROJECT OWNER	b. POINT OF CONTACT NAME	c. POINT OF CONTACT TELEPHONE NUMBER
Government Management Services	Ernesto Torres	904.940.5850 ext. 403

24. BRIEF DESCRIPTION OF PROJECT AND RELEVANCE TO THIS CONTRACT (Include scope, size, and cost)



Dewberry serves as the current District Engineer for this +/- 602 acre Master Planned Golf Community with 749 units. Our services have included attending monthly District Board meetings, processing of pay requisitions and construction pay applications, and providing general consulting services and input to the Board of Directors.

Specific assignments include planning, preparing reports and plans, surveying designs and specifications for water management systems and facilities, water and sewer system and facilities, roads, landscaping, recreational facilities and street lighting, and other community infrastructure provided by the District, as authorized in Chapter 190 F.S.;and affiliated projects to include engineering contract management and inspection services during construction.

<ul> <li>SERVICES</li> <li>Community Infrastructure</li> <li>Construction Administration</li> <li>Cost Estimates</li> <li>Landscaping</li> <li>Planning</li> <li>Recreational Facilities</li> <li>Reports and Plans</li> <li>Roadway Design</li> <li>Street Lighting</li> <li>Surveying Designs</li> <li>Water Management Systems and Facilities</li> <li>Water and Sewer Systems</li> </ul>

	25. FIRMS FROM SECTION C INVOLVED WIT	TH THIS PROJECT	
A NAME	(2) FIRM LOCATION (City and State)	(3) ROLE	

	(1) FIRM NAME	(2) FIRM LOCATION (City and State)	(3) ROLE
a.	Dewberry Engineers Inc.	Orlando, FL	District Engineer

F. EXAMPLE PROJECTS WHICH BEST ILLUSTRATE PROPOSED TEAM'S QUALIFICATIONS FOR THIS CONTRACT (Present as many projects as requested by the agency, or 10 projects, if not specified. Complete one Section F for each project.)		20. EXAMPLE PROJECT KEY NUMBER <b>#7</b>
21. TITLE AND LOCATION (City and State)	22. YEAR	COMPLETED
	PROFESSIONAL SERVICES	CONSTRUCTION (If applicable)
Live Oak Lake CDD (Twin Lakes Development) (Osceola County, FL)	Ongoing	Ongoing
23. PROJECT OWNER'S INFORM	IATION	

a. PROJECT OWNER	b. POINT OF CONTACT NAME	c. POINT OF CONTACT TELEPHONE NUMBER
Governmental Management Services	Jillian Burns	407.841.5524 ex. 115

24. BRIEF DESCRIPTION OF PROJECT AND RELEVANCE TO THIS CONTRACT (Include scope, size, and cost)



•	<b>COST</b> \$2.1 million (Consultant Fees to Date)
•	SERVICES Assistance with the City Master Upsizing Agreements Civil Engineering
	Construction Administration Entitlements
	Environmental/Permitting Landscape/Hardscape Design Maintenance of Traffic Planning
	Planning Signal Design
	Surveying

Live Oak Lakes CDD (Twin Lakes Development) is a multi-phased, active adult community consisting of residential units, green open space tracts with community facilities, and a community amenity center located just off of Live Oak Lake. The development is situated just east of Hickory Tree Road and west of Live Oak Lake and Sardine Lake in Osceola County. Phases 1 – 8 consists of a mix of 50', 70' and duplex units totaling 2,023 units.

A 42,000+ square foot amenity clubhouse is currently being constructed alongside the oversized pool and cabana area, which includes a bar for food and beverages. The outdoor rec space is under construction just to the south. This area was designed to include bocci ball, pickle ball, horseshoes, tennis courts, and a half basketball court. It also provides walking trails, a boat dock, and a dock for fishing.

In addition to civil engineering services, we also provided roadway design, bridge design, and signal design within the first phase. We were responsible for the roadway widening design of Hickory Tree Road, where services also included drainage and utility extensions. We extended New Nolte Road from the existing intersection east through the first phase of construction. This 150' ROW is master planned to be a four lane divided major collector road in the future. We also designed and oversaw the construction of the vehicular bridge that crosses existing Bullis Road, connecting the northern pool and amenity area with the remainder of the development. We provided signal design for the New Nolte and Hickory Tree Road Intersection, which also includes golf cart paths and golf cart path crossings at the updated intersection.

Utilities have been master designed for the build out of the development, which will include city master transmission mains for the 24" potable water main and 24" reclaim main, along with five sanitary lift stations to service the phases of the development as they are constructed. Phase 1 of the project utilizes two sanitary lift stations, a portion of the 24" potable and reclaim mains. The first lift station is located on the west side of Hickory Tree Road. The second lift station is located along the extension of Nolte Road east of Hickory Tree Road. This lift station has been

designed to accept additional flows from future phases of this development. This lift station pumps into a force main down the Nolte Road extension and connects to the existing 20" force main located within the Hickory Tree ROW.

25. FIRMS FROM SECTION C INVOLVED WITH THIS PROJECT			
	(1) FIRM NAME	(2) FIRM LOCATION (City and State)	(3) ROLE
a.	Dewberry Engineers Inc.	Orlando, FL	District Engineer

QUALIFICA (Present as many projects as req	HICH BEST ILLUSTRATE PROPO TIONS FOR THIS CONTRACT uested by the agency, or 10 projects one Section F for each project.)			20. EXAMPLE PROJECT KEY NUMBER <b>#8</b>	
21. TITLE AND LOCATION (City and State)	R COMPLETED				
West Villages Improvement District (Sarasota County, FL)		PROFESSIONAL SERVICES Ongoing		CONSTRUCTION (If applicable) N/A	
	23. PROJECT OWNER'S INFORM	<b>/</b> IATION			
A. PROJECT OWNER	b. POINT OF CONTACT NAME		c. POINT OF COM	NTACT TELEPHONE NUMBER	
Government Management Services	William Crosley, District Mana	ager 941-244-2805			
24. BRIEF DESCRIPTION OF PROJECT AND RELEVANCE TO		District ("Di	ctrict") is loss:	tod in the City of North	
	The West Villages Improvement Port and unincorporated Sarasof approximately 8,200 +/- acres of +/- acres in unincorporated Sara- water and sewer facilities and in wastewater treatment plants); ste and infrastructure, readways, sin	ta County, F Fland within sota County frastructure ormwater m	lorida. The Di the City of N 7. The services (including wa anagement a	istrict encompasses orth Port and 3,300 s included earthwork; ater treatment plants and nd drainage facilities	



•	COST \$52,000.00 (Consultant Fees to
	Date)

#### • SERVICES

Water and Sewer Facilities and Infrastructure
Stormwater Management and Drainage Facilities and Infrastructure
Roadways,
Signalization improvements
Recreational Facilities
Park improvements
Governmental Facility Improvements Landscape/Hardscape Design
Signage
Environmental Services

and infrastructure; roadways, signalization improvements, and parking facilities, recreational amenity and park improvements; governmental facility improvements (such as fire stations and police stations); landscaping, hardscaping, and signage, improvements; environmental services; and other similar infrastructure for a mixeduse development.

Additional engineering services may include attendance at Board, staff, and other meetings; participation in the District's issuance of new and maintenance of existing financing; monitoring District projects; overseeing construction and/or acquisition activities; preparation of certifications, documents, and reports in furtherance of District engineering activities; and providing other engineering services as may be authorized by the Board.

#### 25. FIRMS FROM SECTION C INVOLVED WITH THIS PROJECT

	(1) FIRM NAME	(2) FIRM LOCATION (City and State)	(3) ROLE
a.	Dewberry Engineers Inc.	Orlando, FL	District Engineer
	(1) FIRM NAME	(2) FIRM LOCATION (City and State)	(3) ROLE
b.	Dewberry Engineers Inc.	Sarasota, FL	District Engineer

F. EXAMPLE PROJECTS WHICH BEST ILLUSTRATE PROPO QUALIFICATIONS FOR THIS CONTRACT (Present as many projects as requested by the agency, or 10 projects Complete one Section F for each project.)	20. EXAMPLE PROJECT KEY NUMBER <b>#9</b>			
21. TITLE AND LOCATION (City and State)	22. YEAR COMPLETED			
	PROFESSIONAL SERVICES	CONSTRUCTION (If applicable)		
VillaSol CDD (Osceola County, FL)	Ongoing	Ongoing		

#### 23. PROJECT OWNER'S INFORMATION

a. PROJECT OWNER	b. POINT OF CONTACT NAME	C. POINT OF CONTACT TELEPHONE NUMBER
InfraMark	Robert Koncar	407.566.4122

24. BRIEF DESCRIPTION OF PROJECT AND RELEVANCE TO THIS CONTRACT (Include scope, size, and cost)



COST \$375,000 (Consultant Fees to Date) SERVICES Community Infrastructure **Construction Administration Cost Estimates District Board Meetings** Landscape Architecture Planning **Recreational Facilities Design** Reports and Plans Roadway Design Street Lighting Design Surveying Water Management Systems and Facilities

Water and Sewer Systems

VillaSol CDD is located in Osceola County, Florida, which is just minutes from the Orlando International Airport, area attractions and theme parks, and offers amenities like no other community in the area.

Nestled along Boggy Creek, residents have access to a boat dock where they can travel down to East Lake Toho. Resort style amenities include tennis court, basketball court, clubhouse, pool, and soft gate with guard house.

Some of Dewberry's specific assignments for this project include planning, preparing reports and plans, designs and specifications for water management systems and facilities; water and sewer system and facilities, roads, landscaping, recreational facilities and street lighting, other community infrastructure provided by the District, as authorized in Chapter 190 F.S.; and affiliated projects to include engineering contract management and inspection services during construction.

25. FIRMS FROM SECTION C INVOLVED WITH THIS PROJECT							
	(1) FIRM NAME (2) FIRM LOCATION (City and State) (3) ROLE						
a.	Dewberry Engineers Inc.	Orlando, FL	District Engineer				
	1	1	1				

F. EXAMPLE PROJECTS WHICH BEST ILLUSTRATE PROPOS QUALIFICATIONS FOR THIS CONTRACT (Present as many projects as requested by the agency, or 10 projects Complete one Section F for each project.)	20. EXAMPLE PROJECT KEY NUMBER <b>#10</b>					
21. TITLE AND LOCATION (City and State)						
Country Greens CDD (Sorrento Springs Planned Development) (Lake County, FL)	Ongoing	CONSTRUCTION (If applicable) N/A				
23. PROJECT OWNER'S INFORMATION						

a. PROJECT OWNER	b. POINT OF CONTACT NAME	c. POINT OF CONTACT TELEPHONE NUMBER
InfraMark	Robert Koncar	407.566.4122

24. BRIEF DESCRIPTION OF PROJECT AND RELEVANCE TO THIS CONTRACT (Include scope, size, and cost)



Sorrento Springs is a 680-acre planned development within the Country Greens CDD in Lake County, Florida. Developed by Hewitt Properties, Inc., the project will contain 678 single-family lots, and an 18-hole golf course and clubhouse facilities. The Country Greens CDD encompasses the entire 680 acres, and will construct, operate, and maintain infrastructure to support the Sorrento Springs Community. In April 2002, construction of the first of four phases began.

As the CDD Engineer, Dewberry's services include engineering, planning, surveying, permitting, landscape architecture, owner coordination with City of Eustis and Lake County, and approval of all development and construction activities.

•	<b>COST</b> \$320,000 (Consultant Fees to Date)
•	SERVICES Civil Engineering
	Construction Administration
	Due Diligence
	Landscape Architecture
	Permitting
	Planning
	Surveying
	:

#### 25. FIRMS FROM SECTION C INVOLVED WITH THIS PROJECT

	(1) FIRM NAME	(2) FIRM LOCATION (City and State)	(3) ROLE
a.	Dewberry Engineers Inc.	Orlando, FL	District Engineer

G. KEY PERSONNEL PARTICIPATION IN EXAMPLE PROJECTS											
26. NAMES OF KEY PERSONNEL (From Section E, Block 12)	27. ROLE IN THIS CONTRACT (From Section E, Block 13)	(1	28. EXAMPLE PROJECTS LISTED IN SECTION F (Fill in "Example Projects Key" section below before completing table. Place "X" under project key number for participation in same or similar ro					e.)			
·		1	2	3	4	5	6	7	8	9	10
Rey Malavé, PE	District Engineer										
Peter Armans, PE	Assistant District Engineer										
Joe Keezel, PE	Sr. Roadway Engineer										
Marybeth Morin, PE	Sr. Structural Engineer										
Sean Carrigan, PE	Sr. Stormwater Engineer										
Jose Pereira, PE	Sr. Utility Engineer										
Bill Hinkle, PSM	Survey Manager										
Nicole Gough, PWS	Sr. Environmental Scientist										
Michael Urchuk, RLA	Sr. Landscape Architect										
Sarah Maier	GIS Technician/Planner										
Barry Roy	Construction Inspector										

#### 29. EXAMPLE PROJECTS KEY

NO.	TITLE OF EXAMPLE PROJECT (From Section F)	NO.	TITLE OF EXAMPLE PROJECT (From Section F)
1	Dowden West CDD, Orlando, FL	6	Deer Run CDD, Bunnell, FL
2	Lakewood Ranch CDD 1, 2, 4, 5, 6, Sarasota and Manatee County, FL	7	Live Oak Lake CDD (Twin Lakes Development), Osceola County, FL
3	Westside Haines City CDD, Haines City, FL	8	West Villages Improvement District, Sarasota County, FL
4	Highland Meadows CDD, Polk County, FL	9	VillaSol CDD, Osceola County, FL
5	Narcoossee CDD, Orlando, FL	10	Country Greens CDD, Lake County, FL

30. PROVIDE ANY ADDITIONAL INFORMATION REQUESTED BY THE AGENCY. ATTACH ADDITIONAL SHEETS AS NEEDED.

# FIRM QUALIFICATIONS

Dewberry is a leading, multi-disciplined firm with a proven history of providing professional services to a wide variety of public- and private-sector clients. Established in 1956, Dewberry is headquartered in Fairfax, Virginia, with 50 locations and over 2,000 professionals nationwide, including our local office in Orlando. Recognized for combining unsurpassed commitment to client service with deep subject matter expertise, Dewberry is dedicated to solving clients' most complex challenges and transforming their communities.

Dewberry's Florida operation is backed by the resources and stability of a national firm and specializes in site/ civil, environmental, utility infrastructure, transportation engineering, surveying, architecture, and land development services. Dewberry has 15 office locations and over 300 employees in Florida, bringing expertise, qualifications, and resources to cities and counties throughout the state. Dewberry supports large and small projects in the following primary service areas:

- Alternative delivery
- Architecture
- Building engineering
- Disaster response and emergency management
- Energy services
- Environmental services
- Geospatial services
- Mechanical, electrical, and plumbing services
- Program management
- Site/civil services
- Surveying/mapping
- Sustainability
- Transportation
- Water/wastewater/reclaimed water services

We put clients first, we build strong and lasting relationships to become trusted advisors to our clients. Personal commitment to our clients and standing behind our work are central principles of the "Dewberry Way."

#### **Relevant Experience**

The absolute best predictor of future success is past performance and we have a lot of experience in all areas required for this contract. Whether we are providing professional design engineering services or as a previous District Engineer, our track record speaks for itself.

# DEWBERRY HAS 300+ EMPLOYEES IN FLORIDA

During past years in business, **no other Central Florida firm has been more involved in Florida's explosive development.** This is demonstrated by the work we have performed for hundreds of clients over four decades. We have developed a unique general approach to land development projects. Our approach is tried-and-true, and it has proven, time-and-time-again, to reduce the coordination efforts for our clients and, importantly, it produces successful projects.

Dewberry has also developed a "Land Development Process" Manual. All our professional staff members are required to know our quality procedures and to stay abreast of regulatory changes. The purpose of this manual is to describe the method and process in which Dewberry provides planning, design, and construction related services for land development projects. This process minimizes the opportunity for missed deadlines, decreases errors and omissions on the plans, plats, calculations and permits, and maximizes the opportunity to produce high quality, buildable projects, resulting in satisfied clients and a positive company reputation in the engineering community.

We have a defined, workable Quality Control Plan. Every submittal is checked by an independent reviewer using our written quality control procedures. These procedures include Sufficiency Checklists to ensure that the documents are complete. The quality control checks are scheduled within the project master schedule to ensure that time is allocated to make revisions. All of our staff use Quality Control Manuals to ensure that the project is being prepared correctly the first time. All of this detail means that our clients can be confident that they are getting the best possible product from Dewberry.

The following CDD projects are representative of our relevant project experience:

- Baytree CDD, Brevard County
- Cascades at Groveland CDD, Lake County
- Country Greens CDD, Lake County

#### 30. PROVIDE ANY ADDITIONAL INFORMATION REQUESTED BY THE AGENCY. ATTACH ADDITIONAL SHEETS AS NEEDED.

- Covington Park CDD, Hillsborough County
- Deer Run CDD, Flagler County
- Dowden West CDD, Orlando
- East Park CDD, Orange County
- Greater Lakes Sawgrass Bay CDD, Lake Wales
- Highland Meadows CDD, Polk County
- Lake Emma CDD, Groveland
- Lakewood Ranch CDDs 1, 2, 4, 5, 6, Sarasota and Manatee County
- Lakewood Ranch Stewardship, Sarasota and Manatee County
- Live Oak Lake CDD, Osceola County
- Montecito CDD, Brevard County
- Narcoossee CDD, Orange County
- On-Top-of-the-World CDDs, Marion County
  - Chandler Hills East CDD, Marion County
  - Indigo East CDD, Marion County
  - Bay Laurel Center CDD, Marion County
- Osceola Chain of Lakes, Osceola County
- Reedy Creek Improvement District, Osceola County
- Reunion Resort CDD, Osceola County
- Verandas CDD, Pasco County
- Viera CDD, Brevard County
- VillaSol CDD, Osceola County
- West Villages Improvement District, Sarasota County

## **Project Approach**

We have prepared an organizational approach to fit the specific categories of the organization and operations to support both large and small engineering projects. Through our many years of serving as District Engineer, we've been successful at becoming an extension of the CDD's Project Management group, with the ability to understand project needs and proposing only on what is necessary to complete the task at hand. Our management team is committed to a quality product that is consistent with Cypress Bay West CDD's policies and procedures.

Serving as District Engineer is **Rey Malavé, PE**. Rey has 43 years of experience in civil engineering and a diversified background in the design and permitting of infrastructure systems, including public facilities, utility systems, office buildings, commercial developments, recreational facilities, and industrial developments. He has extensive experience with permitting agencies, including FDEP, FDOT, Florida Water Management Districts, and other local agencies. He has served as the District Engineer for over 25 CDDs and Improvement Districts in Florida.

#### **Transportation Services**

Dewberry has provided roadway and bridge design services to numerous governmental agencies throughout Florida for over 30 years. Our projects have ranged from minor intersection improvements and milling and resurfacing of existing roadways to capacity improvements and complex, multilevel interchanges. The extensive experience of our staff in the design, preparation of construction documents, and post design services for roadways, bridges, and associated systems provides Cypress Bay West with the expertise to handle any type of transportation related assignment. Our transportation design staff, coupled with the survey, drainage, environmental, and permitting capabilities, allows us to efficiently complete any assignment, as all disciplines required are available in-house.

Traffic design may include one or more of the following items, dependent upon a specific project: signing design, pavement marking design, signal warrant analysis, signalization design, lighting justification, lighting design, and traffic studies. We have extensive experience in these phases of the project and we are qualified to perform all aspects of traffic engineering.

Engineering services related to structural design may be required for bridge widenings, bridge rail replacements, box culvert extensions, retaining walls, sheet piling, overhead sign structures, multi-post guide signs, signal poles, mast arms light poles and foundations for signs, signal poles, and lighting. We have an experienced inhouse staff to provide these services.

#### Water/Wastewater Services

Our team can provide both utility analyses of existing master systems, preparation and updates to master plans, as well as preparation of utility construction plans. Dewberry can analyze the existing utility systems and make recommendations for upgrades or replacement. We have designed numerous utility collection and transmission facilities, gravity sewers, force mains, reuse water, and potable water systems. We have also designed numerous wastewater and water pump stations. We also have experience in the transformation of septic tank systems by the installation of new sewer systems.

#### 30. PROVIDE ANY ADDITIONAL INFORMATION REQUESTED BY THE AGENCY. ATTACH ADDITIONAL SHEETS AS NEEDED.

#### Stormwater Management Services

Our integrated stormwater management services range from large basin studies to the design of collection systems. Our team has performed analysis on various projects throughout Florida. We have designed culvert replacements to extensions on numerous roadway projects, ranging from two-lane rural widening to multilane expressways.

Drainage design and permitting are critical parts of any project. We will provide assistance to the District in coordination with MS4 support, total maximum daily loads, numeric nutrient criteria support, drainage, erosion and sediment control, stormwater basin modeling, assessment and evaluation drainage systems, design and construction plans for stormwater management systems, and coordination with state and federal agencies.

Assumptions and/or omissions in this area can cause significant delays in the project schedule, increase costs during construction, and even lead to possible litigation against the District. We are experienced in identifying, analyzing, and addressing drainage impacts associated with a variety of project types. Our drainage staff is knowledgeable of Water Management District criteria and we are adept at developing creative and innovative solutions to drainage problems. We also have experience preparing flood studies with FEMA. At the heart of our approach is a thorough document review of the existing plans, USGS Quadrangle Maps, USDA Soil Survey, FEMA Flood Insurance Maps and aerial photographs. With this data in hand, we will perform a field review during the pre-scope meeting, identify all drainage and permitting issues, and discuss possible drainage solutions with the District. Existing drainage patterns, ponding concerns and erosion problems will be documented. We will contact the District's Maintenance Engineer to discuss any concerns regarding the project area.

#### **Survey and Mapping Services**

Dewberry has provided continuing surveying services for many counties and municipalities throughout the State of Florida. Our large in-house survey staff, with numerous crews out of our Orlando office, are well-versed in the rigors of on-call assignments and the immediate response time they require. We utilize state-of-the-art equipment to provide cost effective surveying, ROW mapping, utility designation, and subsurface utility engineering (SUE) for roadway, municipal, and civil development projects. We have extensive experience in boundary surveys, topographic design surveys, tree surveys, inventory surveys, and underground utility mapping. Our survey team has a dedicated staff of photogrammetrists who specialize in aerial photogrammetry, fixed and aerial LiDAR, and GIS mapping. Our services for surveying and mapping may include: asbuilt surveys, boundary surveys, eminent domain surveys, GIS, legal description preparation, plat preparation, property sketches, ROW mapping, SUE, topographic surveys, and utility surveys.

SUE technology combines geophysics, surveying, and civil engineering to better locate underground utilities. This service helps our clients avoid costly utility conflicts and construction delays caused by inaccurately plotted utilities. Our 3-D Laser Scanning equipment allows our survey crews to accurately collect field data comprehensively and, most importantly, safely. Dewberry is one of a select few firms in the state to have this technology.

#### **Environmental/Permitting Services**

From determining wetland lines to the understanding of current rules and regulations for water management districts, our staff has full understanding and experience in providing these services for cities and other governmental agencies. We have obtained permits with the various local, state, and federal agencies for a variety of projects. We understand how to prepare permit applications, work closely with the agencies and obtain permits for your projects. Dewberry will track the permit status for each agency, keep the District informed of the progress of all permits and respond promptly to all requests for additional information.

As part of our efforts for Cypress Bay West CDD, we will assist in determining the permits needed for each development project along with the anticipated schedules for obtaining each permit. Additionally, we have experience in permitting with governmental agencies such as the Water Management Districts, FDEP, Florida Fish and Wildlife Conservation Commission (FFWCC), U.S. Army Corps of Engineers (USACE), and FDOT. We have staff that consists of both engineers and environmental scientists, many of which have worked previously for various permitting agencies.

#### Landscape Architecture/Planning

Dewberry has extensive landscape architecture experience throughout Florida. Our project experience includes residential, retail office, mixed-use, streetscapes, and recreational uses as well as hardscape and irrigation design. Our hardscape designs have included corporate plazas, streetscapes, fountains, amenity areas for multifamily projects, and urban plazas.

Our planning services to Cypress Bay West CDD will include presentations to CDD Commissioners and public meetings, where we would provide assistance to the District for the understanding of technical issues,

30. PROVIDE ANY ADDITIONAL INFORMATION REQUESTED BY THE AGENCY. ATTACH ADDITIONAL SHEETS AS NEEDED.

proposed developments, projected roadway designs, possible ROW changes, and to provide a professional and expert opinion on issues that may be needed by the District. Dewberry can assist the District with the following planning services:

- Comprehensive planning
- Review of comprehensive plan amendments
- Preparing land development regulations, including form based codes, GIS, and mapping services
- Transportation planning
- Revitalization/redevelopment planning

#### **Construction Administration/CEI**

We have continually provided construction administration services to our clients on most of the projects we have designed. Dewberry understands the importance of establishing and maintaining budgets. As a project is constructed, it is imperative that our team monitor the project budget and keep the District consistently informed. We have worked with many cities and counties on providing all construction services, including the assistance in the preparation of bid documents, prebid meetings, pre-construction meetings, construction administration, site observation, pay application review, and approvals. We also provide shop drawing reviews and approvals per construction documents. We will provide assistance to District staff in the administration of construction contracts. Our team is currently providing these services to many municipalities across the state of Florida.

Our construction administration staff is prepared to support the District in various construction management related tasks. We routinely perform these services for both our public and private clients. Our services include:

- Construction Inspection
- Shop Drawing Review
- Pay Application Verification
- Construction Scheduling
- Utility Company Coordination
- Final Regulatory Acceptance
- Record Drawings
- Project Value Engineering
- Bid Document Preparation
- Bid Summarization and Analysis
- Contract Preparation

#### **Task Initiation**

Our Project Approach will vary due to the type of assignment; however, the important first steps in task initiation involve data gathering and scope development.

#### **Data Gathering**

This phase consists of defining the project objectives, identifying elements involved in the task, conducting a field review meeting (if required) and developing a detailed scope of services.

This phase will begin once a specific task or project has been identified by the District. Once identified, we will coordinate with the District to obtain all existing information. This data collection effort is very important in that it provides us valuable information prior to developing the scope of services.

If applicable or desired, an on-site field review meeting will be held jointly with the District and other appropriate agencies to discuss the task objectives and identify areas of concern. Discussions regarding the projects background, scope requirements, project constraints, and other relevant issues will be held to reach an understanding of the overall project goals. Based on the data collection effort and the initial on-site field meeting, the specific plan elements required for the task will be identified and agreed to with the District prior to developing a scope of services.

#### **Scope Development**

A detailed scope of services, fee estimate, and schedule for each task will be developed based on the data gathering efforts and discussions. This scope and work effort will be heavily influenced by the quality of the data collected and the specific needs of each task. Man-hour estimates will be provided for each discipline involved. The scope and work effort will be prepared and negotiated quickly, so as not to affect the schedule.

#### **Other Considerations**

#### **COST CONTROL**

We constantly review our designs and look for ways to save our clients time and money. We exercise common sense engineering to provide practical design solutions and not merely based on the way things have always been done in the past.

#### PROJECT COSTS

We understand the financial constraints that clients face, due to the budget cuts and rising construction and ROW costs. We will review all designs, prepared by Dewberry or others, for cost savings measures that will

#### 30. PROVIDE ANY ADDITIONAL INFORMATION REQUESTED BY THE AGENCY. ATTACH ADDITIONAL SHEETS AS NEEDED.

not affect the intention or safety of the project. Our recent experience has shown that minor changes in the design can save materials, and reduce or avoid costly business damage claims and/or ROW impacts. Another key to cost controls is to estimate costs early in the design process and as the design evolves, not just near the end of the design process. Early cost estimating allows for more options to be explored to keep projects within budget or to notify the District that budgets may need to be adjusted.

#### **PROJECT SCHEDULE**

The importance of maintaining the project schedule through the design or review process cannot be overstated. Dewberry is committed to developing and adhering to the project schedule for each assignment. This is important to us because if we fail to successfully complete any assignment on time, our ability to obtain additional assignments with Cypress Bay West will be limited. Furthermore, we will maintain an overall schedule of projects to help with internal and external coordination. We fully understand what is required to keep a project on schedule. The following proven actions will be used by our team to control the project schedule:

- Experienced Client Manager: Our District Engineer, Rey Malave, routinely manages multi-discipline projects, where coordination is critical. Dewberry's wide range of in-house services ensures close coordination between each discipline, enabling us to direct our staffing resources.
- Weekly Team Meetings: Coordination will be ensured through weekly team meetings. These meetings will be used to track progress on individual tasks and as a planning tool.
- **Monthly Progress Reports:** Monthly progress reports will be supplied to the Cypress Bay West. These reports will be an effective snapshot of the status of each assignment and will be used to identify any potential schedule issues.
- Being Proactive: While managing the schedule, we will be proactive (vs. reactive) on all tasks. Emphasis will be placed on the activity start dates to ensure timely completion.

#### NPDES MS4 PROGRAM SUPPORT

Having completed numerous programs for other cities and counties, we understand the MS4 Program and have the staff that will assist the CDD in updates, compliance questions, and recommendations as needed in the ongoing program. Initiation of Task

Communicates with District Engineer, Rey Malavé

#### Assignment of Task Manager

ONE TASK MANAGER FROM START TO FINISH

#### **Preliminary Design**

- Identify/define project scope
- Initiate site review
- Establish key staff
- Discuss special issues, concerns, additional stakeholders

#### Cost Proposal

- Detailed description of project and scope of services
- Initial estimate of construction cost and fees
- Propose schedule
- · Identify needs for specific information/data

#### Approval/Authorization

#### **Preliminary Design Effort**

- Establish/investigate existing conditions
- Identify/evaluate alternative solutions
- Investigate possible utility conflicts
- Develop scope for required investigative testing
- Develop preliminary design documents
- Quality Assurance/Quality Control review
- Develop cost estimate
- Prepare final preliminary design package



30. PROVIDE ANY ADDITIONAL INFORMATION REQUESTED BY THE AGENCY. ATTACH ADDITIONAL SHEETS AS NEEDED.

#### INDEPENDENT PEER REVIEW

An independent peer review is performed for each phase submittal. This review is performed by senior level staff not directly involved in the project and may be located in a separate office.

#### CONSTRUCTABILITY/BIDABILITY REVIEW

Prior to the 90 and 100 percent submittals, the plans will be subjected to a constructability/bidability review. This review will be performed by our in-house construction administrators.

#### **Quality Assurance/Quality Control**

Dewberry understands the value of repeat business. Our commitment to personalized client service is such that we guarantee we will respond to each client's needs promptly and effectively. From the beginning, we recognized that functional efficiency and technical excellence must be provided as a matter of course in engineering design. Each project produced by our firm reflects this corporate commitment to excellence and our insurance is our Quality Control Plan. Our Quality Assurance Plan and procedures are based on the philosophies that:

- **Plan:** Quality is controlled by adequate planning, coordination, supervision and technical direction, proper definition of job requirements and procedures, and the involvement of experienced professionals.
- **Do:** Quality is achieved by individuals performing work functions carefully and "doing it right the first time".
- **Check:** Quality is verified through checking, reviewing, and supervising work activities, with documentation by objective individuals who were not directly responsible for performing the initial work.
- Act: Quality is ensured by having a manager perform quality assurance functions that involve monitoring and close review of not only the work but also the procedures used in performing the work.

#### **Asset Management**

Dewberry is a leader in developing comprehensive, strategic asset management programs for public infrastructure. We typically utilize and coordinate with IT, GIS, mapping, and other appropriate technologies. Our asset management services are part of an approach for helping clients build dynamic, sustainable organizations that are capable of and committed to delivering the highest possible level of value and service to their customers.

Our team brings a level of credibility to the process that cannot be gained from a strict management-only consulting approach. Over the coming future years, aging infrastructure will require an increasing higher portion of an organization's Capital and Renewal & Replacement (R&R) dollars. Planning today must focus on risk based assessments, including targeted condition assessment to quantify and prioritize limited R&R and capital dollars. The Dewberry Team is comprised of subject matter experts that champion this innovative approach.

### I. AUTHORIZED REPRESENTATIVE

The foregoing is a statement of facts.

32. DATE 6.10.2022

31. SIGNATURE 33. NAME AND TITLE

Rey Malavé, PE, Associate Vice President

					TIONS	1. SOLICITATIC (IF AN				
	PART II – GEN If a firm has branch offices, comple				e seeking work					
	Branch Office) NAME		<i>вресніс віа</i>		3. YEAR ESTABLISHED	4. UNIQUE ENTITY IDE	NTIELER			
	erry Engineers Inc.	91	Dewbe	rry	2013	078839109				
2b. STREET					5.01	NNERSHIP				
	orth Magnolia Avenue, Suite 1000					NINERGIIIF				
2c. CITY Orland	ю	2d. STATE	2e. ZIP CODE 32803		a. TYPE Corporation					
	F CONTACT NAME AND TITLE				b. SMALL BUSINESS STATUS					
	E. Knudsen, PE, Vice President				No					
6b. TELEPHC	6c. EMAIL ADDRESS	wherry com			7. NAME OF FIRM (If block 2a is a The Dewberry Compa	,				
	FIRM NAME(S) (If any)	NDEITY.COIII			8b. YEAR ESTABLISHED	8c. UNIQUE ENTITY ID	ENTIFIER			
ou. I ORMER										
	9. EMPLOYEES BY DISCI	PLINE			10. PROFILE OF FIRM'					
				AN		NUE FOR LAST				
a. Function Code	b. Discipline	c. Number of		a. Profile Code	b. Experience	ce	c. Revenue Index Number			
		(1) FIRM	(2) BRANCH				(see below)			
02	Administrative CADD Technician	215	8	B02 C16	Bridges		6			
08 12	Civil Engineer	78 301	5 13	E09	Construction Surveying Environmental Impact Stu		2			
15	Construction Inspector	104	1	H11	Assessments or Statemen Housing (Residential, Mul	lti-Family;	4			
						partments; Condominiums				
16 20	Construction Manager Economists/Financial Analysts	<u>49</u> 44	1 4	L02 L10	Land Surveying Land Development, Resid	lontial	6			
20	Electrical Engineer	78	4	L10	Land Development, Resid		5			
24	Environmental Scientist	51	5	L12	Land Development, Indus		2			
38	Land Surveyor	193	33	L12	Land Development, Public		3			
39	Landscape Architect	34	4	S09	Structural Design; Specia		1			
47	Planner: Urban/Regional	40	3	S10	Surveying; Platting; Mapp Studies		5			
48	Program Analyst/Program Manager	24	1	T03	Traffic & Transportation E	ingineering	7			
56	Technical/Specification Writer	50	1	T04	Topographic Surveying ar	nd Mapping	5			
57	Structural Engineer	141	6	T05	Towers (Self-Supporting & Systems)	& Guyed	3			
58	Technician/Analyst	4	1	W02	Water Resources; Hydrole Water	ogy; Ground	1			
60	Transportation Engineer	167	24	W03	Water Supply; Treatment	and Distribution	1			
62	Water Resources Engineer	118	5							
	Water/Wastewater Engineer	103	3							
	Other Employees	490	4							
	Total	2284	123							
REVENUE	S OF FIRMS FOR LAST 3 YEARS 1. L	OFESSIONAL SEI ess than \$100,000 100,000 to less th	)	6. \$2 mil	UMBER lion to less than \$5 million lion to less than \$10 million					
a. Federal	Work 1 3.\$	250,000 to less th	an \$500,000	8. \$10 m	illion to less than \$25 million					
b. Non-Fee		500,000 to less th			illion to less than \$50 million					
c. Total W	/ork 8	1 million to less th	αιι φ∠ ΠΙΙΙΙΟΠ	i U. \$50 ľ	nillion or greater					
	1	12. AUTHO	<b>DRIZED RE</b> oing is a st	-						
a. SIGNATUR						b. DATE	2			
c. NAME AN	onal C. Sto.sa. V	•				April 18, 202	۷			
	E. Stone, Jr., Director/Executive V	ice Presider	nt							
1		COMPANY CONFIDE	INTIAL AND PROPE	RIETARY: Use of	or disclosure of data contained on this sheet is	s subject to restriction on the tit	le page of this proposal.			

# **SECTION 2:** Firm Licenses




# FIRM LICENSES

## **State Licenses**



Dewberry



Bewberry


Please be advised that as of February 2021, the Florida Board of Professional Engineers (FBPE) does not require companies to renew their engineering licensure and therefore no longer have printable licenses nor applicable expiration dates, only a requirement that they be currently listed on the Board's registry. Dewberry Engineers Inc. is up-to-date on professional registration to the board, which can be confirmed with a Florida Department of Business & Professional Regulation (DBPR) licensee search.


		DBPR ONLINE SERVICES
- Lug On		Home
Search for a Licenson Apply for a License View Application Status Find Exam Information	Licensee Details	
ile a Complaint B&T Delinquent	Licensee Information	
ana punduon Inviole & Activity List Search	Name: Main Address: County: License Mailing: LicenseLocation:	DEWBERRY ENGINEERS INC. (Primary Name) 8401 ARLINGTON BLVD. FAIRFAX Virginia 22031 OUT OF STATE
	License Information	
	License Type: Rank: License Number: Status: Licensure Date: Expires:	Registry Registry 8/94 Current 02/09/2001
	Special Qualifications	Qualification Effective
	Alternate Names	





## **Individual Licenses**












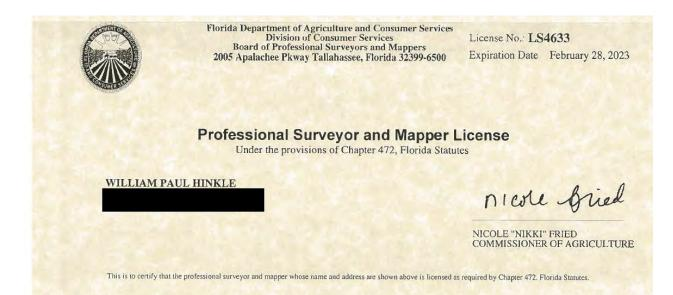
Dewberry



















# **SECTION 3:** Qualifications and Experience



# QUALIFICATIONS AND EXPERIENCE

# Ability and Adequacy of Professional Personnel

We have carefully selected our team of professionals and technical experts to match our experience and expertise with the qualifications required. Our firm has a varied array of experience, disciplines, and available resources available to provide the required services to the Cypress Bay West CDD. Our team can provide engineering design, planning management, technical, and administrative services as requested by Cypress Bay West CDD and will make a commitment to prioritize the CDD's needs.

Our District Engineer, **Rey Malavé**, **PE**, Associate Vice President at Dewberry, has 42 years of civil engineering experience for both public and private clients and has served as the project manager for numerous private commercial and residential developments across Florida. This includes Dowden West CDD in Orlando, Live Oak Lake CDD (Twin Lakes Development) in Osceola County, Cascades at Groveland CDD in Groveland; Baytree CDD in Brevard County, and the Lakewood Ranch CDDs in Sarasota and Manatee Counties.

Rey has a proven track record for meeting budgets and schedules on complex and short time frame design projects. He is known for his ability to quickly adapt to changing schedules, design parameters, and client needs. Rey's diversified background in engineering design includes all aspects of land development engineering including master drainage, stormwater management design, site grading, water and reclaim distribution, sewer collection/transmission systems, and project reviews for permitting agencies.

Serving as Assistant District Engineer is **Peter Armans, PE**. He has 12 years of experience in planning, design, rehabilitation, condition assessment, and construction management of water distribution systems, sewer conveyance systems, and stormwater management systems. He provides oversight and review for various inspection technologies and methodologies and has in-depth experience with scoping, budgeting, advertising, and negotiating construction activities and contracts.

## Why Dewberry?



District Engineer for 25+ CDDs across Florida







Comprehensive understanding of CDD's infrastructure and operational needs



300+ employees in 15 offices within Florida, including a local office in Orlando



Cohesive group of professionals integrated across service areas to leverage success for our clients



60+ years helping clients build and shape communities

Our project management and organizational structure within each key service areas demonstrates our thorough understanding of the scope of this contract and our desire to meet the objectives of the project assignments.

Our senior experienced professionals are all well versed in addressing their particular specialty area and have associates working under their direction to efficiently tackle any assignment from Cypress Bay West CDD. This organizational structure has a long history of success as a model that Dewberry has implemented across the country for similar CDDs and public agencies.

We will continue to develop and apply innovative concepts and techniques to effectively and efficiently design and manage all tasks. It is important to note that Dewberry is a full-service civil engineering firm that can meet your needs for any project – large or small. Dewberry can react quickly to your requests and provide all technical support under one roof.





FIGURE 3.1 We build strong and lasting relationships with our clients. The caliber of our people and combining unsurpassed client service with deep subject matter expertise is what sets us apart. We operate with the highest level of ethics and transparency. Our integrity—and that of our people—is second to none. Personal commitment to our clients and standing behind our work are two central tenants of our cultural statement, "Dewberry at Work." 

For more information on our project management team, we have provided resumes in our Standard Form 330 included in **Section 1: Standard Form 330** of our proposal.

#### **Certified Minority Business**

Dewberry Engineers Inc. is not a certified minority business.

#### Willingness to Meet Time and Budget Requirements

Dewberry recognizes the importance of maintaining project budgets. We have a long history of providing on-schedule services and projects that fit within the client's budget. Over 85% of our work is from repeat clients ... a testament to our ability to work within a budget and schedule.

The following proven actions will be used by our team to control the project budget:

- **Experienced Staff:** The most effective means of meeting the design budget and schedule is by using experienced staff with the knowledge, training, and equipment necessary to perform their assigned tasks. Dewberry's Project Team has these attributes.
- **Construction Budget Controls:** We are acutely aware of the volatile construction materials market and its impact on construction budgets. As such, we periodically update our cost data to ensure that the most current unit prices are being used for the construction cost estimates.
- Project Schedule: One way we keep costs in line is by developing and maintaining a schedule for each task. We build a design quality control checking date into every schedule prior to the submittal date for all project deliverables. We have found that focusing on the submittal date often results in rushed or incomplete quality control checks of the plans. Therefore, we will schedule a quality check date at least two weeks prior to the submittal date to make sure that the process is completed. This also allows our District Engineer and team to focus on the quality control date, resulting in plenty of time for the process to work and thus further committing to the project's budget.

## Dewberry

### **Past Experience and Performance**

For more than 45 years, our land development professionals have combined an unsurpassed commitment to serving Florida developers with a deep subject matter expertise in a broad spectrum of professional services. We have served as District Engineer for over 25 CDDs across Florida, varying in size from 200 acres to close to 10,000 acres. We are experienced in CDDs from the creation to the continued operations.

Our clients benefit from our local experience and presence, and our familiarity with entitlement issues, plan development and review processes, and local codes and ordinances. We offer creative and cost-effective designs that transform communities.

We provide our residential clients with a range of services that include land planning, entitlement approval, infrastructure design and permitting, surveying, stormwater modeling, environmental review and permitting, sustainable design, landscape architecture, and cost and schedule estimating. We envision and help realize

## DEWBERRY WAS NAMED ENR'S 2019 SOUTHEAST DESIGN FIRM OF THE YEAR

possibilities to enrich communities, restore built and natural environments, and manage positive change.

The following table demonstrates our CDD experience throughout Florida:

<u>CDD/Location</u>	District Engineer	Planning	Due Diligence	Civil Engineering	Roadway Design	Stormwater Design	Environmental/Permitting	Landscape Architecture	Survey	Construction Admin
Baytree CDD, Brevard County, FL										
Cascades at Groveland CDD, Groveland, FL										
Country Greens CDD (Sorrento Springs CDD), Lake County, FL										
Covington Park CDD, Hillsborough County, FL										
Deer Run CDD, Flagler County, FL										
Dowden West CDD, Orange County, FL										
East Park CDD, Orange County, FL										
Greater Lakes - Sawgrass Bay CDD, Lake Wales, FL										
Highland Meadows CDD, Polk County, FL										
Lake Emma CDD, Groveland, FL										
Lakewood Ranch CDDs 1, 2, 4, 5, 6, Manatee County, FL										
Lakewood Ranch Stewardship, Manatee County, FL										
Live Oak Lake (Twin Lakes Development) CDD, Osceola County, FL										

## 🖲 Dewberry<sup>.</sup>

<u>CDD/Location</u>	District Engineer	Planning	Due Diligence	Civil Engineering	Roadway Design	Stormwater Design	Environmental/Permitting	Landscape Architecture	Survey	Construction Admin
Montecito CDD, Brevard County, FL										
Narcoossee CDD, Orange County, FL										
On-Top-of-the-World CDDs, Marion County, FL										
Osceola Chain of Lakes, Osceola County, FL										
Reedy Creek Improvement District, Osceola County, FL										
Reunion Resort CDD, Osceola County, FL										
East 547 CDD, Polk County, FL										
Eden Hills CDD, Polk County, FL										
VillaSol CDD, Osceola County, FL										
West Villages Improvement District, Sarasota County, FL										

## **Geographic Location**

With 15 office locations and over 300 employees in Florida, we bring expertise, qualifications, and resources to clients throughout the State.

Located in our Orlando office, Rey and Peter will be responsive, make frequent visits, and be readily available for meetings, presentations, or site visits. Additionally, our project team includes local, Orlando staff members proposed for this contract, which leads all components of our assignments to be developed concurrently by a cohesive team.

By utilizing our extensive presence within Central Florida, our approach to the District's projects will combine our understanding of the various project assignments with our experience in identifying the District's needs to develop the appropriate project team for each assignment. This allows us to minimize the time needed from project request to "boots on the ground" activity.

In addition, our Project Team is supported by nationally-recognized subject matter experts and dedicated quality control staff who have the required capacity to provide the array of required services to the Cypress Bay West. This depth of organization permits us to call upon specialists and a broad base of support to satisfy diverse or manpower intensive tasks.

## **Current and Projected Workloads**

Dewberry has an excellent track record of meeting time and budget requirements on the projects we have highlighted in this response and will meet this goal with the Cypress Bay West CDD. **We are fully available for this contract!** 

Our team, supported by a strong in-house team of infrastructure design specialists, planners, surveyors, environmental scientists, ROW mappers, roadway engineers, MOT engineers, and construction inspection personnel, has the capacity to address all of the District's needs throughout the term of this contract.

Due to the capacity and availability of our proposed staff, we can commit to the District our dedicated team members for these important projects.

# Volume of Work Previously Awarded to Consultant by District

Dewberry has provided Interim engineering consulting services for Cypress Bay West CDD in addition, we have extensive working experience with numerous CDDs. As demonstrated throughout our proposal, we currently serve as the District Engineer for over 25 CDDs in Florida, which allows us to continue to provide Cypress Bay West with the unique experience, familiarity, and understanding of the type of services that will be requested.







www.dewberry.com

# **CYPRESS BAY WEST** COMMUNITY DEVELOPMENT DISTRICT



## **Cypress Bay West Community Development District**

## **Request for Qualifications – District Engineering Services**

## **Competitive Selection Criteria**

		Ability and Adequacy of	Consultant's Past	Geographic Location	Willingness to Meet Time and	Certified Minority	Recent, Current and	Volume of Work Previously Awarded	TOTAL SCORE
_		Professional Personnel	Performance		Budget Requirements	Business Enterprise	Projected Workloads	to Consultant by District	
	weight factor	25	25	20	15	5	5	5	100
	NAME OF RESPONDENT								
1	Dewberry Engineers, Inc.								

Board Member's Signature

Date

# **CYPRESS BAY WEST** COMMUNITY DEVELOPMENT DISTRICT



A Daily Publication By:



#### CYPRESS BAY WEST CDD 2300 GLADES RD STE 410W

BOCA RATON, FL, 33431

#### STATE OF WISCONSIN COUNTY OF BROWN:

Before the undersigned authority personally appeared said legal clerk, who on oath says that he or she is a Legal Advertising Representative of the <u>FLORIDA TODAY</u>, a daily newspaper published in Brevard County, Florida that the attached copy of advertisement, being a Legal Ad in the matter of

#### **Bids and Proposals**

as published in <u>FLORIDA TODAY</u> in the issue(s) dated: or by publication on the newspaper's website, if authorized, on

#### 05/25/2022

Affiant further says that the said <u>FLORIDA TODAY</u> is a newspaper in said Brevard County, Florida and that the said newspaper has heretofore been continuously published in said Brevard County, Florida each day and has been entered as periodicals matter at the post office in **MELBOURNE** in said Brevard County, Florida, for a period of one year next preceding the first publication of the attached copy of advertisement; and affiant further says that he or she has never paid nor promised any person, firm or coporation any discount, rebate, commission or refund for the purpose of securing this advertisement for publication in the said newspaper.

Sworn to and Subscribed before me this 25th of May 2022, by legal clerk who is personally known to me

Affiant

Notary State of Wisconsin County of Brown

1-7-25

My commission expires Publication Cost: \$199.45 Ad No: 0005271793 Customer No: BRE-0000001387 This is not an invoice

# of Affidavits1

#### KATHLEEN ALLEN Notary Public State of Wisconsin

AD#5271793 05/26/2022 CYPRESS BAY WEST COMMUNITY DE-VELOPMENT DISTRICT REQUEST FOR PROPOSALS FOR ANNUAL AUDIT SERVICES

ADDIT SERVICES The Cypress Bay West Community Development District hereby requests proposals for annual financial auditing services. The proposal must provide for the auditing of the District's financial records for the fiscal year ending September 30, 2022, with an option for additional annual renewals, subject to mutual agreement by both parties. The District is a local unit of special-purpose government created under Chapter 100, Florida Statutes, for the purpose of financing, constructing, and maintaining public infrastructure. The District is located in Brevard County, Florida. The final contract will require that, among other things, the audit for the fiscal year ending September 30, 2022, be completed no later than June 30, 2023.

The auditing entity submitting a proposal must be duly licensed under Chapter 473, Florida Statutes, and be qualified to conduct audits in accordance with "Government Auditing Standards," as adopted by the Florida Bord of Accountancy. Audits shall be conducted in accordance with Florida Law and particularly Section 218.39, *Florida Statutes*, and the rules of the Florida Auditor General.

Proposal packages, which include evaluation criteria and instructions to proposers, are available from the District Manager at the address and telephone number listed below.

Proposers must provide one (1) electronic copy and one (1) unbound copy of their proposal to the offices of the District Manager, located at 2300 Glades Road, Suite 410W, Boca Raton, Florida 33431, ph: (877) 276-0889 ("District Manager"), in an envelope marked on the outside "Auditing Services (Cypress Bay West Community Development District." Proposals must be received by 12:00 pm, on June 10, 2022, at the office of the District Manager. Please direct all guestions regarding this Notice to the District Manager.

District Manager

# **CYPRESS BAY WEST** COMMUNITY DEVELOPMENT DISTRICT



## CYPRESS BAY WEST COMMUNITY DEVELOPMENT DISTRICT REQUEST FOR PROPOSALS FOR ANNUAL AUDIT SERVICES

The Cypress Bay West Community Development District hereby requests proposals for annual financial auditing services. The proposal must provide for the auditing of the District's financial records for the fiscal year ending September 30, 2022, with an option for additional annual renewals, subject to mutual agreement by both parties. The District is a local unit of special-purpose government created under Chapter 190, *Florida Statutes*, for the purpose of financing, constructing, and maintaining public infrastructure. The District is located in Brevard County, Florida. The final contract will require that, among other things, the audit for the fiscal year ending September 30, 2022, be completed no later than June 30, 2023.

The auditing entity submitting a proposal must be duly licensed under Chapter 473, *Florida Statutes*, and be qualified to conduct audits in accordance with "Government Auditing Standards," as adopted by the Florida Board of Accountancy. Audits shall be conducted in accordance with Florida Law and particularly Section 218.39, *Florida Statutes*, and the rules of the Florida Auditor General.

Proposal packages, which include evaluation criteria and instructions to proposers, are available from the District Manager at the address and telephone number listed below.

Proposers must provide one (1) electronic copy and one (1) unbound copy of their proposal to the offices of the District Manager, located at 2300 Glades Road, Suite 410W, Boca Raton, Florida 33431, ph: (877) 276-0889 ("District Manager"), in an envelope marked on the outside "Auditing Services, Cypress Bay West Community Development District." Proposals must be received by 12:00 p.m., on June 10, 2022, at the office of the District Manager. Please direct all questions regarding this Notice to the District Manager.

**District Manager** 

#### CYPRESS BAY WEST COMMUNITY DEVELOPMENT DISTRICT

#### **REQUEST FOR PROPOSALS**

### District Auditing Services for Fiscal Year 2022 Brevard County, Florida

#### INSTRUCTIONS TO PROPOSERS

**SECTION 1. DUE DATE.** Sealed proposals must be received no later than **June 10**, **2022** at 12:00 p.m., at the offices of District Manager, located at Wrathell, Hunt and Associates, LLC, 2300 Glades Road, Suite 410W, Boca Raton, Florida 33431. Proposals will be publicly opened at that time.

**SECTION 2. FAMILIARITY WITH THE LAW.** By submitting a proposal, the Proposer is assumed to be familiar with all federal, state, and local laws, ordinances, rules and regulations that in any manner affect the work. Ignorance on the part of the Proposer will in no way relieve it from responsibility to perform the work covered by the proposal in compliance with all such laws, ordinances and regulations.

**SECTION 3. QUALIFICATIONS OF PROPOSER.** The contract, if awarded, will only be awarded to a responsible Proposer who is qualified by experience and licensing to do the work specified herein. The Proposer shall submit with its proposal satisfactory evidence of experience in similar work and show that it is fully prepared to complete the work to the satisfaction of the District.

**SECTION 4. SUBMISSION OF ONLY ONE PROPOSAL.** Proposers shall be disqualified and their proposals rejected if the District has reason to believe that collusion may exist among the Proposers, the Proposer has defaulted on any previous contract or is in arrears on any previous or existing contract, or for failure to demonstrate proper licensure and business organization.

**SECTION 5. SUBMISSION OF PROPOSAL.** Submit (1) of the Proposal Documents, and other requested attachments at the time and place indicated herein, which shall be enclosed in an opaque sealed envelope, marked with the title "Auditing Services – Cypress Bay West Community Development District" on the face of it. **Please include pricing for each additional bond issuance.** 

**SECTION 6. MODIFICATION AND WITHDRAWAL.** Proposals may be modified or withdrawn by an appropriate document duly executed and delivered to the place where proposals are to be submitted at any time prior to the time and date the proposals are due. No proposal may be withdrawn after opening for a period of ninety (90) days.

**SECTION 7. PROPOSAL DOCUMENTS.** The proposal documents shall consist of the notice announcing the request for proposals, these instructions, the Evaluation Criteria Sheet and a proposal with all required documentation pursuant to Section 12 of these instructions ("**Proposal Documents**").

**SECTION 8. PROPOSAL.** In making its proposal, each Proposer represents that it has read and understands the Proposal Documents and that the proposal is made in accordance therewith.

**SECTION 9. BASIS OF AWARD/RIGHT TO REJECT.** The District reserves the right to reject any and all proposals, make modifications to the work, and waive any informalities or irregularities in proposals as it is deemed in the best interests of the District.

**SECTION 10. CONTRACT AWARD.** Within fourteen (14) days of receipt of the Notice of Award from the District, the Proposer shall enter into and execute a Contract (engagement letter) with the District.

**SECTION 11.** LIMITATION OF LIABILITY. Nothing herein shall be construed as or constitute a waiver of the District's limited waiver of liability contained in Section 768.28, *Florida Statutes*, or any other statute or law.

**SECTION 12. MISCELLANEOUS.** All proposals shall include the following information in addition to any other requirements of the proposal documents.

- A. List the position or title of all personnel to perform work on the District audit. Include resumes for each person listed; list years of experience in present position for each party listed and years of related experience.
- B. Describe proposed staffing levels, including resumes with applicable certifications.
- C. Three references from projects of similar size and scope. The Proposer should include information relating to the work it conducted for each reference as well as a name, address and phone number of a contact person.
- D. The lump sum cost of the provision of the services under the proposal, plus the lump sum cost of four (4) annual renewals.

**SECTION 13. PROTESTS.** In accordance with the District's Rules of Procedure, any protest regarding the Proposal Documents, must be filed in writing, at the offices of the District Manager, within seventy-two (72) calendar hours (excluding Saturday, Sunday, and state holidays) after the receipt of the Proposal Documents. The formal protest setting forth with particularity the facts and law upon which the protest is based shall be

filed within seven (7) calendar days (including Saturday, Sunday, and state holidays) after the initial notice of protest was filed. Failure to timely file a notice of protest or failure to timely file a formal written protest shall constitute a waiver of any right to object or protest with respect to the aforesaid Proposal Documents.

**SECTION 14. EVALUATION OF PROPOSALS.** The criteria to be used in the evaluation of proposals are presented in the Evaluation Criteria Sheet, contained within the Proposal Documents.

### CYPRESS BAY WEST COMMUNITY DEVELOPMENT DISTRICT AUDITOR SELECTION **EVALUATION CRITERIA**

#### 1. Ability of Personnel.

(E.g., geographic location of the firm's headquarters or permanent office in relation to the project; capabilities and experience of key personnel; present ability to manage this project; evaluation of existing work load; proposed staffing levels, etc.)

#### 2. Proposer's Experience. (20 Points)

(E.g. past record and experience of the Proposer in similar projects; volume of work previously performed by the firm; past performance for other or current Community Development District(s) in other contracts; character, integrity, reputation of Proposer, etc.)

#### 3. Understanding of Scope of Work. (20 Points)

Extent to which the proposal demonstrates an understanding of the District's needs for the services requested.

#### 4. (20 Points) Ability to Furnish the Required Services.

Extent to which the proposal demonstrates the adequacy of Proposer's financial resources and stability as a business entity necessary to complete the services required.

Points will be awarded based upon the lowest total proposal for rendering the services and the reasonableness of the proposal.

\*\*\*Alternatively, the Board may choose to evaluate firms without considering price, in which case the remaining categories would be assigned 25 points each.

#### Total

5.

Price.

## (20 Points)

(20 Points)\*\*\*

(100 Points)

# **CYPRESS BAY WEST** COMMUNITY DEVELOPMENT DISTRICT



## CYPRESS BAY WEST COMMUNITY DEVELOPMENT DISTRICT

**PROPOSAL FOR AUDIT SERVICES** 

**PROPOSED BY:** 

Berger, Toombs, Elam, Gaines & Frank

CERTIFIED PUBLIC ACCOUNTANTS, PL

600 Citrus Avenue, Suite 200 Fort Pierce, Florida 34950 (772) 461-6120

# **CONTACT PERSON:**

J. W. Gaines, CPA, Director

DATE OF PROPOSAL:

June 10, 2022

# TABLE OF CONTENTS

DESCRIPTION OF SECTION	<u>PAGE</u>
A. Letter of Transmittal	1-2
B. Profile of the Proposer	
Description and History of Audit Firm	3
Professional Staff Resources	4-5
Ability to Furnish the Required Services	5
Arbitrage Rebate Services	6
A. Governmental Auditing Experience	7-16
B. Fee Schedule	17
C. Scope of Work to be Performed	17
D. Resumes	18-35
E. Peer Review Letter	36
Instructions to Proposers	37-38
Evaluation Criteria	39



Certified Public Accountants PL

600 Citrus Avenue Suite 200 Fort Pierce, Florida 34950

772/461-6120 // 461-1155 FAX: 772/468-9278

June 10, 2022

Cypress Bay West Community Development District Wrathell Hunt & Associates, LLC 2300 Glades Road, Suite 410W Boca Raton, FL 33431

Dear District Manager:

Thank you very much for the opportunity to present our professional credentials to provide audit services for Cypress Bay West Community Development District.

Berger, Toombs, Elam, Gaines & Frank, Certified Public Accountants, PL has assembled a team of governmental and nonprofit specialists second to none to serve our clients. Our firm has the necessary qualifications and experience to serve as the independent auditors for Cypress Bay West Community Development District. We will provide you with top quality, responsive service.

#### Experience

Berger, Toombs, Elam, Gaines & Frank, Certified Public Accountants, PL is a recognized leader in providing services to governmental and nonprofit agencies throughout Florida. We have been the independent auditors for a number of local governmental agencies and through our experience in performing their audits, we have been able to increase our audit efficiency and; therefore, reduce costs. We have continually passed this cost savings on to our clients and will continue to do so in the future. As a result of our experience and expertise, we have developed an effective and efficient audit approach designed to meet or exceed the performance specifications in accordance with auditing standards generally accepted in the United States of America, the standards applicable to financial audits contained in Government Auditing Standards, issued by the Comptroller General of the United States, and the standards for financial and compliance audits. We will conduct the audit in accordance with auditing standards generally accepted in the United States of America; "Government Auditing Standards" issued by the Comptroller General of the United States; the provisions of the Single Audit Act, Subpart F of Title 2 US Code of Federal Regulations (CFR) Part 200, Uniform Administrative Requirements, Cost Principles, and Audit Requirements for Federal Awards, with minimal disruption to your operations. Our firm has frequent technical updates to keep our personnel informed and up-to-date on all changes that are occurring within the industry.



Cypress Bay West Community Development District June 10, 2022

Our firm is a member of the Government Audit Quality Center, an organization dedicated to improving government audit quality. We also utilize the audit program software of a nationally recognized CPA firm to assure us that we are up to date with all auditing standards and to assist us maintain maximum audit efficiencies.

To facilitate your evaluation of our qualifications and experience, we have arranged this proposal to include a resume of our firm, including our available staff, our extensive prior governmental and nonprofit auditing experience and clients to be contacted.

You need a firm that will provide an efficient, cost-effective, high-quality audit within critical time constraints. You need a firm with the prerequisite governmental and nonprofit experience to perform your audit according to stringent legal and regulatory requirements, a firm that understands the complex nature of community development districts and their unique compliance requirements. You need a firm with recognized governmental and nonprofit specialists within the finance and governmental communities. And, certainly, you need a firm that will provide you with valuable feedback to enhance your current and future operations. Berger, Toombs, Elam, Gaines & Frank, Certified Public Accountants, PL is that firm. J. W. Gaines is the person authorized to make representations for the firm.

Thank you again for the opportunity to submit this proposal to Cypress Bay West Community Development District.

Very truly yours,

Berger, Toombs, Elam, Gaines & Frank Certified Public Accountants PL Fort Pierce, Florida

#### PROFILE OF THE PROPOSER

#### **Description and History of Audit Firm**

**Berger, Toombs, Elam, Gaines & Frank, Certified Public Accountants, PL** is a Treasure Coast public accounting firm, which qualifies as a small business firm, as established by the Small Business Administration (13 CFR 121.38), with offices in Fort Pierce and Stuart. We are a member of the Florida Institute of Certified Public Accountants and the American Institute of Certified Public Accountants. The firm was formed from the merger of Edwards, Berger, Harris & Company (originated in 1972) and McAlpin, Curtis & Associates (originated in 1949). J. W. Gaines and Associates (originated in 1979) merged with the firm in 2004. Our tremendous growth rate experienced over the last 69 years is directly attributable to the firm's unrelenting dedication to providing the highest quality, responsive professional services attainable to its clients.

We are a member of the Private Companies Practice Section (PCPS) of the American Institute of Certified Public Accountants (AICPA) to assure we meet the highest standards. Membership in this practice section requires that our firm meet more stringent standards than standard AICPA membership. These rigorous requirements include the requirement of a triennial peer review of our firm's auditing and accounting practice and annual Continuing Professional Education (CPE) for all accounting staff (whether CPA or non-CPA). For standard AICPA membership, only a quality review is required and only CPAs must meet CPE requirements.

We are also a member of the Government Audit Quality Center ("the Center") of the American Institute of Certified Public Accountants to assure the quality of our government audits. Membership in the Center, which is voluntary, requires our firm to comply with additional standards to promote the quality of government audits.

We have been extensively involved in serving local government entities with professional accounting, auditing and consulting services throughout the entire 69 year history of our firm. Our substantial experience over the years makes us uniquely qualified to provide accounting, auditing, and consulting services to these clients. We are a recognized leader in providing services to governmental and nonprofit agencies on the Treasure Coast and in Central and South Florida, with extensive experience in auditing community development districts and water control districts. We were the independent auditors of the City of Fort Pierce for over 37 years and currently, we are the independent auditors for St. Lucie County since 2002, and for 34 of the 38 years that the county has been audited by CPA firms. Additionally, we have performed audits of the City of Stuart, the City of Vero Beach, Indian River County and Martin County. We also presently audit over 75 Community Development Districts throughout Florida.

Our firm was founded on the belief that we are better able to respond to our clients needs through education, experience, independence, quality control, and personal service. Our firm's commitment to quality is reflected in our endeavor of professional excellence via continuing education, the use of the latest computer technology, professional membership in PCPS and peer review.

We believe our approach to audit engagements, intelligence and innovation teamed with sound professional judgment enables us to explore new concepts while remaining sensitive to the fundamental need for practical solutions. We take pride in giving you the assurance that the personal assistance you receive comes from years of advanced training, technical experience and financial acumen.

## Professional Staff Resources

**Berger, Toombs, Elam, Gaines & Frank, Certified Public Accountants, PL** has a total of 27 professional and administrative staff (including 12 professional staff with extensive experience servicing government entities). The work will be performed out of our Fort Pierce office with a proposed staff of one senior accountant and one or two staff accountants supervised by an audit manager and audit partner. With the exception of the directors of the firm's offices, the professional staff is not specifically assigned to any of our individual offices. The professional and administrative staff resources available to you through Berger, Toombs, Elam, Gaines & Frank, Certified Public Accountants, PL are as follows:

<u>Total</u>
5
1
1
3
7
1
6
4
28

Following is a brief description of each employee classification:

**Staff Accountant –** Staff accountants work directly under the constant supervision of the auditor-in-charge and, are responsible for the various testing of documents, account analysis and any other duties as his/her supervisor believes appropriate. Minimum qualification for a staff accountant is graduation from an accredited university or college with a degree in accounting or equivalent.

**Senior Accountant** – A senior accountant must possess all the qualifications of the staff accountant, in addition to being able to draft the necessary reports and financial statements, and supervise other staff accountants when necessary.

**Managers** – A manager must possess the qualifications of the senior accountant, plus be able to work without extensive supervision from the auditor-in-charge. The manager should be able to draft audit reports from start to finish and to supervise the audit team, if necessary.

**Principal** – A principal is a partner/director in training. He has been a manager for several years and possesses the technical skills to act as the auditor–in-charge. A principal has no financial interest in the firm.

**Partner/Director** – The director has extensive governmental auditing experience and acts as the auditor-in-charge. Directors have a financial interest in the firm.

## Professional Staff Resources (Continued)

**Independence** – Independence of the public accounting firm, with respect to the audit client, is the foundation from which the public gains its trust in the opinion issued by the public accounting firm at the end of the audit process. This independence must be in appearance as well as in fact. The public must perceive that the accounting firm is independent of the audit entity to ensure that nothing would compromise the opinion issued by the public accounting firm. **Berger, Toombs, Elam, Gaines & Frank, Certified Public Accountants, PL** is independent of Cypress Bay West Community Development District, including its elected officials and related parties, at the date of this proposal, as defined by the following rules, regulations, and standards:

AuSection 220 – Statements on Auditing Standards issued by the American Institute of Certified Public Accountants;

ET Sections 101 and 102 – Code of Professional Conduct of the American Institute of Certified Public Accountants;

Chapter 21A-1, Florida Administrative Code;

Section 473.315, Florida Statutes; and,

Government Auditing Standards, issued by the Comptroller General of the United States.

On an annual basis, all members of the firm are required to confirm, in writing, that they have no personal or financial relationships or holding that would impair their independence with regard to the firm's clients.

Independence is a hallmark of our profession. We encourage our staff to use professional judgment in situations where our independence could be impaired or the perception of a conflict of interest might exist. In the governmental sector, public perception is as important as professional standards. Therefore, the utmost care must be exercised by independent auditors in the performance of their duties.

#### Ability to Furnish the Required Services

As previously noted in the Profile of the Proposer section of this document, our firm has been in existence for over 69 years. We have provided audit services to some clients for over 30 years continually. Our firm is insured against physical loss through commercial insurance and we also carry liability insurance. The majority of our audit documentation is stored electronically, both on our office network and on each employee laptop or computer assigned to each specific job. Our office computer network is backed up on tape, so in the event of a total equipment loss, we can restore all data as soon as replacement equipment is acquired. In addition, our field laptop computers carry the same data and can be used in the event of emergency with virtually no delay in completing the required services.

#### ADDITIONAL SERVICES PROVIDED

#### Arbitrage Rebate Services

**Berger, Toombs, Elam, Gaines & Frank, Certified Public Accountants, PL** also provides arbitrage rebate compliance and related services to governmental issuers. The Tax Reform Act of 1986 requires issuers of most tax-exempt obligations to pay (i.e., "rebate") to the United States government any arbitrage profits. Arbitrage profits are earnings on the investment of bond proceeds and certain other monies in excess of what would have been earned had such monies been invested at a yield equal to the yield on the bonds.

Federal tax law requires that interim rebate calculations and payments are due at the end of every fifth bond year. Final payment is required upon redemption of the bonds. More frequent calculations may be deemed advisable by an issuer's auditor, trustee or bond counsel or to assure that accurate and current records are available. These more frequent requirements are usually contained in the Arbitrage or Rebate Certificate with respect to the bonds.

Our firm performs a comprehensive rebate analysis and includes the following:

- Verifying that the issue is subject to rebate;
- Calculating the bond yield;
- Identifying, and separately accounting for, all "Gross Proceeds" (as that term is defined in the Code) of the bond issue, including those requiring analysis due to "transferred proceeds" and/or "commingled funds" circumstances;
- Determining what general and/or elective options are available to Gross proceeds of the issue;
- Calculating the issue's excess investment earning (rebate liability), if any;
- Delivering appropriate documentation to support all calculations;
- Providing an executive summary identifying the methodology employed, major assumptions, conclusions, and any other recommendations for changes in recordkeeping and investment policies;
- Assisting as necessary in the event of an Internal Revenue Service inquiry; and,
- Consulting with issue staff, as necessary, regarding arbitrage related matters.

# **GOVERNMENTAL AUDITING EXPERIENCE**

**Berger, Toombs, Elam, Gaines & Frank, Certified Public Accountants, PL** has been practicing public accounting in Florida for 69 years. Our success over the years has been the result of a strong commitment to providing personalized quality service to our clients.

The current members of our firm have performed audits of over 900 community development districts, and over 1,800 audits of municipalities, counties and other governmental entities such as the City of Fort Pierce and St. Lucie County.

Our firm provides a variety of accounting, auditing, tax litigation support, and consulting services. Some of the professional accounting, auditing and management consulting services that are provided by our firm are listed below:

- Performance of annual financial and compliance audits, including Single Audits of state and federal financial assistance programs, under the provisions of the Single Audit Act, Subpart F of Title 2 U.S. Code of Federal Regulations (CFR) Part 200, Uniform Administrative Requirements, Cost Principles, and Audit Requirements for Federal Awards (Uniform Guidance), with minimal disruptions to your operations;
- Performance of special compliance audits to ascertain compliance with the applicable local, state and federal laws and regulations;
- Issuance of comfort letters and consent letters in conjunction with the issuance of taxexempt debt obligations, including compiling financial data and interim period financial statement reviews;
- Calculation of estimated and actual federal arbitrage rebates;
- Assistance in compiling historical financial data for first-time and supplemental submissions for GFOA Certificate of Achievement for Excellence in Financial Reporting;
- Preparation of indirect cost allocation systems in accordance with Federal and State regulatory requirements;
- Providing human resource and employee benefit consulting;
- Performance of automation feasibility studies and disaster recovery plans;
- Performance feasibility studies concerning major fixed asset acquisitions and utility plant expansion plans (including electric, water, pollution control, and sanitation utilities); and
- Assistance in litigation, including testimony in civil and criminal court.
- Assist clients who utilize QuickBooks software with their software needs. Our Certified QuickBooks Advisor has undergone extensive training through QuickBooks and has passed several exams to attain this Certification.

#### **Continuing Professional Education**

All members of the governmental audit staff of our firm, and audit team members assigned to this engagement, are in compliance with the Continuing Professional Education (CPE) requirements set forth in Government Auditing Standards issued by the Comptroller General of the United States. In addition, our firm is in compliance with the applicable provisions of the Florida Statutes that require CPA's to have met certain CPE requirements prior to proposing on governmental audit engagements.

The audit team has extensive experience in performing governmental audits and is exposed to intensive and continuing concentration on these types of audits. Due to the total number of governmental audits our team performs, each member of our governmental staff must understand and be able to perform several types of governmental audits. It is our objective to provide each professional employee fifty hours or more of comprehensive continuing professional education each year. This is accomplished through attending seminars throughout Florida and is reinforced through in-house training.

Our firm has made a steadfast commitment to professional education. Our active attendance and participation in continuing professional education is a major part of our objective to obtain the most recent knowledge on issues which are of importance to our clients. We are growing on the reputation for work that our firm is providing today.

#### Quality Control Program

Quality control requires continuing commitment to professional excellence. Berger, Toombs, Elam, Gaines & Frank, Certified Public Accountants, PL is formally dedicated to that commitment.

To ensure maintaining the standards of working excellence required by our firm, we joined the Private Companies Practice Section (PCPS) of the American Institute of Certified Public Accountants (AICPA). To be a participating member firm of this practice section, a firm must obtain an independent Peer Review of its quality control policies and procedures to ascertain the firm's compliance with existing auditing standards on the applicable engagements.

The scope of the Peer Review is comprehensive in that it specifically reviews the following quality control policies and procedures of the participating firm:

- Professional, economic, and administrative independence;
- Assignment of professional personnel to engagements;
- Consultation on technical matters;
- Supervision of engagement personnel;
- Hiring and employment of personnel;
- Professional development;
- Advancement;
- Acceptance and continuation of clients; and,
- Inspection and review system.

We believe that our commitment to the program is rewarding not only to our firm, but primarily to our clients.

The external independent Peer Review of the elements of our quality control policies and procedures performed by an independent certified public accountant, approved by the PCPS of the AICPA, provides you with the assurance that we continue to conform to standards of the profession in the conduct of our accounting and auditing practice.

Our firm is also a member of Governmental Audit Quality Center (GAQC), a voluntary membership center for CPA firms that perform governmental audits. This center promotes the quality of governmental audits.

Our firm has completed successive Peer Reviews. These reviews included a representative sample of our firm's local governmental auditing engagements. As a result of these reviews, our firm obtained an unqualified opinion on our quality control program and work procedures. On page 31 is a copy of our most recent Peer Review report. It should be noted that we received a pass rating.

Our firm has never had any disciplinary actions by state regulatory bodies or professional organizations.

As our firm performs approximately one hundred audits each year that are reviewed by federal, state or local entities, we are constantly dealing with questions from these entities about our audits. We are pleased to say that any questions that have been raised were minor issues and were easily resolved without re-issuing any reports.

#### Certificate of Achievement for Excellence in Financial Reporting (CAFR)

We are proud and honored to have been involved with the City of Fort Pierce and the Fort Pierce Utilities Authority when they received their first Certificates of Achievement for Excellence in Financial Reporting for the fiscal years ended September 30, 1988 and 1994, respectively. We were also instrumental in the City of Stuart receiving the award, in our first year of performing their audit, for the year ended September 30, 1999.

We also assisted St. Lucie County, Florida for the year ended September 30, 2003, in preparing their first Comprehensive Annual Financial Report, and St. Lucie County has received their Certificate of Achievement for Excellence in Financial Reporting every year since.

As continued commitment to insuring that we are providing the highest level of experience, we have had at least one employee of our firm serve on the GFOA – Special Review Committee since the mid-1980s. This committee is made up of selective Certified Public Accountants throughout the United States who have demonstrated their high level of knowledge and expertise in governmental accounting. Each committee member attends a special review meeting at the Annual GFOA Conference. At this meeting, the committee reports on the Certificate of Achievement Program's most recent results, future goals, and common reporting deficiencies.

We feel that our previous experience in assisting the City of Fort Pierce, the Fort Pierce Utilities Authority and St. Lucie County obtain their first CAFRs, and the City of Stuart in continuing to receive a CAFR and our firm's continued involvement with the GFOA, and the CAFR review committee make us a valued asset for any client in the field of governmental financial reporting.

#### **References**

Terracina Community Development District Jeff Walker, Special District Services (561) 630-4922

The Reserve Community Development District

Darrin Mossing, Governmental Management Services LLC (407) 841-5524 Gateway Community Development District Stephen Bloom, Severn Trent Management (954) 753-5841

Port of the Islands Community Development District Cal Teague, Premier District Management

(239) 690-7100 ext 101

In addition to the above, we have the following additional governmental audit experience:

#### **Community Development Districts**

Aberdeen Community Development District

Alta Lakes Community Development District

Amelia Concourse Community Development District

Amelia Walk Communnity Development District

Aqua One Community Development District

Arborwood Community Development District

Arlington Ridge Community Development District

Bartram Springs Community Development District

Baytree Community Development District Beacon Lakes Community Development District

Beaumont Community Development District

Bella Collina Community Development District

Bonnet Creek Community Development District

Buckeye Park Community Development District

Candler Hills East Community Development District

Cedar Hammock Community Development District

Central Lake Community Development District

Channing Park Community Development District

Cheval West Community Development District

Coconut Cay Community Development District

Colonial Country Club Community Development District

Connerton West Community Development District

Copperstone Community Development District

Creekside @ Twin Creeks Community Development District

Deer Run Community Development District

Dowden West Community Development District

DP1 Community Development District

Eagle Point Community Development District

East Nassau Stewardship District

Eastlake Oaks Community Development District

Easton Park Community Development District

Estancia @ Wiregrass Community Development District Evergreen Community Development District

Forest Brooke Community Development District

Gateway Services Community Development District

Gramercy Farms Community Development District

Greenway Improvement District

Greyhawk Landing Community Development District

Griffin Lakes Community Development District

Habitat Community Development District

Harbor Bay Community Development District

Harbourage at Braden River Community Development District

Harmony Community Development District

Harmony West Community Development District

Harrison Ranch Community Development District

Hawkstone Community Development District

Heritage Harbor Community Development District

Heritage Isles Community Development District

Heritage Lake Park Community Development District

Heritage Landing Community Development District

Heritage Palms Community Development District

Heron Isles Community Development District

Heron Isles Community Development District

Highland Meadows II Community Development District

Julington Creek Community Development District

Laguna Lakes Community Development District

Lake Bernadette Community Development District

Lakeside Plantation Community Development District

Landings at Miami Community Development District

Legends Bay Community Development District

Lexington Oaks Community Development District

Live Oak No. 2 Community Development District Madeira Community Development District

Marhsall Creek Community Development District

Meadow Pointe IV Community Development District

Meadow View at Twin Creek Community Development District

Mediterra North Community Development District

Midtown Miami Community Development District

Mira Lago West Community Development District

Montecito Community Development District

Narcoossee Community Development District

Naturewalk Community Development District

New Port Tampa Bay Community Development District

Overoaks Community Development District

Panther Trace II Community Development District

Paseo Community Development District

Pine Ridge Plantation Community Development District

Piney Z Community Development District

Poinciana Community Development District

Poinciana West Community Development District

Port of the Islands Community Development District

Portofino Isles Community Development District

Quarry Community Development District

Renaissance Commons Community Development District

Reserve Community Development District

Reserve #2 Community Development District

River Glen Community Development District

River Hall Community Development District

River Place on the St. Lucie Community Development District

Rivers Edge Community Development District

Riverwood Community Development District

Riverwood Estates Community Development District

Rolling Hills Community Development District

Rolling Oaks Community Development District Sampson Creek Community Development District

San Simeon Community Development District

Six Mile Creek Community Development District

South Village Community Development District

Southern Hills Plantation I Community Development District

Southern Hills Plantation III Community Development District

South Fork Community Development District

St. John's Forest Community Development District

Stoneybrook South Community Development District

Stoneybrook South at ChampionsGate Community Development District

Stoneybrook West Community Development District

Tern Bay Community Development District

Terracina Community Development District

Tison's Landing Community Development District

TPOST Community Development District

Triple Creek Community Development District

TSR Community Development District

Turnbull Creek Community Development District

Twin Creeks North Community Development District

Urban Orlando Community Development District

Verano #2 Community Development District

Viera East Community Development District

VillaMar Community Development District Vizcaya in Kendall Development District

Waterset North Community Development District

Westside Community Development District

WildBlue Community Development District

Willow Creek Community Development District

Willow Hammock Community Development District

Winston Trails Community Development District

Zephyr Ridge Community Development District

#### Other Governmental Organizations

City of Westlake

Florida Inland Navigation District

Fort Pierce Farms Water Control District

Indian River Regional Crime Laboratory, District 19, Florida Office of the Medical Examiner, District 19

Rupert J. Smith Law Library of St. Lucie County

St. Lucie Education Foundation

Seminole Improvement District

Troup Indiantown Water Control District

# Viera Stewardship District

#### Current or Recent Single Audits,

St. Lucie County, Florida Early Learning Coalition, Inc. Treasure Coast Food Bank, Inc.

Members of our audit team have acquired extensive experience from performing or participating in over 1,800 audits of governments, independent special taxing districts, school boards, and other agencies that receive public money and utilize fund accounting.

Much of our firm's auditing experience is with compliance auditing, which is required for publicly financed agencies. In this type of audit, we do a financial examination and also confirm compliance with various statutory and regulatory guidelines.

Following is a summary of our other experience, including Auditor General experience, as it pertains to other governmental and fund accounting audits.

#### <u>Counties</u>

(Includes elected constitutional officers, utilities and dependent taxing districts)

Indian River Martin Okeechobee Palm Beach

**Municipalities** 

City of Port St. Lucie City of Vero Beach Town of Orchid

#### Special Districts

Bannon Lakes Community Development District Boggy Creek Community Development District Capron Trail Community Development District **Celebration Pointe Community Development District Coquina Water Control District** Diamond Hill Community Development District Dovera Community Development District Durbin Crossing Community Development District Golden Lakes Community Development District Lakewood Ranch Community Development District Martin Soil and Water Conservation District Meadow Pointe III Community Development District Myrtle Creek Community Development District St. Lucie County – Fort Pierce Fire District The Crossings at Fleming Island St. Lucie West Services District Indian River County Mosquito Control District St. John's Water Control District Westchase and Westchase East Community Development Districts Pier Park Community Development District Verandahs Community Development District Magnolia Park Community Development District

#### Schools and Colleges

Federal Student Aid Programs – Indian River Community College Indian River Community College Okeechobee County District School Board St. Lucie County District School Board

#### State and County Agencies

Central Florida Foreign-Trade Zone, Inc. (a nonprofit organization affiliated with the St. Lucie County Board of County Commissioners)
Florida School for Boys at Okeechobee
Indian River Community College Crime Laboratory
Indian River Correctional Institution

#### FEE SCHEDULE

We propose the fee for our audit services described below to be \$3,150 for the year ended September 30, 2022, with an option for additional renewals if agreed upon by both parties. Our fee for the year ended September 30, 2022 with bond issuances will be \$4,025. The fee is contingent upon the financial records and accounting systems of Cypress Bay West Community Development District being "audit ready" and the financial activity for the District is not materially increased. If we discover that additional preparation work or subsidiary schedules are needed, we will consult with your authorized representative. We can assist with this additional work at our standard rates should you desire.

#### SCOPE OF WORK TO BE PERFORMED

If selected as the District's auditors, we will perform a financial and compliance audit in accordance with Section 11.45, Florida Statutes, in order to express an opinion on an annual basis on the financial statements of Cypress Bay West Community Development District as of September 30, 2022. The audits will be performed to the extent necessary to express an opinion on the fairness in all material respects with which the financial statements present the financial position, results of operations and changes in financial position in conformity with generally accepted accounting principles and to determine whether, for selected transactions, operations are properly conducted in accordance with legal and regulatory requirements. Reportable conditions that are also material weaknesses shall be identified as such in the Auditors' Report on Internal Control over Financial Reporting and on Compliance and Other Matters. Other (non-reportable) conditions discovered during the course of the audit will be reported in a separate letter to management, which will be referred to in the Auditors' Report on Internal Reporting and on Compliance and Other Internal Control over Financial Reporting the course of the audit will be reported in a separate letter to management, which will be referred to in the Auditors' Report on Internal Reporting and on Compliance and Other Internal Control over Financial Reporting the course of the audit will be reported in a separate letter to management, which will be referred to in the Auditors' Report on Internal Reporting and on Compliance and Other Internal Control over Financial Reporting and Other Matters.

Our audit will be performed in accordance with standards for financial and compliance audits contained in *Government Auditing Standards*, as well as in compliance with rules and regulations of audits of special districts as set forth by the State Auditor General in Chapter 10.550, Local Governmental Entity Audits, and other relevant federal, state and county orders, statutes, ordinances, charter, resolutions, bond covenants, Administrative Code and procedures, or rules and regulations which may pertain to the work required in the engagement.

The primary purpose of our audit will be to express an opinion on the financial statements discussed above. It should be noted that such audits are subject to the inherent risk that errors or irregularities may not be detected. However, if conditions are discovered which lead to the belief that material errors, defalcations or other irregularities may exist or if other circumstances are encountered that require extended services, we will promptly notify the appropriate individual.

# J. W. Gaines, CPA, CITP

Director - 41 years

## Education

• Stetson University, B.B.A. – Accounting

# Registrations

- Certified Public Accountant State of Florida, State Board of Accountancy
- Certified Information Technology Professional (CITP) American Institute of Certified Public Accountants

# **Professional Affiliations/Community Service**

- Member of the American and Florida Institutes of Certified Public Accountants
- Affiliate member Government Finance Officers Association
- Past President, Vice President-Campaign Chairman, Vice President and Board Member of United Way of St. Lucie County, 1989 - 1994
- Past President, President Elect, Secretary and Treasurer of the Treasure Coast Chapter of the Florida Institute of Certified Public Accountants, 1988 - 1991
- Past President of Ft. Pierce Kiwanis Club, 1994 95, Member/Board Member since 1982
- Past President, Vice President and Treasurer of St. Lucie County Chapter of the American Cancer Society, 1980 -1986
- Member of the St. Lucie County Chamber of Commerce, Member Board of Directors, Treasurer, September 2002 - 2006, Chairman Elect 2007, Chairman 2008, Past Chairman 2009
- Member Lawnwood Regional Medical Center Board of Trustees, 2000 Present, Chairman 2013 - Present
- Member of St. Lucie County Citizens Budget Committee, 2001 2002
- Member of Ft. Pierce Citizens Budget Advisory Committee, 2010 2011
- Member of Ft. Pierce Civil Service Appeals Board, 2013 Present

# Professional Experience

- Miles Grant Development/Country Club Stuart, Florida, July 1975 October 1976
- State Auditor General's Office Public Accounts Auditor November 1976 through September 1979
- Director Berger, Toombs, Elam, Gaines & Frank, Certified Public Accountants PL, responsible for numerous government and nonprofit audits.
- Over 40 years experience in all phases of public accounting and auditing experience, with a concentration in financial and compliance audits. Mr. Gaines has been involved in all phases of the audits listed on the preceding pages.

J. W. Gaines, CPA, CITP (Continued) Director

Continuing Professional Education

 Has participated in numerous continuing professional education courses provided by nationally recognized sponsors over the last two years to keep abreast of the latest developments in accounting and auditing such as:

Governmental Accounting Report and Audit Update Analytical Procedures, FICPA Annual Update for Accountants and Auditors Single Audit Sampling and Other Considerations

# David S. McGuire, CPA, CITP

Accounting and Audit Principal – 18 years Accounting and Audit Manager – 4 years Staff Accountant – 11 years

# Education

- University of Central Florida, B.A. Accounting
- Barry University Master of Professional Accountancy

# Registrations

- Certified Public Accountant State of Florida, State Board of Accountancy
- Certified Information Technology Professional (CITP) American Institute of Certified Public Accountants
- Certified Not-For-Profit Core Concepts 2018

# Professional Affiliations/Community Service

- Member of the American and Florida Institutes of Certified Public Accountants
- Associate Member, Florida Government Finance Office Associates
- Assistant Coach St. Lucie County Youth Football Organization (1994 2005)
- Assistant Coach Greater Port St. Lucie Football League, Inc. (2006 2010)
- Board Member Greater Port St. Lucie Football League, Inc. (2011 2017)
- Treasurer, AIDS Research and Treatment Center of the Treasure Coast, Inc. (2000 2003)
- Board Member/Treasurer, North Treasure Coast Chapter, American Red Cross (2004 – 2010)
- Member/Board Member of Port St. Lucie Kiwanis (1994 2001)
- President (2014/15) of Sunrise Kiwanis of Fort Pierce (2004 2017)
- St. Lucie District School Board Superintendent Search Committee (2013 present)
- Board Member Phrozen Pharoes (2019-2021)

# Professional Experience

- Twenty-eight years public accounting experience with an emphasis on nonprofit and governmental organizations.
- Audit Manager in-charge on a variety of audit and review engagements within several industries, including the following government and nonprofit organizations:

St. Lucie County, Florida 19<sup>th</sup> Circuit Office of Medical Examiner Troup Indiantown Water Control District Exchange Club Center for the Prevention of Child Abuse, Inc. Healthy Kids of St. Lucie County Mustard Seed Ministries of Ft. Pierce, Inc. Reaching Our Community Kids, Inc. Reaching Our Community Kids - South St. Lucie County Education Foundation, Inc. Treasure Coast Food Bank, Inc. North Springs Improvement District

• Four years of service in the United States Air Force in computer operations, with a top secret (SCI/SBI) security clearance.

# David S. McGuire, CPA, CITP (Continued)

Accounting and Audit Principal

## **Continuing Professional Education**

 Mr. McGuire has attended numerous continuing professional education courses and seminars taught by nationally recognized sponsors in the accounting auditing and single audit compliance areas. He has attended courses over the last two years in those areas as follows:

Not-for-Profit Auditing Financial Results and Compliance Requirements Update: Government Accounting Reporting and Auditing Annual Update for Accountants and Auditors

# David F. Haughton, CPA

Accounting and Audit Manager - 30 years

# Education

• Stetson University, B.B.A. – Accounting

# Registrations

• Certified Public Accountant – State of Florida, State Board of Accountancy

# Professional Affiliations/Community Service

- Member of the American and Florida Institutes of Certified Public Accountants
- Former Member of Florida Institute of Certified Public Accountants Committee on State and Local Government
- Affiliate Member Government Finance Officers Association (GFOA) for over 10 years
- Affiliate Member Florida Government Finance Officers Association (FGFOA) for over 10 years
- Technical Review 1997 FICPA Course on State and Local Governments in Florida
- Board of Directors Kiwanis of Ft. Pierce, Treasurer 1994-1999; Vice President 1999-2001

# Professional Experience

- Twenty-seven years public accounting experience with an emphasis on governmental and nonprofit organizations.
- State Auditor General's Office West Palm Beach, Staff Auditor, June 1985 to September 1985
- Accounting and Audit Manager of Berger, Toombs, Elam, Gaines & Frank, Certified Public Accountants PL, responsible for audit and accounting services including governmental and not-for-profit audits.
- Over 20 years of public accounting and governmental experience, specializing in governmental and nonprofit organizations with concentration in special districts, including Community Development Districts which provide services including water and sewer utilities. Governmental and non-profit entities served include the following:

# Counties:

St. Lucie County

# **Municipalities:**

City of Fort Pierce City of Stuart

# David F. Haughton, CPA (Continued)

Accounting and Audit Manager

# **Professional Experience (Continued)**

#### Special Districts:

Bluewaters Community Development District Country Club of Mount Dora Community Development District Fiddler's Creek Community Development District #1 and #2 Indigo Community Development District North Springs Improvement District Renaissance Commons Community Development District St. Lucie West Services District Stoneybrook Community Development District Summerville Community Development District Terracina Community Development District Thousand Oaks Community Development District Tree Island Estates Community Development District Valencia Acres Community Development District

# Non-Profits:

The Dunbar Center, Inc. Hibiscus Children's Foundation, Inc. Hope Rural School, Inc. Maritime and Yachting Museum of Florida, Inc. Tykes and Teens, Inc. United Way of Martin County, Inc. Workforce Development Board of the Treasure Coast, Inc.

- While with the Auditor General's Office he was on the staff for the state audits of the Martin County School District and Okeechobee County School District.
- During 1997 he performed a technical review of the Florida Institute of Certified Public Accountants state CPE course on Audits of State and Local Governments in Florida. His comments were well received by the author and were utilized in future updates to the course.

# **Continuing Professional Education**

During the past several years, he has participated in numerous professional development training programs sponsored by the AICPA and FICPA, including state conferences on special districts and governmental auditing in Florida. He averages in excess of 100 hours bi-annually of advanced training which exceeds the 80 hours required in accordance with the continuing professional education requirements of the Florida State Board of accountancy and the AICPA Private Companies Practice Section. He has over 75 hours of governmental CPE credit within the past two years.

# Matthew Gonano, CPA

Senior Staff Accountant - 10 years

# Education

- University of North Florida, B.B.A. Accounting
- University of Alicante, Spain International Business
- Florida Atlantic University Masters of Accounting

# Professional Affiliations/Community Service

- American Institute of Certified Public Accountants
- Florida Institute of Certified Public Accountants

# Professional Experience

- Senior Accountant with Berger, Toombs, Elam, Gaines, & Frank providing professional services to nonprofit and governmental entities.
- Performed audits of nonprofit and governmental organizations in accordance with Governmental Accounting Auditing Standards (GAAS)
- Performed Single Audits of nonprofit organizations in accordance with OMB Circular A-133, Audits of State, Local Governments, and Non-Profit Organizations.

# **Continuing Professional Education**

• Mr. Gonano has participated in numerous continuing professional education courses.

# **Personnel Qualifications and Experience**

#### Paul Daly

Staff Accountant – 9 years

#### Education

• Florida Atlantic University, B.S. – Accounting

#### **Professional Experience**

• Staff Accountant with Berger, Toombs, Elam, Gaines, & Frank providing professional services to nonprofit and governmental entities.

#### **Continuing Professional Education**

• Working to attain the requirements to take the Certified Public Accounting (CPA) exam.

# **Personnel Qualifications and Experience**

#### Melissa Marlin, CPA

Senior Staff Accountant - 8 years

#### Education

- Indian River State College, A.A. Accounting
- Florida Atlantic University, B.B.A. Accounting

#### **Professional Experience**

• Staff accountant with Berger, Toombs, Elam, Gaines, & Frank providing professional services to nonprofit and governmental entities.

#### **Continuing Professional Education**

 Mrs. Marlin participates in numerous continuing professional education courses provided by nationally recognized sponsors to keep abreast of the latest developments.

# **Personnel Qualifications and Experience**

# Bryan Snyder

Staff Accountant - 5 years

#### Education

• Florida Atlantic University, B.B.A. – Accounting

#### **Professional Experience**

- Accountant beginning his professional auditing career with Berger, Toombs, Elam, Gaines, & Frank.
- Mr. Snyder is gaining experience auditing governmental & nonprofit entities.

- Mr. Snyder participates in numerous continuing education courses and plans on working to acquire his CPA certificate.
- Mr. Snyder is currently studying to pass the CPA exam.

# Maritza Stonebraker, CPA

Staff Accountant – 4 years

#### Education

• Indian River State College, B.S.A. – Accounting

#### **Professional Experience**

• Staff Accountant beginning her professional auditing career with Berger, Toombs, Elam, Gaines, & Frank.

#### **Continuing Professional Education**

• Mrs. Stonebraker participates in numerous continuing professional education courses provided by nationally recognized sponsors to keep abreast of the latest developments.

# Jonathan Herman, CPA

Senior Staff Accountant - 7 years

# Education

- University of Central Florida, B.S. Accounting
- Florida Atlantic University, MACC

# Professional Experience

• Accounting graduate with five years experience with Berger, Toombs, Elam, Gaines, & Frank providing professional services to nonprofit and governmental entities.

# **Continuing Professional Education**

• Mr. Herman participates in numerous continuing professional education courses provided by nationally recognized sponsors to keep abreast of the latest developments.

# **Personnel Qualifications and Experience**

## Sean Stanton, CPA

Staff Accountant - 4 years

#### Education

- University of South Florida, B.S. Accounting
- Florida Atlantic University, M.B.A. Accounting

#### **Professional Experience**

• Staff accountant with Berger, Toombs, Elam, Gaines, & Frank auditing governmental and non-profit entities.

#### **Continuing Professional Education**

 Mr. Stanton participates in numerous continuing professional education courses provided by nationally recognized sponsors to keep abreast of the latest developments.

# **Personnel Qualifications and Experience**

#### Taylor Nuccio

Staff Accountant – 3 years

#### Education

• Indian River State College, B.S.A. – Accounting

#### **Professional Experience**

• Staff Accountant with Berger, Toombs, Elam, Gaines, & Frank providing professional services to nonprofit and governmental entities.

- Ms. Nuccio participates in numerous continuing professional education courses provided by nationally recognized sponsors to keep abreast of the latest developments.
- Ms. Nuccio is currently working towards completing an additional 30 hours of education to qualify to sit for CPA exam.

# **Personnel Qualifications and Experience**

#### Tifanee Terrell

Staff Accountant

#### Education

• Florida Atlantic University, M.B.A. – Accounting

#### **Professional Experience**

• Staff Accountant with Berger, Toombs, Elam, Gaines, & Frank providing professional services to nonprofit and governmental entities.

- Ms. Terrell participates in numerous continuing professional education courses provided by nationally recognized sponsors to keep abreast of the latest developments.
- Ms. Terrell is currently working towards completing an additional 30 hours of education to qualify to sit for CPA exam.

# **Personnel Qualifications and Experience**

#### Mathew Spinosa

Staff Accountant

#### Education

• Indian River State College, B.S.A. – Accounting

#### **Professional Experience**

• Staff Accountant with Berger, Toombs, Elam, Gaines, & Frank providing professional services to nonprofit and governmental entities.

- Mr. Spinosa participates in numerous continuing professional education courses provided by nationally recognized sponsors to keep abreast of the latest developments.
- Mr. Spinosa is currently working towards completing an additional 30 hours of education to qualify to sit for CPA exam.

# Commitment to Quality Service

### **Personnel Qualifications and Experience**

#### Dylan Dixon

Staff Accountant

#### Education

◆ Indian River State College, A.A. – Accounting

#### **Professional Experience**

• Staff Accountant with Berger, Toombs, Elam, Gaines, & Frank providing professional services to nonprofit and governmental entities.

#### **Continuing Professional Education**

- Mr. Dixon is currently pursuing a bachelor's degree in Accounting.
- Mr. Dixon participates in numerous continuing professional education courses provided by nationally recognized sponsors to keep abreast of the latest developments.
- Mr. Dixon is currently working towards completing an additional 30 hours of education to qualify to sit for CPA exam.

# Commitment to Quality Service

### **Personnel Qualifications and Experience**

#### Dominic DeCambre

Staff Accountant

#### Education

• Indian River State College, B.S.A. – Accounting

#### **Professional Experience**

• Staff Accountant with Berger, Toombs, Elam, Gaines, & Frank providing professional services to nonprofit and governmental entities.

#### **Continuing Professional Education**

- Mr. DeCambre participates in numerous continuing professional education courses provided by nationally recognized sponsors to keep abreast of the latest developments.
- Mr. DeCambre is currently working towards completing an additional 30 hours of education to qualify to sit for CPA exam.



Judson B. Baggett MBA, CPA, CVA, Partner Marci Reutimann CPA, Partner

▲ 6815 Dairy Road Zephyrhills, FL 33542 3 (813) 788-2155 長 (813) 782-8606

#### Report on the Firm's System of Quality Control

To the Partners October 30, 2019 Berger, Toombs, Elam, Gaines & Frank, CPAs, PL and the Peer Review Committee of the Florida Institute of Certified Public Accountants

We have reviewed the system of quality control for the accounting and auditing practice of Berger, Toombs, Elam, Gaines & Frank, CPAs, PL, (the firm), in effect for the year ended May 31, 2019. Our peer review was conducted in accordance with the Standards for Performing and Reporting on Peer Reviews established by the Peer Review Board of the American Institute of Certified Public Accountants (Standards).

A summary of the nature, objectives, scope, limitations of, and the procedures performed in a System Review as described in the Standards may be found at aicpa.org/prsummary. The summary also includes an explanation of how engagements identified as not performed or reported in conformity with applicable professional standards, if any, are evaluated by a peer reviewer to determine a peer review rating.

#### Firm's Responsibility

The firm is responsible for designing a system of quality control and complying with it to provide the firm with reasonable assurance of performing and reporting in conformity with applicable professional standards in all material respects. The firm is also responsible for evaluating actions to promptly remediate engagements deemed as not performed or reported in conformity with professional standards, when appropriate, and for remediating weaknesses in its system of quality control, if any.

#### Peer Reviewer's Responsibility

Our responsibility is to express an opinion on the design of the system of quality control, and the firm's compliance therewith based on our review.

#### **Required Selections and Considerations**

Engagements selected for review included engagements performed under *Government Auditing Standards*, including a compliance audit under the Single Audit Act.

As a part of our peer review, we considered reviews by regulatory entities as communicated by the firm, if applicable, in determining the nature and extent of our procedures.

#### Opinion

In our opinion, the system of quality control for the accounting and auditing practice of Berger, Toombs, Elam, Gaines & Frank, CPAs, PL, in effect for the year ended May 31, 2019, has been suitably designed and complied with to provide the firm with reasonable assurance of performing and reporting in conformity with applicable professional standards in all material respects. Firms can receive a rating of *pass, pass with deficiency(ies)*, or *fail.* Berger, Toombs, Elam, Gaines & Frank, CPAs, PL has received a peer review rating of *pass.* 

Baggett, Reutiman + apociates, CPAs PA BAGGETT, REUTIMANN & ASSOCIATES, CPAS, PA

Member American Institute of Certified Public Accountants (AICPA) and Florida Institute of Certified Public Accountants (FICPA) National Association of Certified Valuation Analysts (NACVA)

#### CYPRESS BAY WEST COMMUNITY DEVELOPMENT DISTRICT REQUEST FOR PROPOSALS

#### District Auditing Services for Fiscal Year 2022 Brevard County, Florida

#### **INSTRUCTIONS TO PROPOSERS**

**SECTION 1. DUE DATE.** Sealed proposals must be received no later than June 10, 2022 at 12:00 p.m., at the offices of District Manager, located at Wrathell, Hunt and Associates, LLC, 2300 Glades Road, Suite 410W, Boca Raton, Florida 33431. Proposals will be publicly opened at that time.

**SECTION 2. FAMILIARITY WITH THE LAW.** By submitting a proposal, the Proposer is assumed to be familiar with all federal, state, and local laws, ordinances, rules and regulations that in any manner affect the work. Ignorance on the part of the Proposer will in no way relieve it from responsibility to perform the work covered by the proposal in compliance with all such laws, ordinances and regulations.

**SECTION 3. QUALIFICATIONS OF PROPOSER.** The contract, if awarded, will only be awarded to a responsible Proposer who is qualified by experience and licensing to do the work specified herein. The Proposer shall submit with its proposal satisfactory evidence of experience in similar work and show that it is fully prepared to complete the work to the satisfaction of the District.

**SECTION 4. SUBMISSION OF ONLY ONE PROPOSAL.** Proposers shall be disqualified and their proposals rejected if the District has reason to believe that collusion may exist among the Proposers, the Proposer has defaulted on any previous contract or is in arrears on any previous or existing contract, or for failure to demonstrate proper licensure and business organization.

**SECTION 5. SUBMISSION OF PROPOSAL.** Submit (1) of the Proposal Documents, and other requested attachments at the time and place indicated herein, which shall be enclosed in an opaque sealed envelope, marked with the title "Auditing Services – Cypress Bay West Community Development District" on the face of it. Please include pricing for each additional bond issuance.

**SECTION 6. MODIFICATION AND WITHDRAWAL.** Proposals may be modified or withdrawn by an appropriate document duly executed and delivered to the place where proposals are to be submitted at any time prior to the time and date the proposals are due. No proposal may be withdrawn after opening for a period of ninety (90) days.

**SECTION 7. PROPOSAL DOCUMENTS.** The proposal documents shall consist of the notice announcing the request for proposals, these instructions, the Evaluation Criteria Sheet and a proposal with all required documentation pursuant to Section 12 of these instructions ("Proposal Documents").

**SECTION 8. PROPOSAL.** In making its proposal, each Proposer represents that it has read and understands the Proposal Documents and that the proposal is made in accordance therewith.

**SECTION 9. BASIS OF AWARD/RIGHT TO REJECT.** The District reserves the right to reject any and all proposals, make modifications to the work, and waive any informalities or irregularities in proposals as it is deemed in the best interests of the District.

**SECTION 10. CONTRACT AWARD.** Within fourteen (14) days of receipt of the Notice of Award from the District, the Proposer shall enter into and execute a Contract (engagement letter) with the District.

**SECTION 11. LIMITATION OF LIABILITY.** Nothing herein shall be construed as or constitute a waiver of the District's limited waiver of liability contained in Section 768.28, Florida Statutes, or any other statute or law.

**SECTION 12. MISCELLANEOUS.** All proposals shall include the following information in addition to any other requirements of the proposal documents.

- A. List the position or title of all personnel to perform work on the District audit. Include resumes for each person listed; list years of experience in present position for each party listed and years of related experience.
- B. Describe proposed staffing levels, including resumes with applicable certifications.
- C. Three references from projects of similar size and scope. The Proposer should include information relating to the work it conducted for each reference as well as a name, address and phone number of a contact person.
- D. The lump sum cost of the provision of the services under the proposal, plus the lump sum cost of four (4) annual renewals.

**SECTION 13. PROTESTS.** In accordance with the District's Rules of Procedure, any protest regarding the Proposal Documents, must be filed in writing, at the offices of the District Manager, within seventy-two (72) calendar hours (excluding Saturday, Sunday, and state holidays) after the receipt of the Proposal Documents. The formal protest setting forth with particularity the facts and law upon which the protest is based shall be filed within seven (7) calendar days (including Saturday, Sunday, and state holidays) after the initial notice of protest was filed. Failure to timely file a notice of protest or failure to timely file a formal written protest shall constitute a waiver of any right to object or protest with respect to the aforesaid Proposal Documents.

**SECTION 14. EVALUATION OF PROPOSALS.** The criteria to be used in the evaluation of proposals are presented in the Evaluation Criteria Sheet, contained within the Proposal Documents.

#### CYPRESS BAY WEST COMMUNITY DEVELOPMENT DISTRICT **AUDITOR SELECTION EVALUATION CRITERIA**

#### 1. Ability of Personnel.

(E.g., geographic location of the firm's headquarters or permanent office in relation to the project; capabilities and experience of key personnel; present ability to manage this project; evaluation of existing work load; proposed staffing levels, etc.)

#### 2. Proposer's Experience.

(E.g. past record and experience of the Proposer in similar projects; volume of work previously performed by the firm; past performance for other or current Community Development District(s) in other contracts; character, integrity, reputation of Proposer, etc.)

#### 3. Understanding of Scope of Work.

Extent to which the proposal demonstrates an understanding of the District's needs for the services requested.

#### 4. Ability to Furnish the Required Services.

Extent to which the proposal demonstrates the adequacy of Proposer's financial resources and stability as a business entity necessary to complete the services required.

#### 5. Price.

Points will be awarded based upon the lowest total proposal for rendering the services and the reasonableness of the proposal.

#### Total

\*\*\*Alternatively, the Board may choose to evaluate firms without considering price, in which case the remaining categories would be assigned 25 points each.

#### (20 Points)

## (20 Points)\*\*\*

# (100 Points)

(20 Points)

(20 Points)

(20 Points)

# **CYPRESS BAY WEST** COMMUNITY DEVELOPMENT DISTRICT



## **CYPRESS BAY WEST COMMUNITY DEVELOPMENT DISTRICT**

#### AUDITOR EVALUATION MATRIX

RFP FOR ANNUAL AUDIT SERVICES	Ability of Personnel	Proposer's Experience	Understanding of Scope of Work	Ability to Furnish Required Services	Price	TOTAL POINTS
PROPOSER	20 POINTS	20 POINTS	20 POINTS	<b>20 POINTS</b>	20 POINTS	<b>100 POINTS</b>
Berger, Toombs, Elam, Gaines & Frank						
NOTES:						

Completed by: \_\_\_\_\_\_
Board Member's Signature

Date:\_\_\_\_\_

Printed Name of Board Member

# **CYPRESS BAY WEST** COMMUNITY DEVELOPMENT DISTRICT



#### ACQUISITION AGREEMENT

THIS ACQUISITION AGREEMENT ("Agreement") is made and entered into, by and between:

FORESTAR (USA) REAL ESTATE GROUP INC., a Florida corporation, with an address of 10700 Pecan Park Blvd., Suite 150, Austin, Texas 78750 ("Developer"), and

**CYPRESS BAY WEST COMMUNITY DEVELOPMENT DISTRICT,** a local unit of specialpurpose government established pursuant to Chapter 190, *Florida Statutes*, whose address is c/o Wrathell, Hunt & Associates, LLC, 2300 Glades Road, Suite 410W, Boca Raton, Florida 33431 ("District").

#### RECITALS

WHEREAS, the District was established by ordinance enacted by the City Council of the City of Palm Bay, Florida, pursuant to the Uniform Community Development District Act of 1980, Chapter 190, *Florida Statutes*, as amended ("Act"), and is validly existing under the Constitution and laws of the State of Florida; and

WHEREAS, the Act authorizes the District to issue bonds for the purpose, among others, of planning, financing, constructing, and acquiring certain infrastructure, roadways, stormwater management, utilities (water & sewer), offsite improvements, landscaping/lighting, and other infrastructure within or without the boundaries of the District; and

WHEREAS, the Developer is the primary owner of lands within the boundaries of the District; and

WHEREAS, the District presently intends to finance the planning, design, acquisition, construction, and installation of certain infrastructure improvements, facilities, and services known as the "Project" and as detailed in the *Engineer's Report*, dated April 6, 2022 ("Engineer's Report"), attached to this Agreement as Exhibit A; and

WHEREAS, the District intends to finance all or a portion of the Project through the use of proceeds from future special assessment bonds ("Bonds"); and

WHEREAS, the District has not had sufficient monies on hand to allow the District to contract directly for: (i) the preparation of the surveys, testing, reports, drawings, plans, permits, specifications, and related documents necessary to complete the Project ("Work Product"); or (ii) construction and/or installation of the improvements comprising the Project ("Improvements"); and

WHEREAS, the District acknowledges the Developer's need to commence development of the lands within the District in an expeditious and timely manner; and

WHEREAS, in order to avoid a delay in the commencement of the development of the Work Product and/or the Improvements, the Developer has advanced, funded, commenced, and completed and/or will complete certain of the Work Product and/or Improvements; and

ACQUISITION AGREEMENT, PAGE 1

WHEREAS, the Developer and the District are entering into this Agreement to set forth the process by which the District may acquire the Work Product, the Improvements, and any related real property interests ("Real Property") and in order to ensure the timely provision of the infrastructure and development.

NOW, THEREFORE, based upon good and valuable consideration and the mutual covenants of the parties, the receipt of which and sufficiency of which are hereby acknowledged, the District and the Developer agree as follows:

1. **INCORPORATION OF RECITALS.** The recitals stated above are true and correct and by this reference are incorporated as a material part of this Agreement.

2. WORK PRODUCT AND IMPROVEMENTS. The parties agree to cooperate and use good faith and best efforts to undertake and complete the acquisition process contemplated by this Agreement on such date or dates as the parties may jointly agree upon (each, an "Acquisition Date"). Subject to any applicable legal requirements (e.g., but not limited to, those laws governing the use of proceeds from tax exempt bonds), and the requirements of this Agreement, the District agrees to acquire completed Work Product and Improvements that are part of the Project.

- a. **Request for Conveyance and Supporting Documentation** When Work Product or Improvements are ready for conveyance by the Developer to the District, the Developer shall notify the District in writing, describing the nature of the Work Product and/or Improvement and estimated cost. Additionally, Developer agrees to provide, at or prior to the applicable Acquisition Date, the following: (i) documentation of actual costs paid, (ii) instruments of conveyance such as bills of sale or such other instruments as may be requested by the District, and (iii) any other releases, warranties, indemnifications or documentation as may be reasonably requested by the District.
- b. Costs Subject to any applicable legal requirements (e.g., but not limited to, those laws governing the use of proceeds from tax exempt bonds), the availability of proceeds from the Bonds, and the requirements of this Agreement, the District shall pay the lesser of (i) the actual cost of creation/construction of the Work Product or Improvements, and (ii) the fair market value of the Work Product or Improvements. The Developer shall provide copies of any and all invoices, bills, receipts, or other evidence of costs incurred by the Developer for any Work Product and/or Improvements. The District Engineer shall review all evidence of cost and shall certify to the District's Board of Supervisors ("Board") whether the cost being paid is the lesser of (i) the actual cost of creation/construction of the Work Product or Improvements, and (ii) the fair market value of the Work Product or Improvements. The District Soard of Supervisors ("Board") whether the cost being paid is the lesser of (i) the actual cost of creation/construction of the Work Product or Improvements, and (ii) the fair market value of the Work Product or Improvements. The District Engineer's opinion as to cost shall be set forth in an Engineer's Certificate which shall accompany the requisition for the funds from the District's Trustee for the Bonds ("Trustee").
- c. **Conveyances on "As Is" Basis.** Unless otherwise agreed, all conveyances of Work Product and/or Improvements shall be on an "as is" basis. That said, the Developer agrees to assign, transfer and convey to the District any and all rights the Developer may have against any and all firms or entities which may have caused any latent or

patent defects, including, but not limited to, any and all warranties and other forms of indemnification.

- d. Right to Rely on Work Product and Releases The Developer agrees to release to the District all right, title, and interest which the Developer may have in and to any Work Product conveyed hereunder, as well as all common law, statutory, and other reserved rights, including all warranties and copyrights in the Work Product and extensions and renewals thereof under United States law and throughout the world, and all publication rights and all subsidiary rights and other rights in and to the Work Product in all forms, mediums, and media, now known or hereinafter devised. To the extent determined necessary by the District, the Developer shall reasonably obtain all releases from any professional providing services in connection with the Work Product to enable the District to use and rely upon the Work Product. The District agrees to allow the Developer access to and use of the Work Product without the payment of any fee by the Developer. However, to the extent the Developer's access to and use of the Work Product causes the District to incur any cost or expense, such as copying costs, the Developer agrees to pay such cost or expense.
- e. Transfers to Third Party Governments; Payment for Transferred Property If any item acquired is to be conveyed to a third-party governmental body, then the Developer agrees to cooperate and provide such certifications, documents, bonds, warranties, and/or forms of security as may be required by that governmental body, if any. Further, the Developer shall make reasonable efforts to first transfer such Work Product and/or Improvements to the District pursuant to the terms of this Agreement, and prior to the transfer of such Work Product and/or Improvemental entity. Regardless, and subject to the terms of this Agreement, any transfer, dedication, conveyance or assignment of such Work Product and/or Improvements directly to a third-party governmental entity prior to the District's acquisition of the Work Product and/or Improvements shall be deemed a transfer to the District of such Work Product and/or Improvements and then a re-transfer to the third party governmental entity.
- f. *Permits* The Developer agrees to cooperate fully in the transfer of any permits to the District or a governmental entity with maintenance obligations for any Improvements conveyed pursuant to this Agreement.
- g. Engineer's Certification The District shall accept any completed Work Product and/or Improvements where the District Engineer (or other consulting engineer reasonably acceptable to the District), in his/her professional opinion, is able to certify that, in addition to any other requirements of law: (i) the Work Product and/or Improvements are part of the Project; (ii) the price for such Work Product and/or Improvements did not exceed the lesser of the cost of creating the Work Product and/or Improvements or the fair market value of the Work Product and/or Improvements; (iii) as to Work Product, the Work Product is capable of being used for the purposes intended by the District, and, as to any Improvements, the Improvements were installed in accordance with their specifications, and are capable of performing the functions for which they were intended; and (iv) as to any

ACQUISITION AGREEMENT, PAGE 3

Improvements, all known plans, permits and specifications necessary for the operation and maintenance of the Improvements are complete and on file with the District, and have been transferred, or are capable of being transferred, to the District for operations and maintenance responsibilities.

3. CONVEYANCE OF REAL PROPERTY. The Developer agrees that it will convey to the District at or prior to the applicable Acquisition Date as determined solely by the District, by a special warranty deed or other instrument acceptable to the Board together with a metes and bounds or other description, the Real Property upon which any Improvements are constructed or which are necessary for the operation and maintenance of, and access to, the Improvements.

- a. *Cost.* The parties agree that all Real Property shall be provided to the District at no cost, unless (i) the costs for the Real Property are expressly included as part of the Project, as described in the Engineer's Report, and (ii) the purchase price for the Real Property is the lesser of the appraised value of the Real Property, based on an appraisal obtained by the District for this purpose, or the cost basis of the Real Property to the Developer.
- b. *Fee Title and Other Interests* The District may determine in its reasonable discretion that fee title for Real Property is not necessary and in such cases shall accept such other interest in the lands upon which the Improvements are constructed as the District deems acceptable.
- c. Developer Reservation Any conveyance of Real Property hereunder by special warranty deed or other instrument shall be subject to a reservation by Developer of its right and privilege to use the area conveyed to construct any Improvements and any future improvements to such area for any related purposes (including, but not limited to, construction traffic relating to the construction of the Development) not inconsistent with the District's use, occupation or enjoyment thereof.
- d. Fees, Taxes, Title Insurance The Developer shall pay the cost for recording fees and documentary stamps required, if any, for the conveyance of the lands upon which the Improvements are constructed. The Developer shall be responsible for all taxes and assessments levied on the lands upon which the Improvements are constructed until such time as the Developer conveys all said lands to the District. At the time of conveyance, the Developer shall provide, at its expense, an owner's title insurance policy or other evidence of title in a form satisfactory to the District.
- e. *Boundary Adjustments* Developer and the District agree that reasonable future boundary adjustments may be made as deemed necessary by both parties in order to accurately describe lands conveyed to the District and lands which remain in Developer's ownership. The parties agree that any land transfers made to accommodate such adjustments shall be accomplished by donation. However, the party requesting such adjustment shall pay any transaction costs resulting from the adjustment, including but not limited to taxes, title insurance, recording fees or other costs. Developer agrees that if a court or other governmental entity determines that a re-platting of the lands within the District is necessary, Developer shall pay all costs and expenses associated with such actions.

#### 4. TAXES, ASSESSMENTS, AND COSTS.

- a. Taxes and Assessments on Property Being Acquired. The District is an exempt governmental unit acquiring property pursuant to this Agreement for use exclusively for public purposes. Accordingly, in accordance with Florida law, the Developer agrees to place in escrow with the County tax collector an amount equal to the current ad valorem taxes and non-ad valorem assessments (with the exception of those ad valorem taxes and non-ad valorem assessments levied by the District) prorated to the date of transfer of title, based upon the expected assessment and millage rates giving effect to the greatest discount available for early payment.
  - i. If and only to the extent the property acquired by the District is subject to ad valorem taxes or non-ad valorem assessments, the Developer agrees to reimburse the District for payment, or pay on its behalf, any and all ad valorem taxes and non-ad valorem assessments imposed during the calendar year in which each parcel of property is conveyed.
  - ii. Nothing in this Agreement shall prevent the District from asserting any rights to challenge any taxes or assessments imposed, if any, on any property of the District.
- b. Notice. The parties agree to provide notice to the other within thirty (30) calendar days of receipt of any notice of potential or actual taxes, assessments, or costs, as a result of any transaction pursuant to this Agreement, or notice of any other taxes, assessments, or costs imposed on the property acquired by the District as described in subsection a. above. The Developer covenants to make any payments due hereunder in a timely manner in accord with Florida law. In the event that the Developer fails to make timely payment of any such taxes, assessments, or costs, the Developer acknowledges the District's right to make such payment. If the District makes such payment, the Developer agrees to reimburse the District within thirty (30) calendar days of receiving notice of such payment, and to include in such reimbursement any fees, costs, penalties, or other expenses which accrued to the District as a result of making such a payment, including interest at the maximum rate allowed by law from the date of the payment made by the District.
- c. *Tax liability not created.* Nothing herein is intended to create or shall create any new or additional tax liability on behalf of the Developer or the District. Furthermore, the parties reserve all respective rights to challenge, pay under protest, contest or litigate the imposition of any tax, assessment, or cost in good faith they believe is unlawfully or inequitably imposed and agree to cooperate in good faith in the challenge of any such imposition.

5. ACQUISITIONS AND BOND PROCEEDS. The District may in the future, and in its sole discretion, elect to issue Bonds that may be used to finance portions of work acquired hereunder, as well as reimburse Advanced Funds. In the event that the District issues the Bonds and has bond proceeds available to pay for any portion of the Project acquired by the District, or any Advanced Funds,

and subject to the terms of the applicable documents relating to the Bonds, then the District shall promptly make payment for any such acquired Work Product, Improvements or Real Property, or reimbursable Advanced Funds, pursuant to the terms of this Agreement; provided, however, that no such obligation shall exist where the Developer is in default on the payment of any debt service assessments due on any property owned by the Developer, or is in default under any agreements between the Developer and the District, or, further, in the event the District's bond counsel determines that any such acquisitions or payments for Advanced Funds are not properly compensable for any reason, including, but not limited to federal tax restrictions imposed on tax-exempt financing. Interest shall not accrue on any amounts owed for any prior acquisitions, or Advanced Funds. Unless otherwise provided in an applicable trust indenture, and in the event the District does not or cannot issue sufficient bonds within five (5) years from the date of this Agreement to pay for all acquisitions hereunder, and reimburse Advanced Funds, and, thus does not make payment to the Developer for any unfunded acquisitions, or any unreimbursed Advanced Funds, then the parties agree that the District shall have no payment or reimbursement obligation whatsoever for those unfunded acquisitions, or unreimbursed Advanced Funds. The Developer acknowledges that the District may convey some or all of the Work Product and/or Improvements described in the Engineer's Report to a general purpose unit of local government (e.g., the County) and consents to the District's conveyance of such Work Product and/or Improvements prior to any payment being made by the District.

6. CONTRIBUTIONS. In connection with the issuance of the Bonds, the District will levy debt service special assessments to secure the repayment of Bonds. As described in more detail in the District's applicable assessment reports ("Assessment Report"), and prior to the issuance of the Bonds, the Developer may request that such debt service special assessments be reduced for certain product types. To accomplish any such requested reduction, and pursuant to the terms of this Agreement, the Developer agrees to provide a contribution of Improvements, Work Product and/or Real Property based on appraised value, comprising a portion of the Project and to meet the minimum requirements set forth in the Assessment Report, if any. Any such contributions shall not be eligible for payment by the District hereunder.

- 7. IMPACT FEE CREDITS. [RESERVED.]
- 8. UTILITY CONNECTION FEES. [RESERVED.]

9. DEFAULT. A default by either party under this Agreement shall entitle the other to all remedies available at law or in equity, which may include, but not be limited to, the right of damages and/or specific performance. Any default under an applicable trust indenture for the Bonds caused by the Developer and/or its affiliates shall be a default hereunder, and the District shall have no obligation to fund the Project in the event of such a default. Notwithstanding the foregoing, neither the District nor the Developer shall be liable for any consequential, special, indirect or punitive damages due to a default hereunder. Prior to commencing any action for a default hereunder, the party seeking to commence such action shall first provide written notice to the defaulting party of the default and an opportunity to cure such default within 30 days.

10. ATTORNEYS' FEES AND COSTS. In the event that either party is required to enforce this Agreement by court proceedings or otherwise, then the parties agree that the prevailing party shall be entitled to recover from the other all fees and costs incurred, including reasonable attorneys' fees and costs for trial, alternative dispute resolution, or appellate proceedings.

11. AMENDMENTS. Amendments to and waivers of the provisions contained in this Agreement may be made only by an instrument in writing which is executed by both the District and the Developer.

12. AUTHORIZATION. The execution of this Agreement has been duly authorized by the appropriate body or official of the District and the Developer; both the District and the Developer have complied with all the requirements of law; and both the District and the Developer have full power and authority to comply with the terms and provisions of this instrument.

13. NOTICES. All notices, requests, consents and other communications under this Agreement ("Notices") shall be in writing and shall be delivered, mailed by First Class Mail, postage prepaid, or overnight delivery service, to the parties, at the addresses first set forth above. Except as otherwise provided in this Agreement, any Notice shall be deemed received only upon actual delivery at the address set forth above. Notices delivered after 5:00 p.m. (at the place of delivery) or on a non-business day, shall be deemed received on the next business day. If any time for giving Notice contained in this Agreement would otherwise expire on a non-business day, the Notice period shall be extended to the next succeeding business day. Saturdays, Sundays, and legal holidays recognized by the United States government shall not be regarded as business days. Counsel for the District and counsel for the Developer may deliver Notice on behalf of the District and the Developer, respectively. Any party or other person to whom Notices are to be sent or copied may notify the other parties and addressees of any change in name or address to which Notices shall be sent by providing the same on five (5) days written notice to the parties and addressees set forth herein.

14. ARM'S LENGTH TRANSACTION. This Agreement has been negotiated fully between the District and the Developer as an arm's length transaction. Both parties participated fully in the preparation of this Agreement and received the advice of counsel. In the case of a dispute concerning the interpretation of any provision of this Agreement, both parties are deemed to have drafted, chosen, and selected the language, and the doubtful language will not be interpreted or construed against either the District or the Developer.

15. THIRD PARTY BENEFICIARIES. This Agreement is solely for the benefit of the District and the Developer and no right or cause of action shall accrue upon or by reason, to or for the benefit of any third party not a formal party to this Agreement. Nothing in this Agreement expressed or implied is intended or shall be construed to confer upon any person or corporation other than the District and the Developer any right, remedy, or claim under or by reason of this Agreement or any of the provisions or conditions of this Agreement; and all of the provisions, representations, covenants, and conditions contained in this Agreement shall inure to the sole benefit of and shall be binding upon the District and the Developer and their respective representatives, successors, and assigns.

Notwithstanding the foregoing, the Trustee, acting at the direction of the Majority Owners of the Bonds, shall have the right to directly enforce the provisions of this Agreement. The Trustee shall not be deemed to have assumed any obligations under this Agreement. This Agreement may not be assigned or materially amended, and the Project may not be materially amended, without the written consent of the Trustee, acting at the direction of the Majority Owners of the Bonds, which consent shall not be unreasonably withheld.

**16. ASSIGNMENT.** Neither the District nor the Developer may assign this Agreement or any monies to become due hereunder without the prior written approval of the other.

17. APPLICABLE LAW AND VENUE. This Agreement and the provisions contained herein shall be construed, interpreted and controlled according to the laws of the State of Florida. Each party consents that the venue for any litigation arising out of or related to this Agreement shall be in Brevard County, Florida.

18. PUBLIC RECORDS. The Developer understands and agrees that all documents of any kind provided to the District in connection with this Agreement may be public records and treated as such in accordance with Florida law.

19. SEVERABILITY. The invalidity or unenforceability of any one or more provisions of this Agreement shall not affect the validity or enforceability of the remaining portions of this Agreement, or any part of this Agreement not held to be invalid or unenforceable.

20. LIMITATIONS ON GOVERNMENTAL LIABILITY. Nothing in this Agreement shall be deemed as a waiver of immunity or limits of liability of the District beyond any statutory limited waiver of immunity or limits of liability which may have been adopted by the Florida Legislature in Section 768.28, *Florida Statutes*, or other law, and nothing in this Agreement shall inure to the benefit of any third party for the purpose of allowing any claim which would otherwise be barred by sovereign immunity or by other operation of law.

**21. HEADINGS FOR CONVENIENCE ONLY.** The descriptive headings in this Agreement are for convenience only and shall not control nor affect the meaning or construction of any of the provisions of this Agreement.

22. COUNTERPARTS. This Agreement may be executed in any number of counterparts, each of which when executed and delivered shall be an original; however, all such counterparts together shall constitute, but one and the same instrument. Signature and acknowledgment pages, if any, may be detached from the counterparts and attached to a single copy of this document to physically form one document.

[THIS SPACE INTENTIONALLY LEFT BLANK]

ACQUISITION AGREEMENT, PAGE 8

WHEREFORE, the parties below execute the *Acquisition Agreement* to be effective as of the <u>2nd</u> day of <u>May</u>, 2022.

CYPRESS BAY WEST COMMUNITY DEVELOPMENT DISTRICT

By: william File \_\_\_\_\_

Its: Chairperson vice Chair

FORESTAR (USA) REAL ESTATE GROUP INC.

By: Chris Gren Its: President

Exhibit A: Engineer's Report, dated April 6, 2022

ACQUISITION AGREEMENT, PAGE 9

4/6/2022 10:22 AM

# Cypress Bay West Community Development District

Engineer's Report

APRIL 6, 2022



SUBMITTED BY Dewberry Engineers Inc. 800 North Magnolia Avenue Suite 1000 Orlando, Florida 32803 407-843-5120

# Table of Contents

INTRODUCTION	2
PURPOSE AND SCOPE	3
THE DEVELOPMENT	3
CAPITAL IMPROVEMENTS	3
CAPITAL IMPROVEMENT PLAN COMPONENTS	3
Stormwater Management Facilities	4
Public Roadways	4
Water and Wastewater Facilities	4
Off-Site Improvements	5
Amenities and Parks	5
Electric Utilities and Lighting	5
Entry Feature	5
Miscellaneous	5
Permitting	5
RECOMMENDATION	6
REPORT MODIFICATION	6
SUMMARY AND CONCLUSION	6
ENGINEER'S CERTIFICATION	6

# List of Exhibits

Aerial Location Map	Exhibit 1
Legal Description	Exhibit 2
District Boundary Map	Exhibit 3
Land Use Map	Exhibit 4
Future Land Use Map	Exhibit 5
Drainage Floodplain and Utilities Map	Exhibit 6
Summary of Opinion of Probable Cost	Exhibit 7A
Summary of District Facilities	Exhibit 7B
Overall Site Plan	Exhibit 8



#### INTRODUCTION

Cypress Bay West Community Development District (the "District" or "CDD") is located entirely within the City of Palm Bay, Florida (the "City"), Brevard County, Florida. It is located south of Mara Loma Boulevard, west of Babcock Street Southeast, and north of Davis Lane. The District currently contains approximately 453.79 acres and is expected to consist of 1,343 residential lots of various sizes for single family with recreation/amenity areas, parks, and associated infrastructure for the development.

The CDD was established under the City Ordinance 2022-14, which was approved by the City Commission on March 3, 2022. The District will own and operate the public roadways and stormwater management facilities, as well as the landscape, irrigation, signage, and recreational facilities within the development.

The Master Developer ("Developer") is Forestar (USA) Real Estate Group, Inc. The development is approved as a Planned Development (PD) for Residential Units to be constructed in three phases. A land use summary is presented in Table 1.

Public improvements and facilities financed, acquired, and/or constructed by the District will be designed and constructed to conform to regulatory criteria from the City, County, St. Johns River Water Management District ("SJRWMD"), and other applicable agencies with regulatory jurisdiction over the development. An overall estimate of the probable cost of the public improvements is provided in Exhibit 7 of this report.

The Capital Improvement Plan ("CIP") or this Engineer's Report reflects the present intentions of the District and the landowners. It should be noted that the location of the proposed facilities and improvements may be adjusted during the final design, permitting, and implementation phases. It should also be noted that these modifications are not expected to diminish the benefits to the property within the District. The District reserves the right to make reasonable adjustments to the development plan to meet applicable regulatory requirements of agencies with jurisdiction over the development while maintaining a comparable level of benefits to the lands served by the improvements. Changes and modifications are expected as changes in regulatory criteria are implemented.

LAND USE	AREA (acres)
Master Stormwater System	79.99
Residential Land (Single-Family Lots)	190.66
<b>Roadways Infrastructure &amp; Public Facilities</b>	81.58
<b>Open Space/Conservation Areas/Parks</b>	101.56
TOTAL	453.79

Table 1 Land Use

Table 2 Lot Types

LOT TYPE	UNITS
Townhomes	124
60-ft SFR Lots	177
50-ft SFR Lots	982
50-ft Age Restricted Lots (55+)	60
ТС	DTAL 1,343

Implementation of any proposed facilities or improvements outlined in this report requires written approval from the District's Board of Supervisors. Estimated costs outlined in this report are based on the best available information, which includes, but is not limited to, previous experience with similar projects. Actual costs could be different than estimates because final engineering and specific field conditions may affect construction costs.



Cypress Bay West CDD, Engineer's Report

All roadway improvements including sidewalks in the right-of-way and storm drainage collection systems (from the curb inlets to their connection to the stormwater ponds) within the development will be maintained by the County. Water distribution and wastewater collection systems (gravity lines, force mains, and lift stations) will be dedicated to the City for ownership and maintenance upon completion.

#### PURPOSE AND SCOPE

The purpose of this report is to provide engineering support for the funding of the proposed improvements within the District. This report will identify the proposed public infrastructure to be constructed or acquired by the District along with an Opinion of Probable Construction Costs. The District will finance, construct, acquire, operate, and maintain all or specific portions of the proposed public infrastructure.

The predominant portion of this report provides descriptions of the proposed public infrastructure improvements, determination of estimated probable construction costs, and the corresponding benefits associated with the implementation of the described improvements. Detailed site construction plans and specifications have not yet been completed and permitted for the improvements described herein. The engineer has considered and in specific instances has relied upon, the information and documentation prepared or supplied by others to prepare this Engineer's Report.

#### THE DEVELOPMENT

The development will consist of a total of 1,343 residential units and associated infrastructure. The development is a planned residential community consisting 453.79 acres located south of Mara Loma Boulevard, west of Babcock Street Southeast, and north of Davis Lane. It is located entirely within the City. The land uses and zoning for the development are LDR (low density residential). The development will be constructed in three (3) phases.

#### **CAPITAL IMPROVEMENTS**

The CIP consists of public infrastructure in the development. The primary portions of the CIP will provide for stormwater pond construction, roadways built to an urban roadway typical section, water, and sewer infrastructure including a lift station, and off-site improvements (including turn lanes and extension of water and sewer mains to serve the development).

There will also be stormwater structures and conveyance culverts within the CIP, which will outfall into the various on-site stormwater ponds. These structures and pond areas comprise the overall stormwater facilities of the CIP. Installation of the water distribution and wastewater collection system will also occurat this time as well as the lift station serving the project. Below-ground installation of telecommunications and cable television will occur but will not be funded by the District. Installation of streetlights and the incremental cost of undergrounding of power within the public rights-of-way or easements will be funded by the District.

The recreational areas will have connectivity via sidewalks to the other portions of the District. The recreational areas will be accessed by the public roadways and sidewalks.

#### **CAPITAL IMPROVEMENT PLAN COMPONENTS**

The CIP for the District includes the following:

#### **Stormwater Management Facilities**

Stormwater management facilities consisting of storm conveyance systems and retention/detention ponds are contained within the District boundaries. Stormwater will be discharged via roadway curb and gutter and storm inlets. Storm culverts convey the runoff into the proposed retention ponds for water quality treatment and attenuation. The proposed stormwater systems will utilize dry retention and/or wet retention for biological pollutant assimilation to achieve water quality treatment. The design criteria for the District's stormwater treatment systems are regulated by the County and SJRWMD.



Cypress Bay West CDD, Engineer's Report

Federal Emergency Management Agency ("FEMA") Flood Insurance Rate Map Panel No. 12009C0670G, dated 3/17/2014, demonstrates that the property is located within Flood Zones X and A. Based on this information and the site topography, it appears that 100-year compensation will be done in areas where we will impact existing depressions throughout the development and the 100-yearflood volumes will be compensated as required by the County and FEMA.

During the construction of stormwater management facilities, utilities, and roadway improvements the contractor will be required to adhere to a Stormwater Pollution Prevention Plan (SWPPP) as required by the Florida Department of Environmental Protection (FDEP) as delegated by the Environmental Protection Agency. The SWPPP will be prepared to depict the proposed recommended locations of required erosion control measures and staked turbidity barriers specifically along the downgradient side of any proposed construction activity. The site contractor will be required to provide the necessary reporting as required by the National Pollutant Discharge Elimination System General Permitwith erosion control, its maintenance, and any rainfall events that occur during construction activity.

#### **Public Roadways**

The proposed public roadway sections include a 24-foot roadway consisting of asphalt and with Miami curbs or Type F curb and gutter on both sides along with a 50-foot right-of-way. The public roadway will include periodic roundabouts with limited areas of 90-foot and 200-foot right-of-way. The proposed roadway section will consist of stabilized subgrade, a lime rock, crushed concrete, or cement-treated base, and asphalt type roadway wearing surface. The proposed curb is to be 2-feet wide and placed along the edge of the proposed roadway section for purposes of protecting the integrity of the pavement and to provide stormwater runoff conveyance to the proposed stormwater inlets.

The proposed roadways will also require signing and pavement markings within the public rights-of- way, as well as street signs depicting street name identifications and addressing, which will be utilized by the residents and public. As stated above, the District's funding of roadway construction will occur for all public roadways.

#### Water and Wastewater Facilities

A potable drinking water distribution system inclusive of a water main, gate valves, fire hydrants, and appurtenances will be installed. The water service provider will be the City. The water system will be designed to provide equal distribution and redundancy. The system will be installed within the proposed public rights-of-way and will provide potable drinking water (domestic) and fire protection services to serve the entire District.

A domestic wastewater collection system inclusive of gravity sanitary sewer mains and sewer laterals will be installed. The gravity sanitary sewer mains will be a minimum of eight (8)-inch diameter PVC pipe systems. The gravity sanitary sewer lines will be placed inside of the proposed public rights-of- way, under the proposed paved roadways. Sewer laterals will branch off from these sewer lines to serve the development. Lift stations are anticipated for this CIP. Flow from the lift station shall be connected to a proposed force main that will pump to an existing force main that will connect to the City's wastewater treatment facility.

The City's public utilities will provide the reclaimed water to be used for all irrigation within the CDD. The reclaimed water will be funded by the District and **installed** onsite within the roadways to provide for irrigation within the public right-of-way or any areas needing irrigation. Any water, sewer, or reclaimwater pipes or facilities placed on private property will not be publicly funded.

#### **Off-Site Improvements**

The District will provide funding for the anticipated turn lanes at the development entrances. The site construction activities associated with the CIP are anticipated to be completed in five years. Upon completion, the required inspections of the improvements will be completed and final certifications of completions will be obtained from SJRWMD, FDEP (water distribution and wastewater collection systems), and the City.



#### **Amenities and Parks**

The District will provide funding for amenity centers that are open to the residents and the public to include the following: parking areas, restroom facilities, pool, all-purpose playfields, and walking trailsto provide connectivity to the various amenity centers within the CDD. In addition, there will be passive parks throughout the development, which will include benches and walking trails. Alternatively, the Developer may fund the amenities and transfer them to a homeowner's association for ownership and operation.

#### **Electric Utilities and Lighting**

The electric distribution systems throughout the District is currently planned to be underground; the District presently intends to fund the incremental cost of undergrounding of system.

#### Landscaping/Hardscape/Irrigation

Landscaping, irrigation, entry features, and walls where required as a buffer at the entrances and alongthe outside boundary of the development, will be provided by the District. Landscaping for the roadways will consist of sod, perennial flowers, shrubs, ground cover, and trees for the internal roadways within the CDD. Perimeter fencing will be provided at the site entrances and perimeters where required as a buffer. These items will be funded, owned, and maintained by the CDD.

#### **Miscellaneous**

The stormwater improvements, landscaping and irrigation, recreational improvements, street lighting, and certain permits and professional fees as described in this report are being financed by the Districtto benefit all the developable real property within the District. The construction and maintenance of the proposed public improvements will benefit the development for the intended use as a single-family/residential planned development.

#### Permitting

Construction permits for all phases are required and include the SJRWMD ERP, FDEP, City of Palm Bay, and county construction plan approval. The following is a summary of required permits obtained or pending approval for the construction of the public infrastructure improvements for the District:

Permits/Approvals	Approval/Expected Date			
Zoning Approval	Residential Planned Unit Development (RPUD)			
Preliminary Plat	To be obtained			
SJRWMD ERP	To be obtained			
Construction Permits	To be obtained			
City of Palm Bay - Water/Sewer	To be obtained			
FDEP Sanitary Sewer General Permit	To be obtained			
FDEP Water Distribution General Permit	To be obtained			
FDEP NOI	To be obtained			

Table 3 Permits/Approvals

#### RECOMMENDATION

As previously explained within this report, the public infrastructure, as described, is necessary for the development and functional operation as required by the County. The site planning, engineering design, and construction plans for the infrastructure are in accordance with the applicable requirements of the County and SJRWMD. It should be noted that the infrastructure will provide its intended use and function so long as the construction and installation are in substantial conformance with the designconstruction plans and regulatory permits.

Items utilized in the Opinion of Probable Costs for this report are based upon the proposed plan infrastructure as shown on construction drawings incorporating specifications in the most current SJRWMD, FDEP, County, and City regulations.



Cypress Bay West CDD, Engineer's Report

#### **REPORT MODIFICATION**

During the development and implementation of the designed public infrastructure improvements, it maybe necessary to make modifications and/or deviations to the plans. However, if such deviations and/orrevisions do not change the overall primary objective of the plan for such improvements, then the costdifferences would not materially affect the proposed construction cost estimates.

#### SUMMARY AND CONCLUSION

The improvements as outlined are necessary for the functional development of the entire project. The project is being designed in accordance with current government regulatory requirements. The projectwill serve its intended function provided the construction is in substantial compliance with the design. Items of construction for the project are based upon current development plans.

#### **ENGINEER'S CERTIFICATION**

It is our professional opinion that the public infrastructure costs for the CIP provided in this report are reasonable to complete the construction of the public infrastructure improvements. Furthermore, the public infrastructure improvements will benefit and add value to lands within the District and the value at least the same as the costs for said improvements.

The Opinion of Probable Costs for the public infrastructure improvements is only an estimate and is not a guaranteed maximum price. The estimated costs are based upon current unit prices and on ourexperience with ongoing and similar projects and basis in the county and city. However, labor market, future costs of equipment; materials, changes to the regulatory permitting agencies' activities, and the actual construction processes employed by the chosen site contractor are beyond the engineer's

control. Due to this inherent opportunity for changes (upward or downward) in the construction costs, the total, final construction cost may be more or less than this estimate.

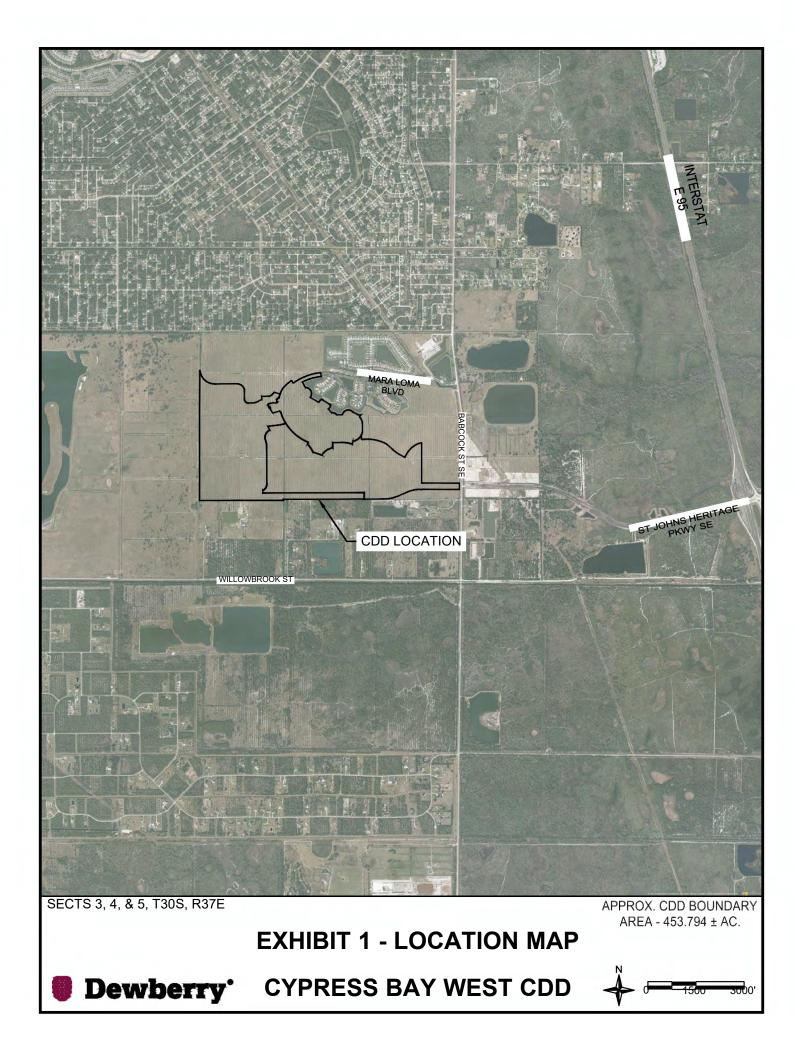
Based upon the presumption that the CIP construction continues in a timely manner, it is our opinion that the costs of the CIP proposed represent a system of improvements benefitting all developable property located within the District, are fair and reasonable, and that the District-funded improvements are assessable improvements within the meaning of Chapter 190, F.S. We have no reason to believe that the CIP improvements cannot be constructed at the cost described in this report. We expect the

Based upon the presumption that the CIP construction continues in a timely manner, it is our opinion that the costs of the CIP proposed represent a system of improvements benefitting all developable property located within the District, are fair and reasonable, and that the District-funded improvements are assessable improvements within the meaning of Chapter 190, F.S. We have no reason to believe that the CIP improvements cannot be constructed at the cost described in this report. We expect the improvements to be constructed or acquired by the District with bond proceeds, as indicated within this report. We believe that the District will be well served by the improvements discussed in this report and the CIP is feasible to construct.

I hereby certify that the foregoing is a true and correct copy of the engineer's report for Cypress Bay Community Development District.

Reinardo Malavé, P.E. Florida License No. 31588





DATE: November 29, 2021

#### LEGAL DESCRIPTION: CYPRESS BAY WEST PHASE 1

A PARCEL OF LAND BEING A PORTION OF SECTION 4, TOWNSHIP 30 SOUTH, RANGE 37 EAST, BREVARD COUNTY, FLORIDA, AND A PORTION OF LOT 32 AND LOT 33 OF SAN-SEBASTIAN FARMS, SECTION 5, TOWNSHIP 30 SOUTH, RANGE 37 EAST, ACCORDING TO THE PLAT THEREOF, AS RECORDED IN PLAT BOOK 6, PAGE 77, OF THE PUBLIC RECORDS OF BREVARD COUNTY, FLORIDA, BEING MORE PARTICULARLY DESCRIBED AS FOLLOWS:

BEGINNING AT THE NORTHWEST CORNER OF TRACT "OSS" WATERSTONE PLAT ONE P.U.D., ACCORDING TO THE PLAT THEREOF, AS RECORDED IN PLAT BOOK 55, PAGES 37 THROUGH 57, OF THE PUBLIC RECORDS OF BREVARD COUNTY, FLORIDA; THENCE RUN S 05° 37' 16" E FOR A DISTANCE OF 120.00 FEET TO A POINT OF INTERSECTION WITH A NON-TANGENT CURVE, CONCAVE SOUTHEAST, HAVING A RADIUS OF 1620.00 FEET, AND WHOSE CHORD BEARS S 73° 32' 14" W FOR A DISTANCE OF 609.42 FEET, ALSO BEING THE NORTH LINE OF TRACT "OS8" OF SAID WATERSTONE PLAT ONE P.U.D.; THENCE RUN SOUTHWESTERLY ALONG THE ARC OF AFORESAID CURVE AND NORTH LINE, THROUGH A CENTRAL ANGLE OF 21° 40' 59", FOR A DISTANCE OF 613.07 FEET TO A POINT OF INTERSECTION WITH A NON-TANGENT LINE; THENCE RUN S 27° 18' 15" E ALONG THE WEST LINE OF AFOREMENTIONED TRACT "OS8" AND THE SOUTHERLY LINE OF TRACT "S.M.T. - 3A" OF WATERSTONE PLAT ONE REPLAT NO. 2, ACCORDING TO THE PLAT THEREOF, AS RECORDED IN PLAT BOOK 55, PAGES 86 THROUGH 95, OF THE PUBLIC RECORDS OF BREVARD COUNTY, FLORIDA, FOR A DISTANCE OF 194.24 FEET TO A POINT OF INTERSECTION WITH A NON-TANGENT CURVE, CONCAVE SOUTHWEST, HAVING A RADIUS OF 187.00 FEET, AND WHOSE CHORD BEARS S 33° 11' 40" E FOR A DISTANCE OF 321.47 FEET; THENCE RUN THE FOLLOWING (4) CURVES, COURSES AND DISTANCES ALONG THE SOUTHERLY LINE OF SAID TRACT "S.M.T. - 3A": THENCE SOUTHEASTERLY ALONG THE ARC OF SAID CURVE, THROUGH A CENTRAL ANGLE OF 118° 31' 49", FOR A DISTANCE OF 386.86 FEET TO A POINT OF REVERSE CURVATURE OF A CURVE, CONCAVE EAST, HAVING A RADIUS OF 100.00 FEET, AND WHOSE CHORD BEARS S 12° 24' 48" W FOR A DISTANCE OF 47.22 FEET; THENCE RUN SOUTHEASTERLY ALONG THE ARC OF SAID CURVE, THROUGH A CENTRAL ANGLE OF 27° 18' 52", FOR A DISTANCE OF 47.67 FEET TO A POINT OF INTERSECTION WITH A NON-TANGENT LINE; THENCE RUN S 60° 15' 06" E FOR A DISTANCE OF 300.74 FEET TO A POINT OF INTERSECTION WITH A NON-TANGENT CURVE. CONCAVE SOUTHEAST. HAVING A RADIUS OF 187.00 FEET. AND WHOSE CHORD BEARS N 42° 30' 07" E FOR A DISTANCE OF 146.19 FEET; THENCE RUN NORTHEASTERLY ALONG THE ARC OF SAID CURVE, THROUGH A CENTRAL ANGLE OF 46° 01' 04", FOR A DISTANCE OF 150.19 FEET TO THE SOUTH LINE OF TRACT "OS21" OF AFOREMENTIONED WATERSTONE PLAT ONE REPLAT NO. 2, ALSO BEING A POINT OF INTERSECTION WITH A NON-TANGENT LINE; THENCE RUN THE FOLLOWING (5) CURVES, COURSES AND DISTANCES ALONG THE SOUTHERLY LINE OF SAID TRACT "OS21"; RUN S 27° 22' 41" E FOR A DISTANCE OF 15.61 FEET TO A POINT OF CURVATURE OF A CURVE, CONCAVE NORTHEAST, HAVING A RADIUS OF 50.00 FEET, AND WHOSE CHORD BEARS S 42° 12' 41" E FOR A DISTANCE OF 25.60 FEET; THENCE RUN SOUTHEASTERLY ALONG THE ARC OF SAID CURVE, THROUGH A CENTRAL ANGLE OF 29° 40' 00", FOR A DISTANCE OF 25.89 FEET; THENCE RUN S 57° 02' 41" E FOR A DISTANCE OF 239.97 FEET TO A POINT OF CURVATURE OF A CURVE, CONCAVE NORTH, HAVING A RADIUS OF 50.00 FEET, AND WHOSE CHORD BEARS S 75° 28' 31" E FOR A DISTANCE OF 31.62 FEET; THENCE RUN SOUTHEASTERLY ALONG THE ARC OF SAID CURVE, THROUGH A CENTRAL ANGLE OF 36° 51' 40", FOR A DISTANCE OF 32.17 FEET TO A POINT OF INTERSECTION WITH A NON-TANGENT LINE; THENCE RUN N 86° 05' 39" E FOR A DISTANCE OF 8.19 FEET TO THE SOUTHERLY LINE OF AFOREMENTIONED TRACT "S.M.T. - 3A", ALSO BEING A POINT OF INTERSECTION WITH A NON-TANGENT CURVE, CONCAVE NORTHWEST, HAVING A RADIUS OF 187.00 FEET, AND WHOSE CHORD BEARS \$ 25° 18' 51" W FOR A DISTANCE OF 158.91 FEET; THENCE RUN THE FOLLOWING (9) CURVES, COURSES AND DISTANCES ALONG THE SOUTHERLY LINES OF SAID TRACT S.M.T. - 3A"; RUN SOUTHEASTERLY ALONG THE ARC OF SAID CURVE, THROUGH A CENTRAL ANGLE OF 50° 17' 10", FOR A DISTANCE OF 164.12 FEET TO A POINT OF INTERSECTION WITH A NON-TANGENT LINE; THENCE RUN S 39° 32' 33" E FOR A DISTANCE OF 149.35 FEET TO A POINT OF INTERSECTION WITH A NON-TANGENT CURVE, CONCAVE SOUTHWEST, HAVING A RADIUS OF 187.00 FEET, AND WHOSE CHORD BEARS S 69° 10' 51" E FOR A DISTANCE OF 181.64 FEET; THENCE RUN SOUTHEASTERLY ALONG THE ARC OF SAID CURVE, THROUGH A CENTRAL ANGLE OF 58° 06' 50", FOR A DISTANCE OF 189.67 TO A POINT OF INTERSECTION WITH A NON-TANGENT LINE; THENCE RUN N 89° 53' 48" E FOR A DISTANCE OF 170.61 FEET TO A POINT OF INTERSECTION WITH A NON-TANGENT CURVE, CONCAVE SOUTHEAST, HAVING A RADIUS OF 187.00 FEET, AND WHOSE CHORD BEARS N 72° 37' 12" E FOR A DISTANCE OF 330.66 FEET; THENCE RUN NORTHEASTERLY ALONG THE ARC OF SAID CURVE, THROUGH A CENTRAL ANGLE OF 124° 17' 20", FOR A DISTANCE OF 405.65 FEET TO A POINT OF REVERSE CURVATURE OF A CURVE, CONCAVE NORTHEAST, HAVING A RADIUS OF 100.00 FEET, AND WHOSE CHORD BEARS S 57° 05' 56" E FOR A DISTANCE OF 41.12 FEET; THENCE RUN SOUTHEASTERLY ALONG THE ARC OF SAID CURVE, THROUGH A CENTRAL ANGLE OF 23° 43' 35", FOR A DISTANCE OF 41.41 FEET TO A POINT OF REVERSE CURVATURE OF A CURVE, CONCAVE SOUTHWEST, HAVING A RADIUS OF 655.00 FEET, AND WHOSE CHORD BEARS S 64° 22' 13" E FOR A DISTANCE OF 104.87 FEET; THENCE RUN SOUTHEASTERLY ALONG THE ARC OF SAID CURVE, THROUGH A CENTRAL ANGLE OF 09° 11' 00", FOR A DISTANCE OF 104.98 FEET TO A POINT OF TANGENCY; THENCE RUN S 59° 46' 43" E FOR A DISTANCE OF 59.96 FEET; THENCE RUN N 89° 53' 48" E FOR A DISTANCE OF 80.12 FEET TO THE SOUTHEAST CORNER OF SAID TRACT "S.M.T. - 3A"; THENCE RUN S 34° 43' 01" W, DEPARTING THE AFOREMENTIONED SOUTHERLY LINE, FOR A DISTANCE OF 84.77 FEET TO A POINT OF INTERSECTION WITH A NON-TANGENT CURVE, CONCAVE SOUTHWEST, HAVING A RADIUS OF 260,00 FEET, AND WHOSE CHORD BEARS \$ 25° 02' 28" E FOR A DISTANCE OF 220,10 FEET; THENCE RUN SOUTHEASTERLY ALONG THE ARC OF SAID CURVE, THROUGH A CENTRAL ANGLE OF 50° 04' 55", FOR A DISTANCE OF 227.26 FEET TO A POINT OF TANGENCY; THENCE RUN S 00° 00' 00" E FOR A DISTANCE OF 233.48 FEET TO A POINT OF CURVATURE OF A CURVE, CONCAVE NORTHWEST, HAVING A RADIUS OF 260.00 FEET, AND WHOSE CHORD BEARS S 15° 41' 10" W FOR A DISTANCE OF 140.59 FEET; THENCE RUN SOUTHWESTERLY ALONG THE ARC OF SAID CURVE, THROUGH A CENTRAL ANGLE OF 31° 22' 20", FOR A DISTANCE OF 142.36 FEET TO A POINT OF TANGENCY; THENCE RUN S 31° 22' 20" W FOR A DISTANCE OF 23.26 FEET TO A POINT OF CURVATURE OF A CURVE, CONCAVE NORTHWEST, HAVING A RADIUS OF 350.00 FEET, AND WHOSE CHORD BEARS \$ 55° 46' 05" W FOR A DISTANCE OF 289.13 FEET; THENCE RUN SOUTHWESTERLY ALONG THE ARC OF SAID CURVE, THROUGH A CENTRAL ANGLE OF 48° 47' 30", FOR A DISTANCE OF 298.05 FEET TO A POINT OF INTERSECTION WITH A NON-TANGENT LINE; THENCE RUN S 18° 45' 07" W FOR A DISTANCE OF 95.37 FEET TO A POINT OF INTERSECTION WITH A NON-TANGENT CURVE, CONCAVE SOUTHWEST, HAVING A RADIUS OF 887.50 FEET, AND WHOSE CHORD BEARS N 80° 41' 08" W FOR A DISTANCE OF 291.04 FEET; THENCE RUN NORTHWESTERLY ALONG THE ARC OF SAID CURVE, THROUGH A CENTRAL ANGLE OF 18° 52' 29", FOR A DISTANCE OF 292.36 FEET TO A POINT OF TANGENCY; THENCE RUN S 89° 52' 38" W FOR A DISTANCE OF 320.27 FEET; THENCE RUN S 00° 07' 22" E FOR A DISTANCE OF 156.73 FEET TO A POINT OF INTERSECTION WITH A NON-TANGENT CURVE, CONCAVE SOUTHEAST, HAVING A RADIUS OF 425.00 FEET, AND WHOSE CHORD BEARS S 71° 25' 40" W FOR A DISTANCE OF 17.04 FEET; THENCE RUN SOUTHWESTERLY ALONG THE ARC OF SAID CURVE, THROUGH A CENTRAL ANGLE OF 02° 17' 48", FOR A DISTANCE OF 17.04 FEET TO A POINT OF TANGENCY; THENCE RUN S 70° 16' 46" W FOR A DISTANCE OF 73.63 FEET TO A POINT OF CURVATURE OF A CURVE, CONCAVE SOUTHEAST, HAVING A RADIUS OF 450.00 FEET, AND WHOSE CHORD BEARS S 62° 19' 26" W FOR A DISTANCE OF 124.56 FEET; THENCE RUN SOUTHWESTERLY ALONG THE ARC OF SAID CURVE, THROUGH A CENTRAL ANGLE OF 15° 54' 40", FOR A DISTANCE OF 124.97 FEET TO A POINT OF COMPOUND CURVATURE OF A CURVE, CONCAVE SOUTHEAST, HAVING A RADIUS OF 575.00 FEET, AND WHOSE CHORD BEARS S 44° 10' 21" W FOR A DISTANCE OF 203.57 FEET; THENCE RUN SOUTHWESTERLY ALONG THE ARC OF SAID CURVE, THROUGH A CENTRAL ANGLE OF 20° 23' 31", FOR A DISTANCE OF 204.65 FEET TO A POINT OF INTERSECTION WITH A NON-TANGENT LINE; THENCE RUN N 71° 08' 43" W FOR A DISTANCE OF 277.37 FEET TO A POINT OF CURVATURE OF A CURVE, CONCAVE SOUTHWEST, HAVING A RADIUS OF 225.00 FEET, AND WHOSE CHORD BEARS N 73° 08' 02" W FOR A DISTANCE OF 15.62 FEET; THENCE RUN NORTHWESTERLY ALONG THE ARC OF SAID CURVE, THROUGH A CENTRAL ANGLE OF 03° 58' 38", FOR A DISTANCE OF 15.62 FEET TO A POINT OF INTERSECTION WITH A NON-TANGENT CURVE, CONCAVE SOUTHWEST, HAVING A RADIUS OF 675.00 FEET, AND WHOSE CHORD BEARS N 34° 36' 29" W FOR A DISTANCE OF 295.95 FEET; THENCE RUN NORTHWESTERLY ALONG THE ARC OF SAID CURVE, THROUGH A CENTRAL ANGLE OF 25° 19' 37", FOR A DISTANCE OF 298.38 FEET TO A POINT OF INTERSECTION WITH A NON-TANGENT LINE; THENCE RUN N 22° 10' 15" E FOR A DISTANCE OF 67.68 FEET TO A POINT OF INTERSECTION WITH A NON-TANGENT CURVE, CONCAVE NORTHEAST, HAVING A RADIUS OF 1487.50 FEET, AND WHOSE CHORD BEARS N 37° 24' 41" W FOR A DISTANCE OF 1506.24 FEET; THENCE RUN NORTHWESTERLY ALONG THE ARC OF SAID CURVE, THROUGH A CENTRAL ANGLE OF 60° 50' 08", FOR A DISTANCE OF 1579.40 FEET TO A POINT OF REVERSE CURVATURE OF A CURVE, CONCAVE SOUTHWEST, HAVING A RADIUS OF 25.00 FEET, AND WHOSE CHORD BEARS N 32° 42' 19" W FOR A DISTANCE OF 21.69 FEET; THENCE RUN NORTHWESTERLY ALONG THE ARC OF SAID CURVE, THROUGH A CENTRAL ANGLE OF 51° 25' 25", FOR A DISTANCE OF 22.44 FEET TO A POINT OF REVERSE CURVATURE OF A CURVE, CONCAVE NORTHEAST, HAVING A RADIUS OF 100.00 FEET, AND WHOSE CHORD BEARS N 46° 08' 46" W FOR A DISTANCE OF 42.51 FEET; THENCE RUN NORTHWESTERLY ALONG THE ARC OF SAID CURVE, THROUGH A CENTRAL ANGLE OF 24° 32' 31", FOR A DISTANCE OF 42.83 FEET TO A POINT OF REVERSE CURVATURE OF A CURVE, CONCAVE SOUTHWEST, HAVING A RADIUS OF 25.00 FEET, AND WHOSE CHORD BEARS N 63° 52' 31" W FOR A DISTANCE OF 25.00 FEET; THENCE RUN NORTHWESTERLY ALONG THE ARC OF SAID CURVE, THROUGH A CENTRAL ANGLE OF 60° 00' 00", FOR A DISTANCE OF 26.18 FEET TO A POINT OF INTERSECTION WITH A NON-TANGENT LINE; THENCE RUN N 03° 52' 31" W FOR A DISTANCE OF 75.00 FEET TO A POINT OF INTERSECTION WITH A NON-TANGENT CURVE, CONCAVE NORTHWEST, HAVING A RADIUS OF 25.00 FEET, AND WHOSE CHORD BEARS N 56° 07' 29" E FOR A DISTANCE OF 25.00 FEET; THENCE RUN NORTHEASTERLY ALONG THE ARC OF SAID CURVE, THROUGH A CENTRAL ANGLE OF 60° 00' 00", FOR A DISTANCE OF 26.18 FEET TO A POINT OF REVERSE CURVATURE OF A CURVE, CONCAVE SOUTHEAST, HAVING A RADIUS OF 100.00 FEET, AND WHOSE CHORD BEARS N 44° 35' 34" E FOR A DISTANCE OF 63.35 FEET; THENCE RUN NORTHEASTERLY ALONG THE ARC OF SAID CURVE, THROUGH A CENTRAL ANGLE OF 36° 56' 09", FOR A DISTANCE OF 64.47 FEET TO A POINT OF REVERSE CURVATURE CURVE, CONCAVE NORTHWEST, HAVING A RADIUS OF 25.00 FEET, AND WHOSE CHORD BEARS N 40° 16' 27" E FOR A DISTANCE OF 19.36 FEET; THENCE RUN NORTHEASTERLY ALONG THE ARC OF SAID CURVE, THROUGH A CENTRAL ANGLE OF 45° 34' 23", FOR A DISTANCE OF 19.88 FEET TO A POINT OF TANGENCY; THENCE RUN N 17° 29' 16" E FOR A DISTANCE OF 111.32 FEET TO A POINT OF CURVATURE OF A CURVE, CONCAVE SOUTHEAST, HAVING A RADIUS OF 600.00 FEET, AND WHOSE CHORD BEARS N 31° 45' 36" E FOR A DISTANCE OF 295.84 FEET; THENCE RUN NORTHEASTERLY ALONG THE ARC OF SAID CURVE, THROUGH A CENTRAL ANGLE OF 28° 32' 41", FOR A DISTANCE OF 295.84 FEET TO A POINT OF COMPOUND CURVATURE OF A CURVE, CONCAVE SOUTHEAST, HAVING A RADIUS OF 1840.00 FEET, AND WHOSE CHORD BEARS N 49° 56' 45" E FOR A DISTANCE OF 251.15 FEET; THENCE RUN NORTHEASTERLY ALONG THE ARC OF SAID CURVE, THROUGH A CENTRAL ANGLE OF 07° 49' 36", FOR A DISTANCE OF 251.35 FEET TO A POINT OF INTERSECTION WITH A NON-TANGENT LINE; THENCE RUN S 36° 08' 27" E FOR A DISTANCE OF 100.00 FEET TO A POINT OF INTERSECTION WITH A NON-TANGENT CURVE, CONCAVE SOUTHEAST, HAVING A RADIUS OF 1740.00 FEET, AND WHOSE CHORD BEARS N 69° 07' 06" E FOR A DISTANCE OF 915.92 FEET; THENCE RUN NORTHEASTERLY ALONG THE ARC OF SAID CURVE, THROUGH A CENTRAL ANGLE OF 30° 31' 10", FOR A DISTANCE OF 926.84 FEET TO THE POINT OF BEGINNING: CONTAINING 77.844 ACRES, MORE OR LESS.

SECTS 3, 4, & 5, T30S, R37E

APPROX. CDD BOUNDARY

# EXHIBIT 2 - LEGAL DESCRIPTION AREA - 453.794 ± AC. CYPRESS BAY WEST CDD • PHASE 1

🛛 Dewberry<sup>.</sup>

DATE: November 29, 2021

#### LEGAL DESCRIPTION: CYPRESS BAY WEST PHASE 2

A PARCEL OF LAND BEING A PORTION OF SECTIONS 3 AND 4, TOWNSHIP 30 SOUTH, RANGE 37 EAST, BREVARD COUNTY, FLORIDA, AND A PORTION OF LOT 33, LOT 34, LOT 63 AND LOT 64 OF SAN-SEBASTIAN FARMS, SECTION 5, TOWNSHIP 30 SOUTH, RANGE 37 EAST, ACCORDING TO THE PLAT THEREOF, AS RECORDED IN PLAT BOOK 6, PAGE 77, OF THE PUBLIC RECORDS OF BREVARD COUNTY, FLORIDA, BEING MORE PARTICULARLY DESCRIBED AS FOLLOWS:

COMMENCE AT THE SOUTHEAST CORNER OF SAID SECTION 4; THENCE RUN N 01° 11' 38" W ALONG THE EAST LINE OF SAID SECTION 4 FOR A DISTANCE OF 7.46 FEET TO A POINT ON THE EAST LINE OF SAID SECTION 4; THENCE RUN N 89° 52' 37" E FOR A DISTANCE OF 129.17 FEET TO THE WEST RIGHT OF WAY LINE OF BABCOCK STREET (A 100 FOOT WIDE RIGHT OF WAY); THENCE RUN N 00° 45' 16" E ALONG SAID WEST RIGHT OF WAY LINE FOR A DISTANCE OF 291.62 FEET TO THE POINT OF BEGINNING OF THE HEREIN DESCRIBED PARCEL; THENCE RUN N 89° 42' 39" W FOR A DISTANCE OF 1214.31 FEET TO A POINT OF CURVATURE OF A CURVE, CONCAVE SOUTHEAST, HAVING A RADIUS OF 1000.00 FEET, AND WHOSE CHORD BEARS S 78° 39' 00" W FOR A DISTANCE OF 403.49 FEET; THENCE RUN SOUTHWESTERLY ALONG THE ARC OF SAID CURVE, THROUGH A CENTRAL ANGLE OF 23° 16' 41", FOR A DISTANCE OF 406.28 FEET TO A POINT OF TANGENCY; THENCE RUN S 67° 00' 40" W FOR A DISTANCE OF 328.03 FEET TO A POINT OF CURVATURE OF A CURVE, CONCAVE NORTHWEST, HAVING A RADIUS OF 1200.00 FEET, AND WHOSE CHORD BEARS S 78° 26' 39" W FOR A DISTANCE OF 475.74 FEET; THENCE RUN SOUTHWESTERLY ALONG THE ARC OF SAID CURVE, THROUGH A CENTRAL ANGLE OF 22° 51' 58", FOR A DISTANCE OF 478.91 FEET TO A POINT OF TANGENCY, ALSO BEING THE SOUTH LINE OF PARCEL B, AS DESCRIBED IN OFFICIAL RECORDS BOOK 3480, PAGE 685, OF THE PUBLIC RECORDS OF BREVARD COUNTY, FLORIDA; THENCE RUN S 89° 52' 38" W ALONG THE SOUTH LINE OF SAID PARCEL B FOR A DISTANCE OF 588.09 FEET; THENCE RUN N 00° 07' 22" W FOR A DISTANCE OF 200.00 FEET; THENCE RUN S 89° 52' 38" W FOR A DISTANCE OF 3155.67 FEET; THENCE RUN N 00° 07' 22" W FOR A DISTANCE OF 74.96 FEET TO A POINT OF INTERSECTION WITH A NON-TANGENT CURVE, CONCAVE NORTHWEST, HAVING A RADIUS OF 225.00 FEET AND WHOSE CHORD BEARS N 31° 44' 37" E FOR A DISTANCE OF 237.57 FEET; THENCE RUN NORTHEASTERLY ALONG THE ARC OF SAID CURVE, THROUGH A CENTRAL ANGLE OF 63° 43' 57", FOR A DISTANCE OF 250.28 FEET TO A POINT OF TANGENCY; THENCE RUN N 00° 07' 22" W FOR A DISTANCE OF 1143.70 FEET TO A POINT OF CURVATURE OF A CURVE, CONCAVE SOUTHWEST, HAVING A RADIUS OF 675.00 FEET, AND WHOSE CHORD BEARS N 09° 50' 34" W FOR A DISTANCE OF 227.92 FEET; THENCE RUN NORTHWESTERLY ALONG THE ARC OF SAID CURVE, THROUGH A CENTRAL ANGLE OF 19° 26' 23", FOR A DISTANCE OF 229.02 FEET TO A POINT OF REVERSE CURVATURE OF A CURVE, CONCAVE SOUTHEAST, HAVING A RADIUS OF 250.00 FEET AND WHOSE CHORD BEARS N 22° 47' 04" E FOR A DISTANCE OF 336.81 FEET; THENCE RUN NORTHEASTERLY ALONG THE ARC OF SAID CURVE, THROUGH A CENTRAL ANGLE OF 84° 41' 39", FOR A DISTANCE OF 369.55 FEET TO A POINT OF INTERSECTION WITH A NON-TANGENT LINE; THENCE RUN N 24° 52' 07" W FOR A DISTANCE OF 125.00 FEET; THENCE RUN N 65° 07' 53" E FOR A DISTANCE OF 20.65 FEET; THENCE RUN N 83° 26' 35" E FOR A DISTANCE OF 377.34 FEET TO A POINT OF CURVATURE OF A CURVE, CONCAVE NORTHWEST, HAVING A RADIUS OF 325.00 FEET, AND WHOSE CHORD BEARS N 71° 43' 01" E FOR A DISTANCE OF 132.10 FEET; THENCE RUN NORTHEASTERLY ALONG THE ARC OF SAID CURVE, THROUGH A CENTRAL ANGLE OF 23° 27' 08", FOR A DISTANCE OF 133.03 FEET TO A POINT OF TANGENCY; THENCE RUN N 59° 59' 27" E FOR A DISTANCE OF 33.34 FEET TO A POINT OF INTERSECTION WITH A NON-TANGENT CURVE, CONCAVE NORTHEAST, HAVING A RADIUS OF 1487.50 FEET, AND WHOSE CHORD BEARS S 49° 38' 29" E FOR A DISTANCE OF 928.59 FEET; THENCE RUN SOUTHEASTERLY ALONG THE ARC OF SAID CURVE, THROUGH A CENTRAL ANGLE OF 36° 22' 31", FOR A DISTANCE OF 944.37 FEET TO A POINT OF INTERSECTION WITH A NON-TANGENT LINE; THENCE RUN S 22° 10' 15" W FOR A DISTANCE OF 67.68 FEET TO A POINT OF INTERSECTION WITH A NON-TANGENT CURVE, CONCAVE SOUTHWEST, HAVING A RADIUS OF 675.00 FEET, AND WHOSE CHORD BEARS S 34° 36' 29" E FOR A DISTANCE OF 295.95 FEET; THENCE RUN SOUTHEASTERLY ALONG THE ARC OF SAID CURVE, THROUGH A CENTRAL ANGLE OF 25° 19' 37", FOR A DISTANCE OF 298.38 FEET TO A POINT OF INTERSECTION WITH A NON-TANGENT CURVE, CONCAVE SOUTHWEST, HAVING A RADIUS OF 225.00 FEET, AND WHOSE CHORD BEARS S 73° 08' 02" E FOR A DISTANCE OF 15.62 FEET; THENCE RUN SOUTHEASTERLY ALONG THE ARC OF SAID CURVE, THROUGH A CENTRAL ANGLE OF 03° 58' 38", FOR A DISTANCE OF 15.62 FEET TO A POINT OF TANGENCY; THENCE RUN S 71° 08' 43" E FOR A DISTANCE OF 277.37 FEET TO A POINT OF INTERSECTION WITH A NON-TANGENT CURVE, CONCAVE SOUTHEAST, HAVING A RADIUS OF 575.00 FEET, AND WHOSE CHORD BEARS N 44° 10' 21" E FOR A DISTANCE OF 203.57 FEET; THENCE RUN NORTHEASTERLY ALONG THE ARC OF SAID CURVE, THROUGH A CENTRAL ANGLE OF 20° 23' 31", FOR A DISTANCE OF 204.65 FEET TO A POINT OF COMPOUND CURVATURE OF A CURVE, CONCAVE SOUTHEAST, HAVING A RADIUS OF 450.00 FEET, AND WHOSE CHORD BEARS N 62° 19' 26" E FOR A DISTANCE OF 124.56 FEET; THENCE RUN NORTHEASTERLY ALONG THE ARC OF SAID CURVE, THROUGH A CENTRAL ANGLE OF 15° 54' 40", FOR A DISTANCE OF 124.97 FEET TO A POINT OF TANGENCY; THENCE RUN N 70° 16' 46" E FOR A DISTANCE OF 73.63 FEET TO A POINT OF CURVATURE OF A CURVE, CONCAVE SOUTHEAST, HAVING A RADIUS OF 425.00 FEET, AND WHOSE CHORD BEARS N 71° 25' 40" E FOR A DISTANCE OF 17.04 FEET; THENCE RUN NORTHEASTERLY ALONG THE ARC OF SAID CURVE, THROUGH A CENTRAL ANGLE OF 02° 17' 48", FOR A DISTANCE OF 17.04 FEET TO A POINT OF INTERSECTION WITH A NON-TANGENT LINE; THENCE RUN N 00° 07' 22" W FOR A DISTANCE OF 156.73 FEET; THENCE RUN N 89° 52' 38" E FOR A DISTANCE OF 320.27 FEET TO A POINT OF CURVATURE OF A CURVE, CONCAVE SOUTHWEST, HAVING A RADIUS OF 887.50 FEET, AND WHOSE CHORD BEARS S 80° 41' 08" E FOR A DISTANCE OF 291.04 FEET; THENCE RUN SOUTHEASTERLY ALONG THE ARC OF SAID CURVE, THROUGH A CENTRAL ANGLE OF 18° 52' 29", FOR A DISTANCE OF 292.36 FEET TO A POINT OF INTERSECTION WITH A NON-TANGENT LINE; THENCE RUN N 18° 45' 07" E FOR A DISTANCE OF 95.37 FEET TO A POINT OF INTERSECTION WITH A NON-TANGENT CURVE, CONCAVE NORTHWEST, HAVING A RADIUS OF 350.00 FEET, AND WHOSE CHORD BEARS N 55° 46' 05" E FOR A DISTANCE OF 289.13 FEET; THENCE RUN NORTHEASTERLY ALONG THE ARC OF SAID CURVE, THROUGH A CENTRAL ANGLE OF 48° 47' 30", FOR A DISTANCE OF 298.05 FEET TO A POINT OF TANGENCY; THENCE RUN N 31° 22' 20" E FOR A DISTANCE OF 23.26 FEET; THENCE RUN S 06° 50' 39" E FOR A DISTANCE OF 133.29 FEET TO A POINT OF INTERSECTION WITH A NON-TANGENT CURVE, CONCAVE SOUTHWEST, HAVING A RADIUS OF 1280.00 FEET, AND WHOSE CHORD BEARS S 81° 26' 45" E FOR A DISTANCE OF 720.14 FEET; THENCE RUN SOUTHEASTERLY ALONG THE ARC OF SAID CURVE, THROUGH A CENTRAL ANGLE OF 32° 40' 34", FOR A DISTANCE OF 729.99 FEET TO A POINT OF COMPOUND CURVATURE OF A CURVE, CONCAVE SOUTHWEST, HAVING A RADIUS OF 480.00 FEET, AND WHOSE CHORD BEARS S 55° 58' 25" E FOR A DISTANCE OF 152.40 FEET; THENCE RUN SOUTHEASTERLY ALONG THE ARC OF SAID CURVE, THROUGH A CENTRAL ANGLE OF 18° 16' 06", FOR A DISTANCE OF 153.04 FEET TO A POINT OF TANGENCY; THENCE RUN S 46° 50' 22" E FOR A DISTANCE OF 174.47 FEET TO A POINT OF CURVATURE OF A CURVE, CONCAVE NORTHEAST, HAVING A RADIUS OF 1000.00 FEET, AND WHOSE CHORD BEARS S 53° 30' 50" E FOR A DISTANCE OF 232.46 FEET; THENCE RUN SOUTHEASTERLY ALONG THE ARC OF SAID CURVE, THROUGH A CENTRAL ANGLE OF 13° 20' 57", FOR A DISTANCE OF 232.99 FEET TO A POINT OF TANGENCY; THENCE RUN S 60° 11' 18" E FOR A DISTANCE OF 191.82 FEET TO A POINT OF CURVATURE OF A CURVE, CONCAVE NORTHWEST, HAVING A RADIUS OF 25.00 FEET, AND WHOSE CHORD BEARS N 74° 48' 42" E FOR A DISTANCE OF 35.36 FEET; THENCE RUN NORTHEASTERLY ALONG THE ARC OF SAID CURVE, THROUGH A CENTRAL ANGLE OF 90° 00' 00", FOR A DISTANCE OF 39.27 FEET TO A POINT OF TANGENCY; THENCE RUN N 29° 48' 42" E FOR A DISTANCE OF 126.82 FEET TO A POINT OF CURVATURE OF A CURVE, CONCAVE SOUTHEAST, HAVING A RADIUS OF 680.00 FEET, AND WHOSE CHORD BEARS N 53° 54' 19" E FOR A DISTANCE OF 555.19 FEET; THENCE RUN NORTHEASTERLY ALONG THE ARC OF SAID CURVE, THROUGH A CENTRAL ANGLE OF 48° 11' 15", FOR A DISTANCE OF 571.90 FEET TO A POINT OF INTERSECTION WITH A NON-TANGENT LINE; THENCE RUN S 00° 01' 02" W FOR A DISTANCE OF 1252.63 FEET; THENCE RUN S 89° 42' 39" E FOR A DISTANCE OF 1181.14 FEET; THENCE S 00° 45' 16" W A DISTANCE OF 200.01 FEET TO THE POINT OF BEGINNING; CONTAINING 185.669 ACRES, MORE OR LESS.

SECTS 3, 4, & 5, T30S, R37E

APPROX. CDD BOUNDARY

# EXHIBIT 2 - LEGAL DESCRIPTION AREA - 453.794 ± AC. CYPRESS BAY WEST CDD PHASE 2 Dewberry\* PHASE 2

#### LEGAL DESCRIPTION: CYPRESS BAY WEST PHASE 3

A PARCEL OF LAND BEING A PORTION OF SECTION 4, TOWNSHIP 30 SOUTH, RANGE 37 EAST, BREVARD COUNTY, FLORIDA, AND A PORTION OF LOT 8, LOT 25 THROUGH LOT 34, ALL OF LOT 35 THROUGH LOT 39, A PORTION OF LOT 40 AND A PORTION OF LOT 57 THROUGH LOT 64 OF SAN-SEBASTIAN FARMS, SECTION 5, TOWNSHIP 30 SOUTH, RANGE 37 EAST, ACCORDING TO THE PLAT THEREOF, AS RECORDED IN PLAT BOOK 6, PAGE 77, OF THE PUBLIC RECORDS OF BREVARD COUNTY, FLORIDA, BEING MORE PARTICULARLY DESCRIBED AS FOLLOWS:

COMMENCE AT THE SOUTHEAST CORNER OF SECTION 5, TOWNSHIP 30 SOUTH, RANGE 37 EAST, BREVARD COUNTY, FLORIDA; THENCE RUN N 00° 12' 44" E ALONG THE EAST LINE OF SAID SECTION 5 FOR A DISTANCE OF 98.91 FEET TO THE POINT OF BEGINNING OF THE HEREIN DESCRIBED PARCEL; THENCE RUN S 89° 44' 18" W ALONG THE APPROXIMATE CENTERLINE OF A DITCH FOR A DISTANCE OF 2617.10 FEET; THENCE RUN N 00° 13' 32" E FOR A DISTANCE OF 4069.14 FEET; THENCE RUN S 13° 40' 29" E FOR A DISTANCE OF 150.76 FEET TO A POINT OF INTERSECTION WITH A NON-TANGENT CURVE, CONCAVE NORTHEAST, HAVING A RADIUS OF 461.27 FEET, AND WHOSE CHORD BEARS S 56° 07' 45" E FOR A DISTANCE OF 515.79 FEET; THENCE RUN SOUTHEASTERLY ALONG THE ARC OF SAID CURVE, THROUGH A CENTRAL ANGLE OF 67° 59' 16", FOR A DISTANCE OF 547.34 FEET TO A POINT OF TANGENCY; THENCE RUN N 89° 52' 37" E FOR A DISTANCE OF 700.04 FEET TO A POINT OF CURVATURE OF A CURVE, CONCAVE SOUTHWEST, HAVING A RADIUS OF 225.00 FEET, AND WHOSE CHORD BEARS S 44° 49' 10" E FOR A DISTANCE OF 319.88 FEET; THENCE RUN SOUTHEASTERLY ALONG THE ARC OF SAID CURVE, THROUGH A CENTRAL ANGLE OF 90° 36' 27", FOR A DISTANCE OF 355.81 FEET TO A POINT OF TANGENCY; THENCE RUN S 00° 29' 04" W FOR A DISTANCE OF 244.67 FEET TO A POINT OF CURVATURE OF A CURVE, CONCAVE NORTHEAST, HAVING A RADIUS OF 125.00 FEET, AND WHOSE CHORD BEARS S 44° 49' 10" E FOR A DISTANCE OF 177.71 FEET; THENCE RUN SOUTHEASTERLY ALONG THE ARC OF SAID CURVE, THROUGH A CENTRAL ANGLE OF 90° 36' 27", FOR A DISTANCE OF 197.67 FEET TO A POINT OF TANGENCY; THENCE RUN N 89° 52' 37" E FOR A DISTANCE OF 104.86 FEET TO A POINT OF CURVATURE OF A CURVE, CONCAVE NORTHWEST, HAVING A RADIUS OF 375.00 FEET, AND WHOSE CHORD BEARS N 76° 33' 44" E FOR A DISTANCE OF 172.73 FEET; THENCE RUN NORTHEASTERLY ALONG THE ARC OF SAID CURVE, THROUGH A CENTRAL ANGLE OF 26° 37' 46", FOR A DISTANCE OF 174.29 FEET TO A POINT OF TANGENCY; THENCE RUN N 63° 14' 51" E FOR A DISTANCE OF 158.48 FEET; THENCE RUN N 00° 00' 46" W FOR A DISTANCE OF 97.55 FEET; THENCE RUN N 89° 52' 37" E FOR A DISTANCE OF 178.45 FEET TO A POINT OF CURVATURE OF A CURVE, CONCAVE NORTHWEST, HAVING A RADIUS OF 225.00 FEET, AND WHOSE CHORD BEARS N 57° 39' 17" E FOR A DISTANCE OF 239.94 FEET; THENCE RUN NORTHEASTERLY ALONG THE ARC OF SAID CURVE, THROUGH A CENTRAL ANGLE OF 64° 26' 40", FOR A DISTANCE OF 253.07 FEET TO A POINT OF INTERSECTION WITH A NON-TANGENT LINE; THENCE RUN S 72° 30' 44" E FOR A DISTANCE OF 200.00 FEET; THENCE RUN S 17° 29' 16" W FOR A DISTANCE OF 99.80 FEET TO A POINT OF CURVATURE OF A CURVE, CONCAVE NORTHWEST, HAVING A RADIUS OF 25.00 FEET, AND WHOSE CHORD BEARS S 40° 16' 27" W FOR A DISTANCE OF 19.36 FEET; THENCE RUN SOUTHWESTERLY ALONG THE ARC OF SAID CURVE, THROUGH A CENTRAL ANGLE OF 45° 34' 23", FOR A DISTANCE OF 19.88 FEET TO A POINT REVERSE CURVATURE OF A CURVE, CONCAVE SOUTHEAST, HAVING A RADIUS OF 100.00 FEET, AND WHOSE CHORD BEARS S 44° 35' 34" W FOR A DISTANCE OF 63.35 FEET; THENCE RUN SOUTHWESTERLY ALONG THE ARC OF SAID CURVE, THROUGH A CENTRAL ANGLE OF 36° 56' 09", FOR A DISTANCE OF 64.47 FEET TO A POINT OF REVERSE CURVATURE OF A CURVE, CONCAVE NORTHWEST, HAVING A RADIUS OF 25.00 FEET, AND WHOSE CHORD BEARS S 56° 07' 29" W FOR A DISTANCE OF 25.00 FEET; THENCE RUN SOUTHWESTERLY ALONG THE ARC OF SAID CURVE, THROUGH A CENTRAL ANGLE OF 60° 00' 00", FOR A DISTANCE OF 26.18 FEET TO A POINT OF INTERSECTION WITH A NON-TANGENT LINE; THENCE RUN S 03° 52' 31" E FOR A DISTANCE OF 75.00 FEET TO A POINT OF INTERSECTION WITH A NON-TANGENT CURVE, CONCAVE SOUTHWEST, HAVING A RADIUS OF 25.00 FEET, AND WHOSE CHORD BEARS S 63° 52' 31" E FOR A DISTANCE OF 25.00 FEET; THENCE RUN SOUTHEASTERLY ALONG THE ARC OF SAID CURVE, THROUGH A CENTRAL ANGLE OF 60° 00' 00", FOR A DISTANCE OF 26.18 FEET TO A POINT OF REVERSE CURVATURE OF A CURVE, CONCAVE NORTHEAST, HAVING A RADIUS OF 100.00 FEET, AND WHOSE CHORD BEARS S 46° 08' 46" E FOR A DISTANCE OF 42.51 FEET; THENCE RUN SOUTHEASTERLY ALONG THE ARC OF SAID CURVE, THROUGH A CENTRAL ANGLE OF 24° 32' 31", FOR A DISTANCE OF 42.83 FEET TO A POINT OF REVERSE CURVATURE OF A CURVE, CONCAVE SOUTHWEST, HAVING A RADIUS OF 25.00 FEET, AND WHOSE CHORD BEARS S 32° 42' 19" E FOR A DISTANCE OF 21.69 FEET; THENCE RUN SOUTHEASTERLY ALONG THE ARC OF SAID CURVE, THROUGH A CENTRAL ANGLE OF 51° 25' 25", FOR A DISTANCE OF 22.44 FEET TO A POINT OF REVERSE CURVATURE OF A CURVE, CONCAVE NORTHEAST, HAVING A RADIUS OF 1487.50 FEET, AND WHOSE CHORD BEARS S 19° 13' 25" E FOR A DISTANCE OF 630.22 FEET; THENCE RUN SOUTHEASTERLY ALONG THE ARC OF SAID CURVE, THROUGH A CENTRAL ANGLE OF 24° 27' 37", FOR A DISTANCE OF 635.03 FEET TO A POINT OF INTERSECTION WITH A NON-TANGENT LINE; THENCE RUN S 59° 59' 27" W FOR A DISTANCE OF 33.34 FEET TO A POINT OF CURVATURE OF A CURVE, CONCAVE NORTHWEST, HAVING A RADIUS OF 325.00 FEET, AND WHOSE CHORD BEARS S 71° 43' 01" W FOR A DISTANCE OF 132.10 FEET; THENCE RUN SOUTHWESTERLY ALONG THE ARC OF SAID CURVE, THROUGH A CENTRAL ANGLE OF 23° 27' 08", FOR A DISTANCE OF 133.03 FEET TO A POINT OF TANGENCY; THENCE RUN S 83° 26' 35" W FOR A DISTANCE OF 377.34 FEET; THENCE RUN S 65° 07' 53" W FOR A DISTANCE OF 20.65 FEET; THENCE RUN S 24° 52' 07" E FOR A DISTANCE OF 125.00 FEET TO A POINT OF INTERSECTION WITH A NON-TANGENT CURVE, CONCAVE SOUTHEAST, HAVING A RADIUS OF 250.00 FEET AND WHOSE CHORD BEARS S 22° 47' 04" W FOR A DISTANCE OF 336.81 FEET; THENCE RUN SOUTHWESTERLY ALONG THE ARC OF SAID CURVE, THROUGH A CENTRAL ANGLE OF 84° 41' 39", FOR A DISTANCE OF 369.55 FEET TO A POINT OF REVERSE CURVATURE OF A CURVE, CONCAVE SOUTHWEST, HAVING A RADIUS OF 675.00 FEET AND WHOSE CHORD BEARS S 09° 50' 34" E FOR A DISTANCE OF 227.92 FEET; THENCE RUN SOUTHEASTERLY ALONG THE ARC OF SAID CURVE, THROUGH A CENTRAL ANGLE OF 19° 26' 23", FOR A DISTANCE OF 229.02 FEET TO A POINT OF TANGENCY; THENCE RUN S 00° 07' 22" E FOR A DISTANCE OF 1143.70 FEET TO A POINT OF CURVATURE OF A CURVE, CONCAVE NORTHWEST, HAVING A RADIUS OF 225.00 FEET, AND WHOSE CHORD BEARS S 31° 44' 37" W FOR A DISTANCE OF 237.57 FEET; THENCE RUN SOUTHWESTERLY ALONG THE ARC OF SAID CURVE, THROUGH A CENTRAL ANGLE OF 63° 43' 57", FOR A DISTANCE OF 250.28 FEET TO A POINT OF INTERSECTION WITH A NON-TANGENT LINE; THENCE RUN S 00° 07' 22" E FOR A DISTANCE OF 74.96 FEET; THENCE RUN N 89° 52' 38" E FOR A DISTANCE OF 3155.67 FEET; THENCE RUN S 00° 07' 22" E FOR A DISTANCE OF 200.00 FEET; THENCE RUN S 89° 52' 38" W FOR A DISTANCE OF 2514.25 FEET; THENCE RUN S 00° 13' 56" W FOR A DISTANCE OF 29.65 FEET TO THE POINT OF BEGINNING; CONTAINING 190.281 ACRES, MORE OR LESS.

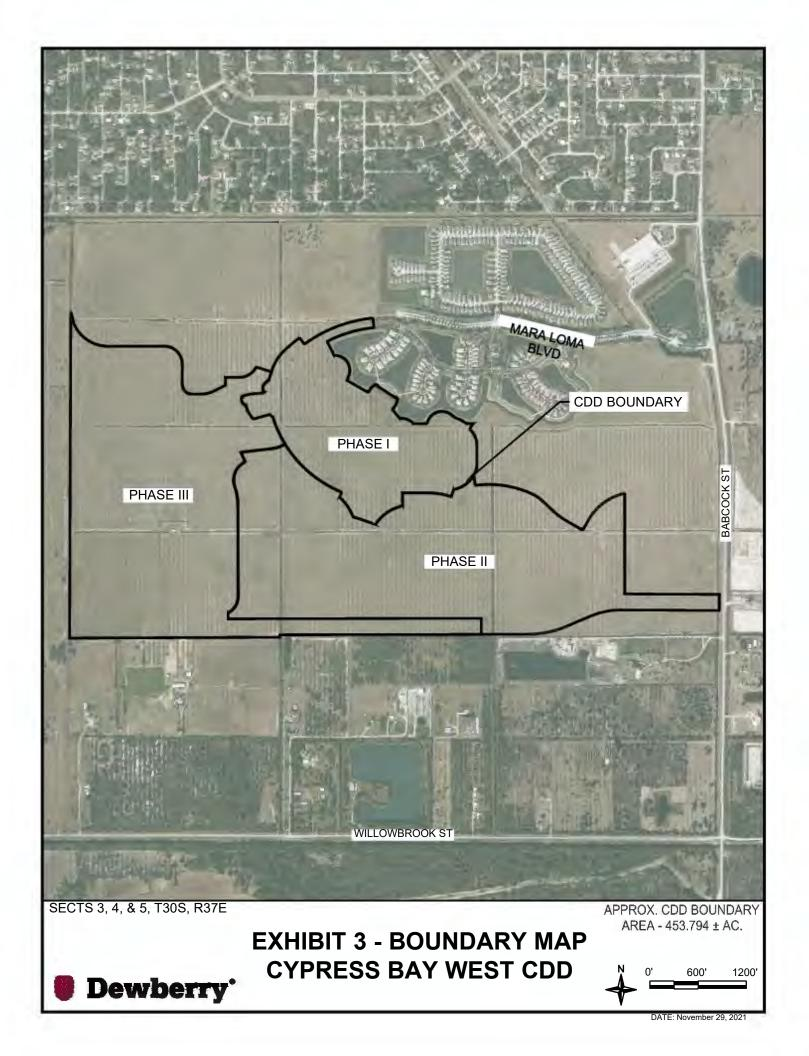
SECTS 3, 4, & 5, T30S, R37E

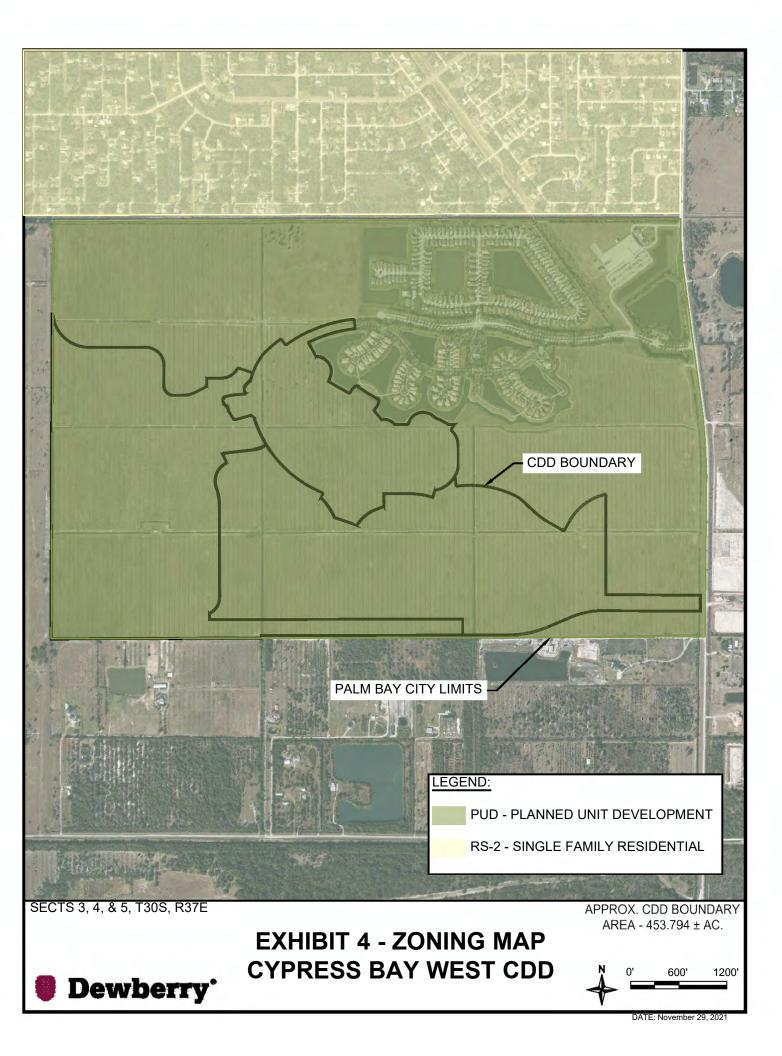
**Dewberry** 

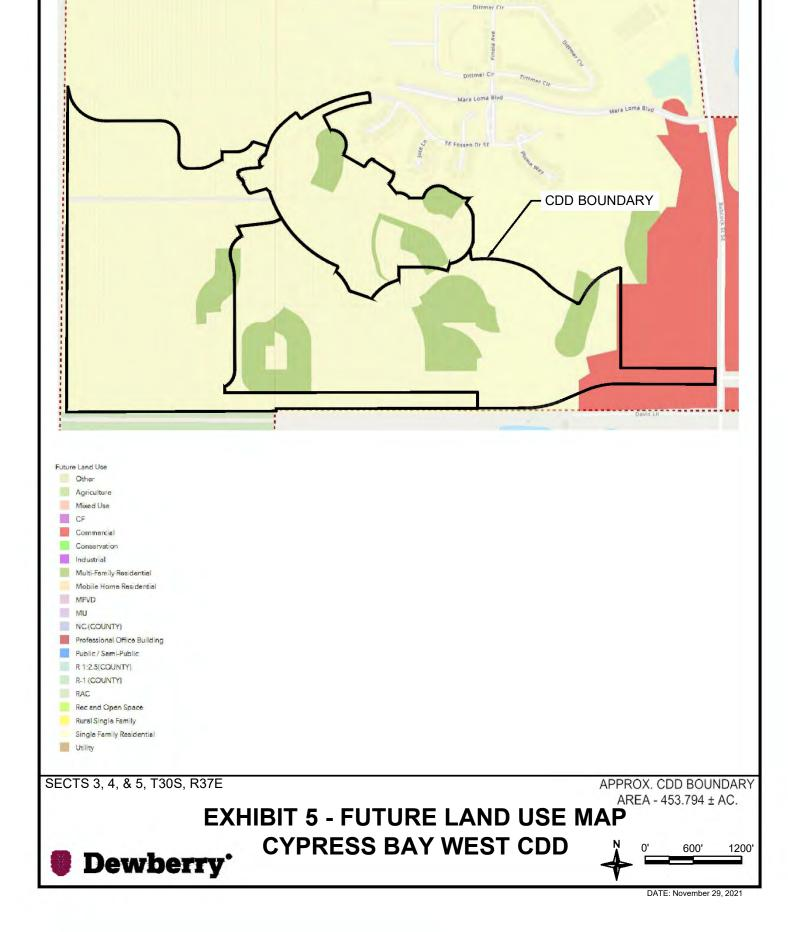
APPROX. CDD BOUNDARY

EXHIBIT 2 - LEGAL DESCRIPTION AREA - 453.794 ± AC. CYPRESS BAY WEST CDD • PHASE 3

DATE: November 29, 2021

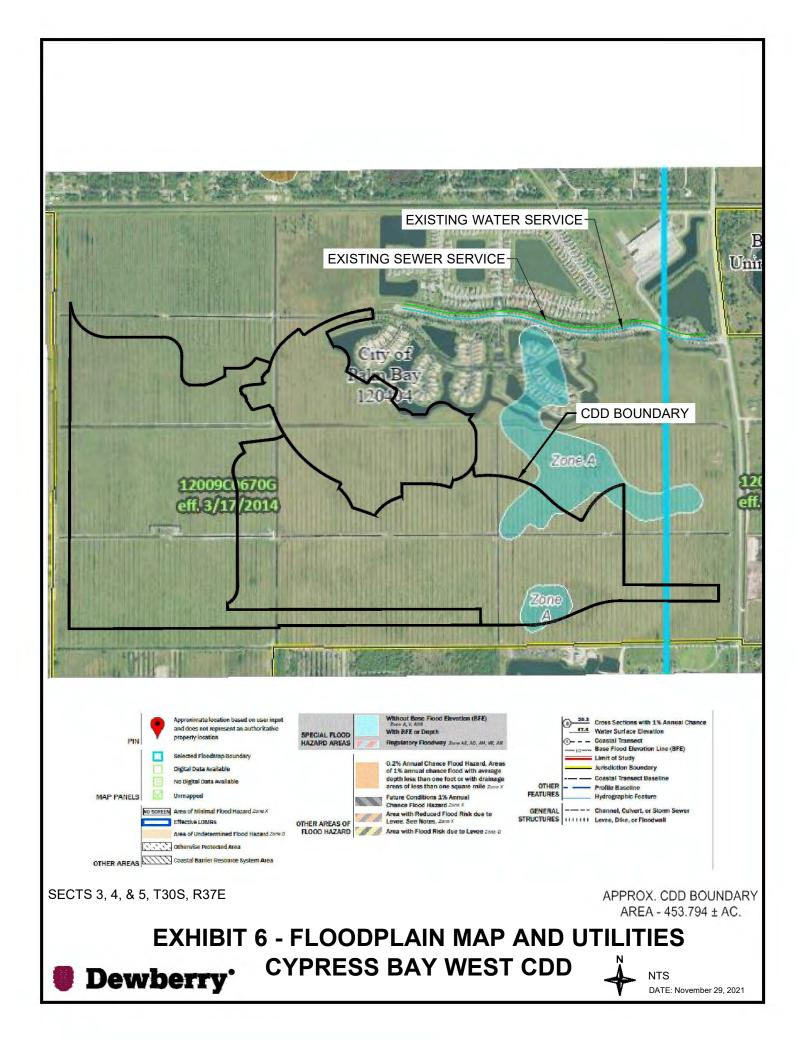






C 38

Find addre



#### Cypress Bay West CDD - Exhibit 7A -Summary of Probable Costs

Infrastructure		
		Subtotals
Offsite Improvements	\$	6,624,920.00
Stormwater Management	\$	9,641,200.00
Mass Grading and Master Stormwater Drainage		
Roadway Drainage		
Utilities (Water, Sewer, & Reuse)	\$	11,057,480.00
Water		
Reuse	]	
Gravity Sewer		
Lift Station & Forcemains	]	
Electrical	\$	3,012,920.00
Street Lighting		4
Differential Cost of Undergrounding Electric	]	
Roadway	\$	8,641,200.00
Entry Feature/Hardscaping	\$	200,000.00
Parks, Amenities, and Landscaping	\$	2,686,000.00
SUBTOTAL CONSTRUCTION	\$	41,863,720.00
General Consulting (Engr & Legal) @ 10%	\$	4,186,372.00
Contingency @ 10%	\$	4,605,009.20
TOTAL	\$	50,655,101.20

#### 3/23/2022

#### Notes:

1. Infrastructure consists of public roadway improvements, Stormwater management facilities, master sanitary sewer lift station and utilities, entry feature, landscaping and signage, and public neighborhood parks, all of which will be located on land owned by or subject to a permanent easement in favor of the District or another governmental entity.

- 2. Excludes grading of each lot in conjunction with home construction, which will be provided by home builder.
- 3. Includes Stormwater pond excavation. Does not include the cost of transportation of fill for use of private lots.
- 4. Includes sub-grade, base, asphalt paving, curbing, and civil/site engineering.
- 5. Includes subdivision infrastructure and civil/site engineering.
- 6. Stormwater does not include grading associated with building pads.
- 7. Estimates are based on 2022 cost.
- 8. Includes entry features, signage, hardscape, landscape, irrigation and fencing.

9. CDD will enter into a Lighting Agreement with Duke Energy for the street light poles and lighting service. Includes only the cost of undergrounding.

10. Estimates based on 1,343 lots.

#### Cypress Bay West CDD Exhibit 7B - Summary of Proposed District Facilities

District Infrastructure	Construction Ownership		Capital Financing*	Operation and Maintenance
Stormwater Facilities	District	District	District Bonds	District
Lift Stations/Water/Sewer	District	City of Palm Bay	District Bonds	City of Palm Bay
Onsite Road Construction	District	District	District Bonds	District
Offsite Road Construction	District	City of Palm Bay	District Bonds	City of Palm Bay
Entry Feature & Hardscape	District	District	District Bonds	District
Electric System (underground only)	District	District	District Bonds	Duke Energy
Conservation	District	District	District Bonds	District
Recreation Facilities/Amenities	District	District	District Bonds	District

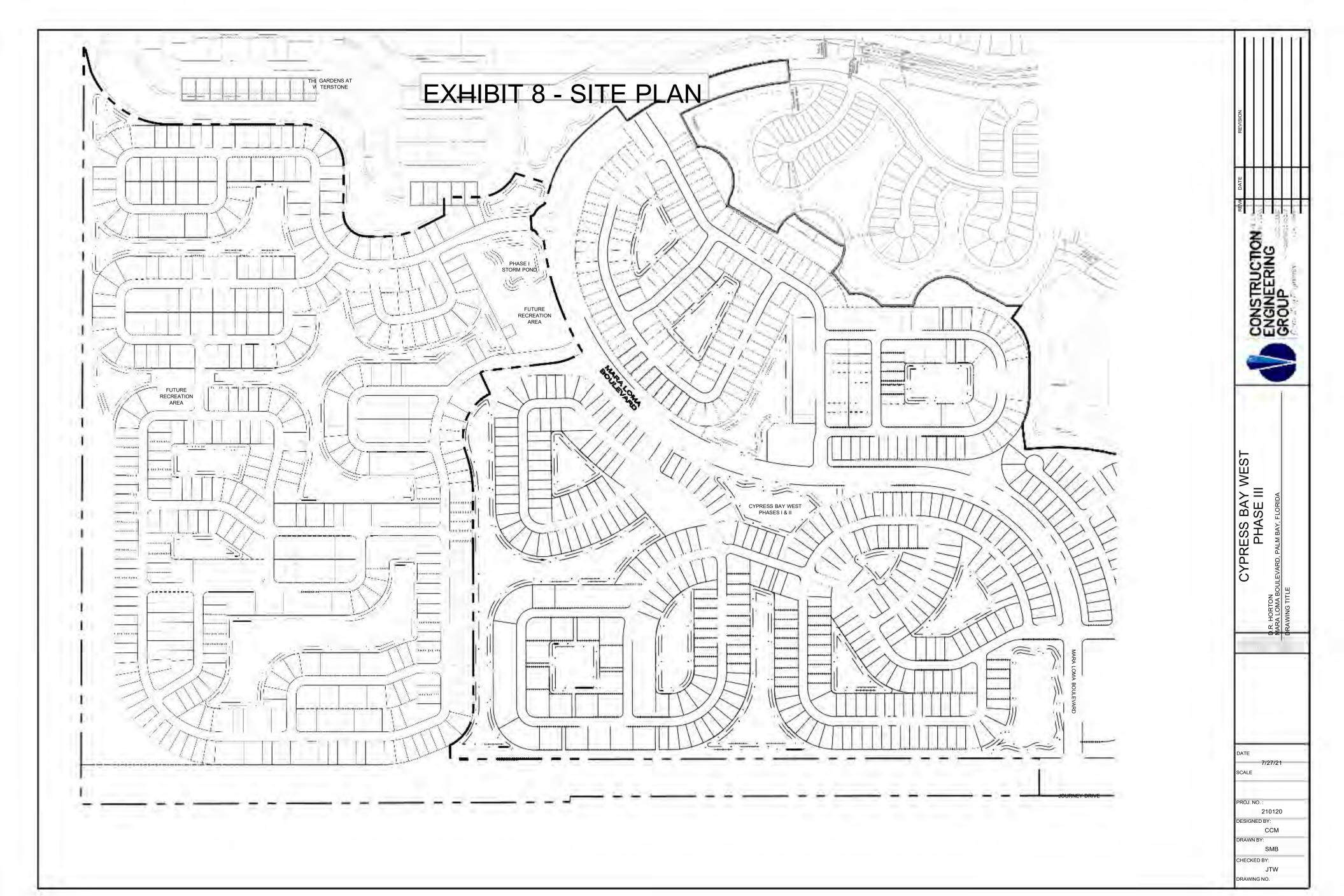
\*Costs not funded by bonds will be funded by the developer.

1. Roadway, landscape/hardscape/irrigation, and amenities improvements, if behind hard-gates, will not be part of the CIP.

2. The developer reserves the right to finance any of the improvements outlined above, and have such

improvements owned and maintained by a property owner's or homeowner's association (in which case such items would not be part of the CIP), the District or a third-party.

3. At the developer's option, a third-party, or an applicable property owner's or homeowner's association, may elect to maintain any District-owned improvements, subject to the terms of an agreement with the District.





#### **RESOLUTION 2022-34**

## A RESOLUTION OF THE BOARD OF SUPERVISORS OF THE CYPRESS BAY WEST COMMUNITY DEVELOPMENT DISTRICT DESIGNATING DATES, TIMES AND LOCATIONS FOR REGULAR MEETINGS OF THE BOARD OF SUPERVISORS OF THE DISTRICT FOR FISCAL YEAR 2022/2023 AND PROVIDING FOR AN EFFECTIVE DATE

**WHEREAS**, the Cypress Bay West Community Development District ("**District**") is a local unit of special-purpose government created and existing pursuant to Chapter 190, *Florida Statutes*; and

**WHEREAS**, the District is required by Section 189.015, *Florida Statutes*, to file quarterly, semi-annually, or annually a schedule (including date, time, and location) of its regular meetings with local governing authorities; and

WHEREAS, further, in accordance with the above-referenced statute, the District shall also publish quarterly, semi-annually, or annually the District's regular meeting schedule in a newspaper of general paid circulation in the county in which the District is located.

WHEREAS, the Board desires to adopt the Fiscal Year 2022/2023 meeting schedule attached as Exhibit A.

# NOW THEREFORE BE IT RESOLVED BY THE BOARD OF SUPERVISORS OF THE CYPRESS BAY WEST COMMUNITY DEVELOPMENT DISTRICT:

1. **ADOPTING FISCAL YEAR 2022/2023 ANNUAL MEETING SCHEDULE.** The Fiscal Year 2022/2023 annual meeting schedule attached hereto and incorporated by reference herein as **Exhibit A** is hereby approved and shall be published in accordance with the requirements of Florida law and also provided to applicable governing authorities.

3. **EFFECTIVE DATE.** This Resolution shall become effective immediately upon its adoption.

**PASSED AND ADOPTED** this 15th day of June, 2022.

ATTEST:

### CYPRESS BAY WEST COMMUNITY DEVELOPMENT DISTRICT

Secretary/Assistant Secretary

Chair/Vice Chair, Board of Supervisors

### EXHIBIT "A"

#### CYPRESS BAY WEST COMMUNITY DEVELOPMENT DISTRICT

## BOARD OF SUPERVISORS FISCAL YEAR 2022/2023 MEETING SCHEDULE

	LOCATION TBD	
DATE	POTENTIAL DISCUSSION/FOCUS	TIME
October, 2022	Regular Meeting	:AM/PM
November, 2022	Regular Meeting	:AM/PM
December, 2022	Regular Meeting	:AM/PM
January, 2023	Regular Meeting	:AM/PM
February, 2023	Regular Meeting	: AM/PM
March, 2023	Regular Meeting	:AM/PM
April, 2023	Regular Meeting	: AM/PM
May, 2023	Regular Meeting	: AM/PM
June, 2023	Regular Meeting	: AM/PM
July, 2023	Regular Meeting	: AM/PM
August, 2023	Regular Meeting	: AM/PM
September, 2023	Regular Meeting	:AM/PM



#### **RESOLUTION 2022-07**

## A RESOLUTION BY THE BOARD OF SUPERVISORS OF THE CYPRESS BAY WEST COMMUNITY DEVELOPMENT DISTRICT DESIGNATING THE PRIMARY ADMINISTRATIVE OFFICE AND PRINCIPAL HEADQUARTERS OF THE DISTRICT AND PROVIDING AN EFFECTIVE DATE

**WHEREAS**, the Cypress Bay West Community Development District ("**District**") is a local unit of special-purpose government created and existing pursuant to Chapter 190, *Florida Statutes*; and

WHEREAS, the District desires to designate its primary administrative office as the location where the District's public records are routinely created, sent, received, maintained, and requested, for the purposes of prominently posting the contact information of the District's Record's Custodian in order to provide citizens with the ability to access the District's records and ensure that the public is informed of the activities of the District in accordance with Chapter 119, *Florida Statutes*; and

**WHEREAS**, the District additionally desires to specify the location of the District's principal headquarters for the purpose of establishing proper venue under the common law home venue privilege applicable to the District.

# NOW, THEREFORE, BE IT RESOLVED BY THE BOARD OF SUPERVISORS OF THE CYPRESS BAY WEST COMMUNITY DEVELOPMENT DISTRICT:

**1. PRIMARY ADMINISTRATIVE OFFICE.** The District's primary administrative office for purposes of Chapter 119, *Florida Statutes*, shall be located at 2300 Glades Road, Suite 410W, Boca Raton, Florida 33431.

2. PRINCIPAL HEADQUARTERS. The District's principal headquarters for purposes of establishing proper venue shall be located at the offices of

and within Brevard County, Florida.

**3. EFFECTIVE DATE.** This Resolution shall take effect immediately upon adoption.

**PASSED AND ADOPTED** this 15th day of June, 2022.

ATTEST:

# CYPRESS BAY WEST COMMUNITY DEVELOPMENT DISTRICT

Secretary/Assistant Secretary

Chair/Vice Chair, Board of Supervisors



#### **RESOLUTION 2022-14**

## A RESOLUTION OF THE BOARD OF SUPERVISORS OF THE CYPRESS BAY WEST COMMUNITY DEVELOPMENT DISTRICT DESIGNATING DATES, TIMES AND LOCATIONS FOR REGULAR MEETINGS OF THE BOARD OF SUPERVISORS OF THE DISTRICT FOR FISCAL YEAR 2021/2022 AND PROVIDING FOR AN EFFECTIVE DATE

**WHEREAS**, the Cypress Bay West Community Development District ("**District**") is a local unit of special-purpose government created and existing pursuant to Chapter 190, *Florida Statutes*; and

**WHEREAS**, the District is required by Section 189.015, *Florida Statutes*, to file quarterly, semi-annually, or annually a schedule (including date, time, and location) of its regular meetings with local governing authorities; and

WHEREAS, further, in accordance with the above-referenced statute, the District shall also publish quarterly, semi-annually, or annually the District's regular meeting schedule in a newspaper of general paid circulation in the county in which the District is located.

WHEREAS, the Board desires to adopt the Fiscal Year 2021/2022 meeting schedule attached as Exhibit A.

# NOW THEREFORE BE IT RESOLVED BY THE BOARD OF SUPERVISORS OF THE CYPRESS BAY WEST COMMUNITY DEVELOPMENT DISTRICT:

1. **ADOPTING FISCAL YEAR 2021/2022 ANNUAL MEETING SCHEDULE.** The Fiscal Year 2021/2022 annual meeting schedule attached hereto and incorporated by reference herein as **Exhibit A** is hereby approved and shall be published in accordance with the requirements of Florida law and also provided to applicable governing authorities.

3. **EFFECTIVE DATE.** This Resolution shall become effective immediately upon its adoption.

**PASSED AND ADOPTED** this 15th day of June, 2022.

ATTEST:

### CYPRESS BAY WEST COMMUNITY DEVELOPMENT DISTRICT

Secretary/Assistant Secretary

Chair/Vice Chair, Board of Supervisors

### EXHIBIT "A"

CYPRESS B	BAY WEST COMMUNITY DEVELOPMENT DIST	RICT
BOARD OF SUPE	RVISORS FISCAL YEAR 2021/2022 MEETING	SCHEDULE
	LOCATION	
	TBD	
DATE	POTENTIAL DISCUSSION/FOCUS	TIME
July, 2022	Regular Meeting	: AM/PM
August, 2022	Regular Meeting	: AM/PM
September, 2022	Regular Meeting	: AM/PM



CYPRESS BAY WEST COMMUNITY DEVELOPMENT DISTRICT FINANCIAL STATEMENTS UNAUDITED APRIL 30, 2022

## CYPRESS BAY WEST COMMUNITY DEVELOPMENT DISTRICT BALANCE SHEET GOVERNMENTAL FUNDS APRIL 30, 2022

	-	eneral Fund
ASSETS		
Due from Landowner	\$	8,327
Total assets	\$	8,327
LIABILITIES AND FUND BALANCES Liabilities: Accounts payable	\$	2,327
Landowner advance	Ψ	6,000
Total liabilities		8,327
DEFERRED INFLOWS OF RESOURCES Deferred receipts Total deferred inflows of resources		2,327 2,327
Fund balances: Unassigned Total fund balances		(2,327) (2,327)
Total liabilities, deferred inflows of resources and fund balances	\$	8,327

## CYPRESS BAY WEST COMMUNITY DEVELOPMENT DISTRICT GENERAL FUND STATEMENT OF REVENUES, EXPENDITURES, AND CHANGES IN FUND BALANCES FOR THE PERIOD ENDED APRIL 30, 2022

	Current Month	Year To Date	Budget	% of Budget
REVENUES			•	
Landowner contribution	<u>\$ -</u>	<u>\$</u> -	\$ 58,932	0%
Total revenues			58,932	0%
EXPENDITURES				
Professional & administrative				
Management/accounting/recording	2,000	2,000	16,000	13%
Legal	269	269	25,000	1%
Engineering	-	-	2,000	0%
Dissemination agent*	-	-	167	0%
Telephone	16	16	200	8%
Postage	-	-	500	0%
Printing & binding	42	42	500	8%
Legal advertising	-	-	6,500	0%
Annual special district fee	-	-	175	0%
Insurance	-	-	5,500	0%
Contingencies/bank charges	-	-	500	0%
Website hosting & maintenance	-	-	1,680	0%
Website ADA compliance	-	-	210	0%
Total professional & administrative	2,327	2,327	58,932	4%
Excess/(deficiency) of revenues over/(under) expenditures	(2,327)	(2,327)		
over/(under) expenditures	(2,327)	(2,327)	-	
Fund balances - beginning Fund balances - ending *These items will be realized when bonds are issued	\$ (2,327)	\$ (2,327)	- \$ -	



#### DRAFT

1 2 3 4	MINUTES OF I CYPRESS BA COMMUNITY DEVELO	YWEST
4 5	An Organizational Meeting of the Cypress	Bay West Community Development District
6	was held on April 6, 2022 at 11:00 a.m., at Kays	Bar-B-Que & Steaks, 1552 West King Street,
7	Cocoa, Florida 32926.	
8 9	Present at the meeting were:	
10	William (Bill) Fife	Vice Chair
11	Roger Van Auker	Assistant Secretary
12	John Wiggins	Assistant Secretary
13 14 15	Also present were:	
16	Cindy Cerbone	District Manager
17	Jamie Sanchez	Wrathell, Hunt and Associates, LLC (WHA)
18	Andrew Kantarzhi	WHA
19	Jere Earlywine (via telephone)	District Counsel
20	Molly Banfield (via telephone)	District Engineer
21 22 23	Lisa Kelly (via telephone)	Dewberry Engineers, Inc. (Dewberry)
25 24 25	FIRST ORDER OF BUSINESS	Call to Order/Roll Call
26	Ms. Cerbone called the meeting to order a	t 11:06 a.m. Mr. William Fife, Mr. Roger Van
27	Auker and Mr. John Wiggins, who were named in	n the Petition to Establish the District as the
28	Initial Board of Supervisors, were present, in perso	on. Mr. Chris Tyree and Ms. Robyn Bronson,
29	also named in the Petition to Establish the District,	were not present.
30		
31 32	SECOND ORDER OF BUSINESS	Public Comments
33	No members of the public spoke.	
34		
35	GENERAL DISTRICT ITEMS	
36 37 38 39	THIRD ORDER OF BUSINESS	Administration of Oath of Office to Initial Board of Supervisors (the following will also be provided in a separate package)

40		Ms. (	Cerbone, a Notary of the S	state of Florida and duly authorized, administered the	
41	Oath	of Offic	ce to Mr. Fife, Mr. Wiggins	and Mr. Van Auker. She noted all are experienced CDD	
42	Board Members and provided the following items:				
43	Α.	Guide to Sunshine Amendment and Code of Ethics for Public Officers and Employees			
44	В.	Mem	bership, Obligations and Re	esponsibilities	
45	C.	Chap	ter 190, Florida Statutes		
46	D.	Finar	ncial Disclosure Forms		
47		١.	Form 1: Statement of Fin	ancial Interests	
48		н.	Form 1X: Amendment to	Form 1, Statement of Financial Interests	
49		III.	Form 1F: Final Statement	t of Financial Interests	
50	Ε.	Form	8B: Memorandum of Votir	ng Conflict	
51		The S	Supervisors were advised of	f the need to submit a 2021 Form 1. Each Supervisor's	
52	Form	1 statu	s would be verified and forr	ms would be emailed if necessary.	
53					
54 55 56 57	FOUR	TH OR	DER OF BUSINESS	Consideration of Resolution 2022-01, Designating Certain Officers of the District, and Providing for an Effective Date	
58		Ms. (	Cerbone presented Resoluti	ion 2022-01. Mr. Fife nominated the following slate of	
59	office	rs:			
60			Chair	Chris Tyree	
61			Vice Chair	William (Bill) Fife	
62			Secretary	Craig Wrathell	
63			Assistant Secretary	John Wiggins	
64			Assistant Secretary	Roger Van Auker	
65			Assistant Secretary	Jamie Sanchez	
66			Assistant Secretary	Cindy Cerbone	
67			Treasurer	Craig Wrathell	
68			Assistant Treasurer	Jeff Pinder	
69		No of	ther nominations were mad	е.	
70					

71 72 73		-	seconded by Mr. Wiggins, with all in favor, g Certain Officers of the District, as nominated, ate, was adopted.
74 75			
75 76	FIETH	ORDER OF BUSINESS	Consideration of Resolution 2022-02,
77		ORDER OF DOSINESS	Designating a Date, Time, and Location for
78			Landowners' Meeting of the District, and
79			Providing for an Effective Date
80			
81		Ms. Cerbone presented Resolution	on 2022-02.
82			
83 84 85 86 87		Resolution 2022-02, Designating 12:00 p.m., at Kays Bar-B-Que &	seconded by Mr. Wiggins, with all in favor, g a Date, Time, and Location of May 18, 2022 at & Steaks, 1552 West King Street, Cocoa, Florida ng of the District, and Providing for an Effective
88 89 90	ORGA	NIZATIONAL MATTERS	
-			
91 92 02	SIXTH	ORDER OF BUSINESS	Consideration of the Following Organizational Matters:
	SIXTH A.		
92 93			Organizational Matters: and Fixing the Compensation of the District Manager
92 93 94		Resolution 2022-03, Appointing and Methodology Consultant; P	Organizational Matters: and Fixing the Compensation of the District Manager
92 93 94 95		Resolution 2022-03, Appointing and Methodology Consultant; P	Organizational Matters: and Fixing the Compensation of the District Manager roviding an Effective Date
92 93 94 95 96		Resolution 2022-03, Appointing and Methodology Consultant; P • Agreement for District N LLC	Organizational Matters: and Fixing the Compensation of the District Manager roviding an Effective Date
92 93 94 95 96 97	Α.	Resolution 2022-03, Appointing and Methodology Consultant; P • Agreement for District N LLC Ms. Cerbone presented Resolut	Organizational Matters: and Fixing the Compensation of the District Manager roviding an Effective Date Management Services: Wrathell, Hunt and Associates,
92 93 94 95 96 97 98	<b>A.</b> Sched	Resolution 2022-03, Appointing and Methodology Consultant; P • Agreement for District N LLC Ms. Cerbone presented Resolut	Organizational Matters: and Fixing the Compensation of the District Manager roviding an Effective Date Management Services: Wrathell, Hunt and Associates, ion 2022-03 and the Management Agreement and Fee ited Management Fee of \$2,000 per month until bonds
92 93 94 95 96 97 98 99	<b>A.</b> Sched	Resolution 2022-03, Appointing and Methodology Consultant; P • Agreement for District N LLC Ms. Cerbone presented Resolut ule. WHA would charge a discour	Organizational Matters: and Fixing the Compensation of the District Manager roviding an Effective Date Management Services: Wrathell, Hunt and Associates, ion 2022-03 and the Management Agreement and Fee ited Management Fee of \$2,000 per month until bonds
92 93 94 95 96 97 98 99 100	<b>A.</b> Sched	Resolution 2022-03, Appointing and Methodology Consultant; P • Agreement for District N LLC Ms. Cerbone presented Resolut ule. WHA would charge a discour sued. Other reduced fees were inc On MOTION by Mr. Fife and s Resolution 2022-03, Appointing	Organizational Matters: and Fixing the Compensation of the District Manager roviding an Effective Date Management Services: Wrathell, Hunt and Associates, ion 2022-03 and the Management Agreement and Fee ted Management Fee of \$2,000 per month until bonds uded on the Fee Schedule. econded by Mr. Van Auker, with all in favor, and Fixing the Compensation of Wrathell, Hunt strict Manager and Methodology Consultant;

108	В.	Resolution 2022-04, Appointing District Counsel for the District, and Authorizing
109		Compensation; and Providing for an Effective Date
110		• Fee Agreement: KE Law Group, PLLC
111		Ms. Cerbone presented Resolution 2022-04. Mr. Earlywine presented the KE Law Group,
112	PLLC F	ee Agreement.
113		
114 115 116 117 118		On MOTION by Mr. Fife and seconded by Mr. Van Auker, with all in favor, Resolution 2022-04, Appointing KE Law Group, PLLC as District Counsel for the District, and Authorizing Compensation; and Providing for an Effective Date, was adopted.
119		
120	C.	Resolution 2022-05, Designating a Registered Agent and Registered Office of the
121		District, and Providing for an Effective Date
122		Ms. Cerbone presented Resolution 2022-05.
123		
124 125 126 127		On MOTION by Mr. Wiggins and seconded by Mr. Fife, with all in favor, Resolution 2022-05, Designating Craig Wrathell as the Registered Agent and 2300 Glades Road, Suite 410W, Boca Raton, Florida 33431 as the Registered Office of the District, and Providing for an Effective Date, was adopted.
128 129		
130	D.	Resolution 2022-06, Appointing an Interim District Engineer for the Cypress Bay West
131		Community Development District, Authorizing Its Compensation and Providing an
132		Effective Date
133		Interim Engineering Services Agreement: Dewberry Engineers, Inc.
134		Ms. Cerbone presented Resolution 2022-06 and the Interim Engineering Services
135	Agree	ment and accompanying Exhibits.
136		
137 138 139 140		On MOTION by Mr. Fife and seconded by Mr. Wiggins, with all in favor, Resolution 2022-06, Appointing Dewberry Engineers, Inc., as Interim District Engineer for the Cypress Bay West Community Development District, Authorizing Its Compensation and Providing an Effective Date, was adopted.
141 142 143	Ε.	Authorization of Request for Qualifications (RFQ) for Engineering Services

- 144 Ms. Cerbone presented the RFQ for Engineering Services and Competitive Selection 145 Criteria.
- 146

147 148 149		On MOTION by Mr. Fife and seconded by Mr. Van Auker, with all in favor, the Request for Qualifications (RFQ) for Engineering Services and Competitive Selection Criteria, and authorizing Staff to advertise, was approved.
150 151	_	
152	F.	Board Member Compensation: 190.006 (8), F.S.
153		The Board Members declined compensation.
154	G.	Resolution 2022-07, Designating the Primary Administrative Office and Principal
155		Headquarters of the District; Designating the Location of the Local District Records
156		Office; and Providing an Effective Date
157		This item was deferred. Mr. Fife would contact DR Horton.
158	н.	Resolution 2022-08, Setting Forth the Policy of the District Board of Supervisors with
159		Regard to the Support and Legal Defense of the Board of Supervisors and District
160		Officers, and Providing for an Effective Date
161		Authorization to Obtain General Liability and Public Officers' Insurance
162		Ms. Cerbone presented Resolution 2022-08.
163		
164 165 166 167 168 169		On MOTION by Mr. Fife and seconded by Mr. Wiggins, with all in favor, Resolution 2022-08, Setting Forth the Policy of the District Board of Supervisors with Regard to the Support and Legal Defense of the Board of Supervisors and District Officers, and Providing for an Effective Date, was adopted, and authorizing Staff to Obtain General Liability and Public Officers' Insurance, was approved.
170		
171 172	I.	Resolution 2022-09, Providing for the Public's Opportunity to Be Heard; Designating
173		Public Comment Periods; Designating a Procedure to Identify Individuals Seeking to Be
174		Heard; Addressing Public Decorum; Addressing Exceptions; and Providing for
175		Severability and an Effective Date
176		Ms. Cerbone presented Resolution 2022-09. This Resolution sets forth the CDD's policy
	_	

177 for public comments at meetings and outlines the procedures for public comments.

178 179 180 181 182 183		On MOTION by Mr. Wiggins and seconded by Mr. Fife, with all in favor, Resolution 2022-09, Providing for the Public's Opportunity to Be Heard; Designating Public Comment Periods; Designating a Procedure to Identify Individuals Seeking to Be Heard; Addressing Public Decorum; Addressing Exceptions; and Providing for Severability and an Effective Date, was adopted.
184 185	J.	Resolution 2022-10, Providing for the Appointment of a Records Management Liaison
186	J.	Officer; Providing the Duties of the Records Management Liaison Officer; Adopting a
187		Records Retention Policy; and Providing for Severability and Effective Date
188		Ms. Cerbone presented Resolution 2022-10.
189		
190 191 192 193 194 195		On MOTION by Mr. Van Auker and seconded by Mr. Wiggins, with all in favor, 2022-10, Providing for the Appointment of a Records Management Liaison Officer; Providing the Duties of the Records Management Liaison Officer; Adopting a Records Retention Policy; and Providing for Severability and Effective Date, was adopted.
195 196		
197	К.	Resolution 2022-11, Granting the Chair and Vice Chair the Authority to Execute Real
198		and Personal Property Conveyance and Dedication Documents, Plats and Other
199		Documents Related to the Development of the District's Improvements; Approving
200		the Scope and Terms of Such Authorization; Providing a Severability Clause; and
201		Providing an Effective Date
202		Ms. Cerbone presented Resolution 2022-11. This Resolution grants the Chair and Vice
203	Chair	authority to work with the District Engineer, District Counsel and District Staff and to
204	execu	te certain documents in between meetings, to avoid delays in construction.
205		
206 207 208 209 210 211 212 213		On MOTION by Mr. Van Auker and seconded by Mr. Wiggins, with all in favor, Resolution 2022-11, Granting the Chair and Vice Chair the Authority to Execute Real and Personal Property Conveyance and Dedication Documents, Plats and Other Documents Related to the Development of the District's Improvements; Approving the Scope and Terms of Such Authorization; Providing a Severability Clause; and Providing an Effective Date, was adopted.

214	L.	Resolution 2022-12, Ratifying, Confirming and Approving the Recording of the Notice
215		of Establishment of the District, and Providing for an Effective Date
216		Ms. Cerbone presented Resolution 2022-12.
217		
218 219 220 221 222		On MOTION by Mr. Van Auker and seconded by Mr. Fife, with all in favor, Resolution 2022-12, Ratifying, Confirming and Approving the Recording of the Notice of Establishment of the District, and Providing for an Effective Date, was adopted.
223 224	M.	Authorization of Request for Proposals (RFP) for Annual Audit Services
225		Ms. Cerbone presented the RFP For Annual Audit Services.
226		Designation of Board of Supervisors as Audit Committee
227		
228 229 230 231		On MOTION by Mr. Fife and seconded by Mr. Wiggins, with all in favor, the Request for Proposals for Annual Auditing Services, authorizing the District Manager to advertise and designating the Board of Supervisors as the Audit Committee, was approved.
232		
233 234	N.	Strange Zone, Inc., Quotation #M22-1015 for District Website Design, Maintenance
235		and Domain Web-Site Design Agreement
236		Ms. Cerbone presented the Strange Zone, Inc. (SZI) proposal.
237		
238 239 240 241		On MOTION by Mr. Fife and seconded by Mr. Van Auker, with all in favor, the Strange Zone, Inc., Quotation #M22-1015 for District Website Design, Maintenance and Domain Web-Site Design Agreement, in the amount of \$1,679.99, was approved.
242 243		
244	0.	ADA Site Compliance Proposal for Website Compliance Shield, Accessibility Policy and
245		One (1) Annual Technological Audit
246		Ms. Cerbone stated that Management engaged ADA Site Compliance (ADASC) to assist
247	in bri	nging the CDD's website into compliance with the Americans with Disabilities Act (ADA)
248	requir	rements and affix a compliance seal on the homepage.

249

250 251 252 253		On MOTION by Mr. Van Auker and seconded by Mr. Wiggins, with all in favor, the ADA Site Compliance Proposal for Website Compliance Shield, Accessibility Policy and One (1) Annual Technological Audit, in the amount of \$210 per year, was approved.
254 255 256	Ρ.	Resolution 2022-13, to Designate Date, Time and Place of Public Hearing and
257		Authorization to Publish Notice of Such Hearing for the Purpose of Adopting Rules of
258		Procedure; and Providing an Effective Date
259		I. Rules of Procedure
260		II. Notices [Rule Development and Rulemaking]
261		These items were included for informational purposes.
262		Ms. Cerbone presented Resolution 2022-13.
263		
264 265 266 267 268 269		On MOTION by Mr. Fife and seconded by Mr. Van Auker, with all in favor, Resolution 2022-13, to Designate Date, Time and Place of June 15, 2022 at 11:00 a.m., at Kays Bar-B-Que & Steaks, 1552 West King Street, Cocoa, Florida 32926, for the Public Hearing and Authorization to Publish Notice of Such Hearing for the Purpose of Adopting Rules of Procedure; and Providing an Effective Date, was adopted.
270 271		
272	Q.	Resolution 2022-14, Designating Dates, Times and Locations for Regular Meetings of
273		the Board of Supervisors of the District for Fiscal Year 2021/2022 and Providing for an
274		Effective Date
275		This item was deferred.
276	R.	Resolution 2022-15, Approving the Florida Statewide Mutual Aid Agreement;
277		Providing for Severability; and Providing for an Effective Date
278		Ms. Cerbone presented Resolution 2022-15. The Resolution provides that, in case of a
279	natura	al disaster, the CDD can request assistance from other governmental entities.
280		
281 282 283 284		On MOTION by Mr. Van Auker and seconded by Mr. Wiggins, with all in favor, Resolution 2022-15, Approving the Florida Statewide Mutual Aid Agreement; Providing for Severability; and Providing for an Effective Date, was adopted.
285		

DRAFT

286	S.	Stormwater Management Needs Analysis Reporting Requirements	
287	Mr. Earlywine discussed new legislation that requires CDDs to prepare a 20-year		
288	Stormwater Management Needs Analysis Report to document the CDD's anticipated future		
289	stormwater system needs. The initial Report must be submitted by June 30, 2022, then every		
290	five	years thereafter. A letter would be submitted stating that the CDD recognizes the	
291		rement but does not own or operate a stormwater system at this time and that, upon	
	•		
292	recei	pt or construction of such facilities, the Report will be prepared and submitted.	
293			
294 295 296 297		On MOTION by Mr. Wiggins and seconded by Mr. Van Auker, with all in favor, Resolution 2022-15, Approving the Florida Statewide Mutual Aid Agreement; Providing for Severability; and Providing for an Effective Date, was adopted.	
298 299	BAN	KING MATTERS	
300		NTH ORDER OF BUSINESS Consideration of the Following Banking	
301	JLVL	Matters:	
302			
303	Α.	Resolution 2022-16, Designating a Public Depository for Funds of the District and	
304		Providing an Effective Date	
305		Ms. Cerbone presented Resolution 2022-16.	
306			
307		On MOTION by Mr. Van Auker and seconded by Mr. Wiggins, with all in favor,	
308		Resolution 2022-16, Designating Truist Bank as Public Depository for Funds of	
309	the District and Providing an Effective Date, was adopted.		
310 311			
312	В.	Resolution 2022-17, Directing the District Manager to Appoint Signors on the Local	
313	Bank Account; and Providing an Effective Date		
314		Ms. Cerbone presented Resolution 2022-17.	
315			
316		On MOTION by Mr. Van Auker and seconded by Mr. Wiggins, all in favor,	
317		Resolution 2022-17, Directing the District Manager to Appoint Signors on the	
318		Local Bank Account; and Providing an Effective Date, was adopted.	
319			
320			
321	BUDGETARY MATTERS		

DRAFT

322 323 324	EIGHT		onsideration of the Following Budgetary Aatters:
325	Α.	Resolution 2022-18, Approving a Proposed	Budget for Fiscal Year 2021/2022 and
326		Setting a Public Hearing Thereon Pursuar	nt to Florida Law and Providing for an
327		Effective Date	
328		Ms. Cerbone presented Resolution 2022-18	. She reviewed the proposed Fiscal Year
329	2022 l	budget, which will be a partial year, Landowne	er-funded budget, with expenses funded as
330	they a	re incurred.	
331			
332 333 334 335 336		On MOTION by Mr. Wiggins and seconded k Resolution 2022-18, Approving a Proposed and Setting a Public Hearing Thereon Pursua at 11:00 a.m., at Kays Bar-B-Que & Steak Florida 32926; and Providing for an Effective	Budget for Fiscal Year 2021/2022 Int to Florida Law for June 15, 2022 Is, 1552 West King Street, Cocoa,
337 338 339	·	Ms. Cerbone stated the proposed Fiscal Year	2023 budget will be presented in June. She
340	and M	Ir. Fife will work on the expenses to be included	d in a "Field Operations" line item.
341	В.	Fiscal Year 2021/2022 Budget Funding Agree	ment
342		Ms. Cerbone presented the Fiscal Year 2021/2	2022 Budget Funding Agreement.
343			
344 345 346		On MOTION by Mr. Van Auker and seconde the Fiscal Year 2021/2022 Budget Funding Ag	
340 347			
348	С.	Resolution 2022-19, Adopting the Alterna	tive Investment Guidelines for Investing
349		Public Funds in Excess of Amounts Needed	to Meet Current Operating Expenses, in
350		Accordance with Section 218.415(17), Florida	a Statutes
351		Ms. Cerbone presented Resolution 2022-19.	
352			
353 354 355 356 357		On MOTION by Mr. Van Auker and seconde Resolution 2022-19, Adopting the Altern Investing Public Funds in Excess of Am Operating Expenses, in Accordance with Sec was adopted.	ative Investment Guidelines for ounts Needed to Meet Current

358	D.	Resolution 2022-20, Authorizing the Disbursement of Funds for Payment of Certain	
359		Continuing Expenses Without Prior Approval of the Board of Supervisors; Authorizing	
360		the Disbursement of Funds for Payment of Certain Non-Continuing Expenses Without	
361		Prior Approval of the Board of Supervisors; Providing for a Monetary Threshold; and	
362		Providing for an Effective Date	
363		Ms. Cerbone presented the Resolution 2022-20.	
364			
365 366 367 368 369 370 371		On MOTION by Mr. Van Auker and seconded by Mr. Wiggins, with all in favor, Resolution 2022-20, Authorizing the Disbursement of Funds for Payment of Certain Continuing Expenses Without Prior Approval of the Board of Supervisors; Authorizing the Disbursement of Funds for Payment of Certain Non-Continuing Expenses Without Prior Approval of the Board of Supervisors; Providing for a Monetary Threshold; and Providing for an Effective Date, was adopted.	
372 373			
374	Ε.	Resolution 2022-21, Adopting a Policy for Reimbursement of District Travel Expenses;	
375		and Providing for Severability and an Effective Date	
376		Ms. Cerbone presented Resolution 2022-21.	
377			
378 379 380 381 382		On MOTION by Mr. Van Auker and seconded by Mr. Wiggins, with all in favor, Resolution 2022-21, Adopting a Policy for Reimbursement of District Travel Expenses; and Providing for Severability and an Effective Date, was adopted.	
383	F.	Resolution 2022-22, Adopting Prompt Payment Policies and Procedures Pursuant to	
384		Chapter 218, Florida Statutes; Providing a Severability Clause; and Providing an	
385		Effective Date	
386		Ms. Cerbone presented Resolution 2022-22. Funding requests would be sent to Mr.	
387	Fife's	attention.	
388			
389 390 391 392		On MOTION by Mr. Wiggins and seconded by Mr. Fife, with all in favor, Resolution 2022-22, Adopting Prompt Payment Policies and Procedures Pursuant to Chapter 218, Florida Statutes; Providing a Severability Clause; and Providing an Effective Date, was adopted.	
393			

394	G.	Resolution 2022-23, Adopting an Internal Controls Policy Consistent with Section		
395		218.33, Florida Statutes; Providing an Effective Date		
396		Ms. Cerbone presented Resolution 2022-23.		
397				
398 399 400	On MOTION by Mr. Van Auker and seconded by Mr. Wiggins, with all in favor, 2022-23, Adopting an Internal Controls Policy Consistent with Section 218.33, Florida Statutes; Providing an Effective Date, was adopted.			
401 402				
403	н.	Consideration of E-Verify Memo with MOU		
404		Ms. Cerbone presented the E-Verify Memorandum of Understanding (MOU) and		
405	explai	ned the requirement for all employers to verify employment eligibility utilizing the E-		
406	Verify	System and the requirement for the CDD to enroll with E-Verify and enter into a MOU		
407	with E	-Verify.		
408				
409 410 411 412 413		On MOTION by Mr. Van Auker and seconded by Mr. Wiggins, all in favor, acknowledging the E-Verify requirements, authorizing enrollment and utilization of the E-Verify program and authorizing the Chair to execute, was approved.		
414	DOND			
415				
416 417 418	NINTF	TH ORDER OF BUSINESS Consideration of the Following Bond Financing Related Matters:		
419	Α.	Bond Financing Team Funding Agreement		
420		Mr. Earlywine presented the Bond Financing Team Funding Agreement.		
421				
422 423 424		On MOTION by Mr. Van Auker and seconded by Mr. Wiggins, with all in favor, the Bond Financing Team Funding Agreement, was approved.		
425	n	Encourant of Double Financian Drofossionals		
426	В.	Engagement of Bond Financing Professionals		
427		I. Underwriter/Investment Banker: <i>FMSbonds, Inc.</i>		
428	_	Mr. Earlywine presented the FMSbonds, Inc., Agreement for Underwriting Services and		
429	G-17 Disclosure.			

430		II. Bond Counsel: Nabors Giblin & Nickerson, P.A.		
431		Mr. Earlywine presented the Nabors Giblin & Nickerson, P.A. Bond Counsel Agreement.		
432		III. Trustee, Paying Agent and Registrar: U.S. Bank Trust Company, N.A.		
433		Mr. Earlywine presented the U.S. Bank Trust Company, N.A., Engagement Letter to serve		
434	as Tr	stee, Paying Agent and Registrar.		
435				
436 437 438 439 440 441		On MOTION by Mr. Van Auker and seconded by Mr. Wiggins, with all in favor, the FMSbonds, Inc., Agreement for Underwriting Services and G-17 Disclosure; the Nabors Giblin & Nickerson, P.A. Bond Counsel Agreement; and the U.S. Bank Trust Company, N.A. Engagement Letter, with Fee Schedule, to serve as Trustee, Paying Agent and Registrar, were approved.		
442	_			
443	C.	Resolution 2022-24, Designating a Date, Time, and Location of a Public Hearing		
444		Regarding the District's Intent to Use the Uniform Method for the Levy, Collection,		
445		and Enforcement of Non-Ad Valorem Special Assessments as Authorized by Section		
446		197.3632, Florida Statutes; Authorizing the Publication of the Notice of Such Hearing;		
447		and Providing an Effective Date		
448		Mr. Earlywine presented Resolution 2022-24. This Resolution enables placement of the		
449	asses	assessments on the tax bill utilizing the Property Appraiser and Tax Collector.		
450				
451 452 453 454 455 456 457 458 459 460		On MOTION by Mr. Wiggins and seconded by Mr. Fife, with all in favor, Resolution 2022-24, Designating a Date, Time, and Location of June 15, 2022 at 11:00 a.m., at Kays Bar-B-Que & Steaks, 1552 West King Street, Cocoa, Florida 32926, for a Public Hearing Regarding the District's Intent to Use the Uniform Method for the Levy, Collection, and Enforcement of Non-Ad Valorem Special Assessments as Authorized by Section 197.3632, Florida Statutes; Authorizing the Publication of the Notice of Such Hearing; and Providing an Effective Date, was adopted.		
461	D.	Presentation of Engineer's Report		
462		Ms. Banfield presented the Engineer's Report dated March 22, 2022 and noted the		
463	following:			

464 ➤ The CDD contains approximately 453.79 acres and is expected to consist of 1,343
 465 residential lots of different sizes for single family dwellings.

466 ➤ The Capital Improvement Plan (CIP) includes recreation and amenity areas, parks and
467 associated infrastructure for the development.

468 Ms. Banfield stated the following:

469 "We have no reason to believe that the CIP improvements cannot be constructed at the 470 cost described in this Report. We expect the improvements to be constructed or acquired by 471 the District with bond proceeds as indicated within the Report and we believe that the District 472 will be well-served by the improvements discussed in the above Report."

473 Ms. Cerbone asked for confirmation that there is no desire for restricted access in the 474 community, given that bond proceeds will only be used for public roads. The consensus was 475 that a section in the townhomes might be gated and it is understood that bond funds cannot be 476 used for those roads. Mr. Earlywine believed the Engineer's Report includes a footnote to that 477 effect; this would be discussed further and considered as financing is determined.

478 Ms. Cerbone asked if amenities are intended to be public or private because, if bond 479 funds are used, the amenities must be open to the public but a non-resident user fee could be 480 implemented. A Board Member stated the amenities will be private and fall under the HOA.

481 Mr. Earlywine stated the Engineer's Report notates both matters accordingly.

482 Ms. Cerbone stated minor updates were made to the Engineer's Report, such as 483 replacing the name of the city with "City" and the name of the county with "County".

484 Mr. Earlywine stated approval in substantial form is needed for the purposes of the 485 assessment notice and the bond validation.

486

487

488

- On MOTION by Mr. Wiggins and seconded by Mr. Fife, with all in favor, the Engineer's Report, in substantial form, was approved.
- 489 490
- 491 E. Presentation of Master Special Assessment Methodology Report

Ms. Cerbone presented the Master Special Assessment Methodology Report dated April
6, 2022. She discussed the Development Program, CIP, financing program, Assessment
Methodology, special and peculiar benefits, lienability tests, True-Up Mechanism, etc.

14

495 Ms. Cerbone noted the following: 496 All infrastructure included in the CIP will comprise an interrelated system of  $\geq$ 497 improvements, which means all improvements will serve the entire CDD and all improvements 498 will be interrelated such that they will reinforce one another. 499  $\geq$ The current projected total cost of the CIP is \$50,655,101.20, which corresponds with 500 the Engineer's Report. 501  $\geq$ The total par amount of bonds, including the cost of financing, capitalized interest and 502 debt service reserve, would be \$64,655,000. 503 On MOTION by Mr. Wiggins and seconded by Mr. Fife, with all in favor, the 504 505 Master Special Assessment Methodology Report, in substantial form, was 506 approved. 507 508 509 Resolution 2022-25, Declaring Special Assessments; Designating The Nature And F. 510 Location of The Proposed Improvements; Declaring The Total Estimated Cost of the Improvements, the Portion to be Paid By Assessments, and the Manner and Timing in 511 Which The Assessments are to be Paid; Designating the Lands Upon Which The 512 513 Assessments Shall Be Levied; Providing for an Assessment Plat and a Preliminary 514 Assessment Roll; Addressing the Setting of Public Hearings; Providing for Publication 515 of this Resolution; and Addressing Conflicts, Severability and an Effective Date 516 Mr. Earlywine presented Resolution 2022-25 and read the title. The blanks will be filled 517 in based on the Engineer's Report and the Master Special Assessment Methodology Report. 518 519 On MOTION by Mr. Wiggins and seconded by Mr. Fife, with all in favor, 520 Resolution 2022-25, Declaring Special Assessments; Designating The Nature 521 And Location of The Proposed Improvements; Declaring The Total Estimated Cost of the Improvements, the Portion to be Paid By Assessments, and the 522 523 Manner and Timing in Which The Assessments are to be Paid; Designating the 524 Lands Upon Which The Assessments Shall Be Levied; Providing for an 525 Assessment Plat and a Preliminary Assessment Roll; Addressing the Setting of 526 Public Hearings for June 15, 2022 at 11:00 a.m., at Kays Bar-B-Que & Steaks, 527 1552 West King Street, Cocoa, Florida 32926; Providing for Publication of this Resolution; and Addressing Conflicts, Severability and an Effective Date, in 528 substantial form, was adopted. 529

530	G.	Resolution 2022-26, Authorizing the Issuance of Not to Exceed \$64,655,000 Cypress		
531		Bay West Community Development District Capital Improvement Revenue Bonds, in		
532		One or More Series; Approving the Form of a Master Trust Indenture; Appointing a		
533		Trustee, Registrar and Paying Agent; Approving a Capital Improvement Program;		
534		Authorizing the Commencement of Validation Proceedings Relating to the Bonds; and		
535		Providing an Effective Date		
536		Mr. Earlywine presented Resolution 2022-26, which accomplishes the following:		
537		Authorizes issuance of not to exceed \$64,655,000 aggregate principal amount of bonds.		
538		Authorizes and approves the form of the Master Trust Indenture.		
539	$\triangleright$	Appoints U.S. Bank Trust Company, N.A., as the Trustee, Registrar and Paying Agent.		
540	$\triangleright$	Authorizes and directs District Counsel and Bond Counsel to proceed with filing for		
541	validat	ion.		
542				
543 544 545 546 547 548 549 550 551 552		On MOTION by Mr. Wiggins and seconded by Mr. Fife, with all in favor, Resolution 2022-26, Authorizing the Issuance of Not to Exceed \$64,655,000 Cypress Bay West Community Development District Capital Improvement Revenue Bonds, in One or More Series; Approving the Form of a Master Trust Indenture; Appointing a Trustee, Registrar and Paying Agent; Approving a Capital Improvement Program; Authorizing the Commencement of Validation Proceedings Relating to the Bonds; and Providing an Effective Date, was adopted.		
553	CONST	RUCTION MATTERS		
554 555	TENTH	ORDER OF BUSINESS Staff Reports		
556	Α.	District Counsel: KE Law Group, PLLC		
557		There was no report.		
558	В.	District Engineer (Interim): Dewberry Engineers, Inc.		
559		There was no report.		
560	с.	District Manager: Wrathell, Hunt and Associates, LLC		
561		There was no report.		
562				
563				

564 565	ELEVE	NTH ORDER OF BUSINESS	Board Members' Comments/Requests
566		There were no Board Members' comments	or requests.
567			
568 569	TWEL	FTH ORDER OF BUSINESS	Public Comments
570		No members of the public spoke.	
571			
572	THIRT	EENTH ORDER OF BUSINESS	Adjournment
573			
574			
575		On MOTION by Mr. Wiggins and seconder	d by Mr. Van Auker, with all in favor,
576		the meeting adjourned at 12:02 p.m.	
577			
578			
579			
580			
581		[SIGNATURES APPEAR ON T	HE FOLLOWING PAGE]

582		
583		
584		
585		
586		
587	Secretary/Assistant Secretary	Chair/Vice Chair



#### DRAFT

1 2 3	CYPRESS	OF MEETING BAY WEST ELOPMENT DISTRICT	
4 5	A Landowners' Meeting of the Cypress Bay West Community Development District was		
6	held on May 18, 2022 at 12:00 p.m., at Kays Ba	ar-B-Que & Steaks, 1552 West King Street, Cocoa,	
7	Florida 32926.		
8 9	Present at the meeting:		
10 11 12 13 14 15	Cindy Cerbone Jamie Sanchez Andrew Kantarzhi Ashley Ligas (via telephone)	District Manager/Proxy Holder Wrathell, Hunt and Associates, LLC Wrathell, Hunt and Associates, LLC District Counsel	
16 17	FIRST ORDER OF BUSINESS	Call to Order/Roll Call	
18	Ms. Cerbone called the meeting to orde	er at 12:00 p.m.	
19			
20 21	SECOND ORDER OF BUSINESS	Affidavit/Proof of Publication	
22 23	The affidavit of publication was include	d for informational purposes.	
24 25 26	THIRD ORDER OF BUSINESS	Election of Chair to Conduct Landowners' Meeting	
20 27	Ms. Cerbone served as Chair to conduct	t the Landowners' meeting.	
28	Ms. Cerbone presented a Proxy signed by Mr. John Chris Tyree, an officer of Forestar		
29	(USA) Real Estate Group, Inc. (Forestar), and stated she is the designated Proxy Holder for and		
30	authorized to cast 78 votes. She stated a member of Forestar called her and emailed a		
31	recorded Special Warranty Deed whereby the other two property owners in the CDD,		
32	Waterstone Holdings, Inc., and Waterstone Farms, LLC, conveyed their property to Forestar but		
33	that would not be taken into consideration for this Landowners' meeting. For ease, she would		
34	use the information from the Property Appra	iser's website, which stated that Forestar owns	
35	77.78 acres within the CDD boundaries.		

37 38	FOUF	TH ORDER OF	BUSINESS	Election of Supervis	ors [All Seats]
39	Α.	Nominations			
40		Ms. Cerbone	e nominated the following:		
41		Seat 1	Roger Van Auker		
42		Seat 2	John Wiggins		
43		Seat 3	Bill Fife		
44		Seat 4	Chris Tyree		
45		Seat 5	Robyn Bronson		
46		No other no	minations were made.		
47	В.	Casting of B	allots		
48		• Dete	rmine Number of Voting U	nits Represented	
49		A total of 78	voting units were represer	nted.	
50		• Dete	rmine Number of Voting U	Inits Assigned by Proxy	
51		All 78 votir	ng units represented we	re assigned by proxy to	o Ms. Cerbone by the
52	Lando	owner, Foresta	ır.		
53		Ms. Cerbone	e cast the following votes:		
54		Seat 1	Roger Van Auker	78 votes	
55		Seat 2	John Wiggins	77 votes	
56		Seat 3	Bill Fife	78 votes	
57		Seat 4	Chris Tyree	77 votes	
58		Seat 5	Robyn Bronson	77 votes	
59	C.	Ballot Tabul	ation and Results		
60		The ballot ta	bulation, results and term	lengths were as follows:	
61		Seat 1	Roger Van Auker	78 votes	4-Year Term
62		Seat 2	John Wiggins	77 votes	2-Year Term
63		Seat 3	Bill Fife	78 votes	4-Year Term
64		Seat 4	Chris Tyree	77 votes	2-Year Term
65		Seat 5	Robyn Bronson	77 votes	2-Year Term
66					

66

67 68	FIFTH ORDER OF BUSINESS	Landowners' Questions/Comments
69	There were no Landowners' q	uestions or comments.
70		
71 72	SIXTH ORDER OF BUSINESS	Adjournment
73	There being nothing further to	o discuss, the meeting adjourned at 12:03 p.m.
74		
75		
76	[SIGNATURES	APPEAR ON THE FOLLOWING PAGE]

77		
78		
79		
80		
81		
82	Secretary/Assistant Secretary	Chair/Vice Chair